

Environmental Assessment of Ogoniland Site Specific Fact Sheets

KWAWA



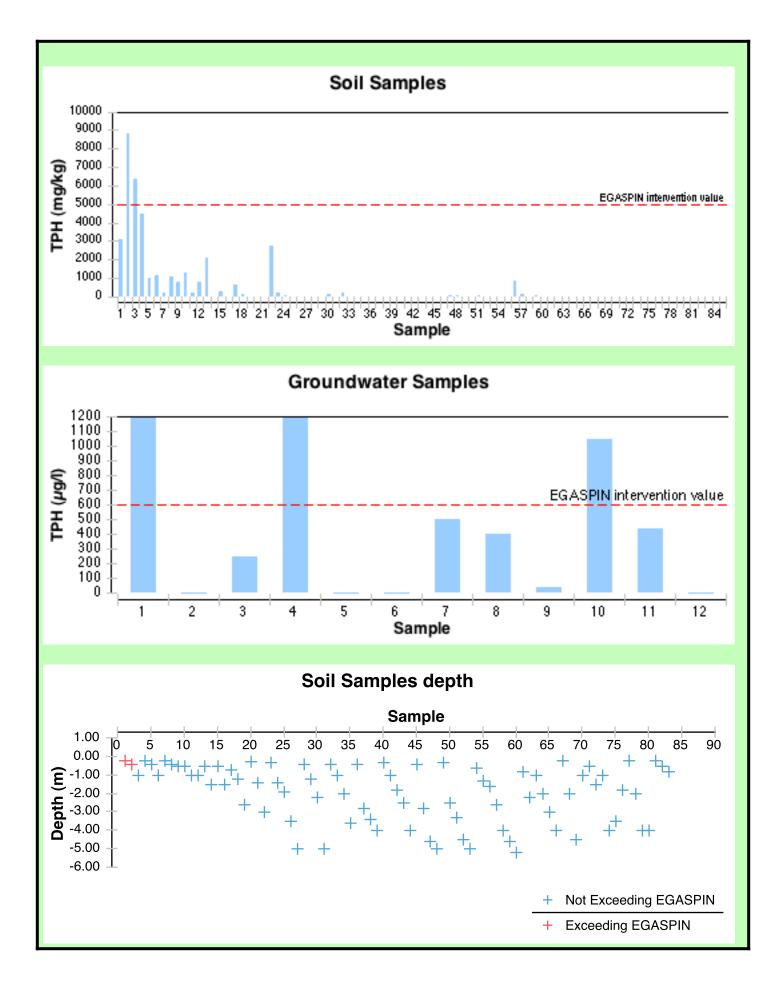
This fact sheet is part of a series prepared as part of the Environmental Assessment of Ogoniland by the United Nations Environment Programme (UNEP). It provides the observations and results from one of the individual sites studied in detail, plus the specific risk reduction measures for follow-up action.

This fact sheet should be read in conjunction with the main assessment report available at: www.unep.org/nigeria.



I - Site Description				
Site Name	KWAWA	OBIOIARDR		
Site Number	qc_016-001	-AKPAJQ		
LGA	KHANA	ABAM • EBUBU		
Main community	KWAWA	SIME TAI		
Surrounding communities	KWAWA WIIKUE KWAWA YORLA	ELEME OGU KPORGHOR DEKEN KRORKORO KRORKORO KRORKORO KHANA OPUOKO BORI LUEGBO-BEERI BERA BERA ZAAKPON		
Investigated area (ha)	65.46	OGU/BOLO GOKANA T		
Category	SPDC Legacy Site			
Eastings (WGS 84, Zone 32)	J) 331623	BONNY BONNY KAA		
Northings (WGS 84, Zone 32	N) 509527			
		T Oil Pipe in operation Diverver		
for risk reduction - A cc the re- - The - High out. - Floa - The - Run and in - Add excav - A de - A sy yet im - A de - Whi	mmunity based security and surveillance syst strictions which are needed to protect public he impacted area should be demarcated and app ly contaminated core areas should be fenced ting oil on the surface, if any, should be collect site should be remodelled to prevent run off fr off from the area should be monitored and if n uplemented. tional soil sampling along with trial pits should ated for clean up. tailed plan should be prepared for clean up of stem of ground water monitoring wells should be acted by ground water contamination. tailed plan should be prepared for clean up of	509527 LGA boundaries Andori CLOMA unities should be informed in community meetings about health and safety precautions. Image: Clome and the and		

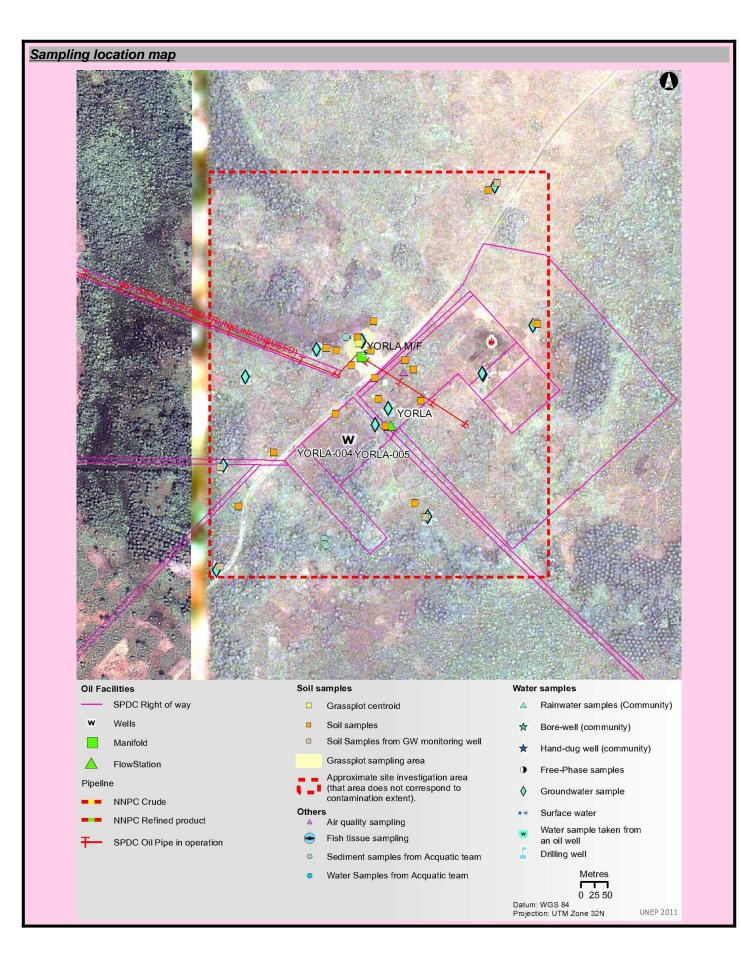
II - Oilfield Infrastructure Type			
Wells	YORLA-004 (abandoned)		
	YORLA-005 (suspended)		
Flowstations	No		
Manifolds	No		
Flaresites	No		
Oil pipeline in operation	8" Yorla FS to Bomu tie-in MF Delivery line(Disused) 16" YORLA TO BOMU TRUNKLINE(DISUSED)		
NNPC crude line	No		
NNPC product line	No		
	III - Spill History		
Spills reported by SPDC	Incident Number	Incident Date	
	1992_00177	19921023	
	1992_00207	19921209	
	1993_0088	19930114	
	1993_00151	19930506	
Spill reported by community	Yes		
	N/ Data Caraanir		
	IV - Data Screenir	lý	
Assessment criteria	IV - Data Screenir		
Assessment criteria Soil contamination	Nigerian standards EGASPIN (intervention valu		
		e 5000 mg/kg; target value 50 mg/kg)	
Soil contamination	Nigerian standards EGASPIN (intervention valu	e 5000 mg/kg; target value 50 mg/kg) e 600 µg/l; target value 50 µg/l)	
Soil contamination Groundwater contamination	Nigerian standards EGASPIN (intervention valu Nigerian standards EGASPIN (intervention valu Nigerian standards EGASPIN (intervention valu WHO guidelines (benzene: 10 µg/l)	e 5000 mg/kg; target value 50 mg/kg) e 600 µg/l; target value 50 µg/l) e 5000 mg/kg; target value 50 mg/kg)	
Soil contamination Groundwater contamination Sediment contamination	Nigerian standards EGASPIN (intervention valu Nigerian standards EGASPIN (intervention valu Nigerian standards EGASPIN (intervention valu	e 5000 mg/kg; target value 50 mg/kg) e 600 µg/l; target value 50 µg/l) e 5000 mg/kg; target value 50 mg/kg)	
Soil contamination Groundwater contamination Sediment contamination	Nigerian standards EGASPIN (intervention valu Nigerian standards EGASPIN (intervention valu Nigerian standards EGASPIN (intervention valu WHO guidelines (benzene: 10 µg/l)	e 5000 mg/kg; target value 50 mg/kg) e 600 µg/l; target value 50 µg/l) e 5000 mg/kg; target value 50 mg/kg)	
Soil contamination Groundwater contamination Sediment contamination Drinking water contamination	Nigerian standards EGASPIN (intervention valu Nigerian standards EGASPIN (intervention valu Nigerian standards EGASPIN (intervention valu WHO guidelines (benzene: 10 µg/l)	e 5000 mg/kg; target value 50 mg/kg) e 600 μg/l; target value 50 μg/l) e 5000 mg/kg; target value 50 mg/kg) 3 μg/l)	
Soil contamination Groundwater contamination Sediment contamination Drinking water contamination Number of soil samples	Nigerian standards EGASPIN (intervention valu Nigerian standards EGASPIN (intervention valu Nigerian standards EGASPIN (intervention valu WHO guidelines (benzene: 10 µg/l)	e 5000 mg/kg; target value 50 mg/kg) e 600 μg/l; target value 50 μg/l) e 5000 mg/kg; target value 50 mg/kg) 3 μg/l) 85	
Soil contamination Groundwater contamination Sediment contamination Drinking water contamination Number of soil samples Deepest investigation (m) Maximum soil TPH (mg/kg)	Nigerian standards EGASPIN (intervention valu Nigerian standards EGASPIN (intervention valu Nigerian standards EGASPIN (intervention valu WHO guidelines (benzene: 10 µg/l)	e 5000 mg/kg; target value 50 mg/kg) e 600 μg/l; target value 50 μg/l) e 5000 mg/kg; target value 50 mg/kg) 3 μg/l) 85 5.2	
Soil contamination Groundwater contamination Sediment contamination Drinking water contamination Number of soil samples Deepest investigation (m) Maximum soil TPH (mg/kg)	Nigerian standards EGASPIN (intervention valu Nigerian standards EGASPIN (intervention valu Nigerian standards EGASPIN (intervention valu WHO guidelines (benzene: 10 µg/l) Nigerian drinking water standards (mineral oils:	e 5000 mg/kg; target value 50 mg/kg) e 600 µg/l; target value 50 µg/l) e 5000 mg/kg; target value 50 mg/kg) 3 µg/l) 85 5.2 8,820.000	
Soil contamination Groundwater contamination Sediment contamination Drinking water contamination Number of soil samples Deepest investigation (m) Maximum soil TPH (mg/kg) Number of soil measurements gree	Nigerian standards EGASPIN (intervention valu Nigerian standards EGASPIN (intervention valu Nigerian standards EGASPIN (intervention valu WHO guidelines (benzene: 10 µg/l) Nigerian drinking water standards (mineral oils:	e 5000 mg/kg; target value 50 mg/kg) e 600 μg/l; target value 50 μg/l) e 5000 mg/kg; target value 50 mg/kg) 3 μg/l) 85 5.2 8,820.000 2	
Soil contamination Groundwater contamination Sediment contamination Drinking water contamination Number of soil samples Deepest investigation (m) Maximum soil TPH (mg/kg) Number of soil measurements gre Deepest sample greater than EGA Number of soil measurements below	Nigerian standards EGASPIN (intervention valu Nigerian standards EGASPIN (intervention valu Nigerian standards EGASPIN (intervention valu WHO guidelines (benzene: 10 µg/l) Nigerian drinking water standards (mineral oils:	e 5000 mg/kg; target value 50 mg/kg) e 600 μg/l; target value 50 μg/l) e 5000 mg/kg; target value 50 mg/kg) 3 μg/l) 85 5.2 8,820.000 2 0.4	
Soil contamination Groundwater contamination Sediment contamination Drinking water contamination Number of soil samples Deepest investigation (m) Maximum soil TPH (mg/kg) Number of soil measurements gre Deepest sample greater than EGA Number of soil measurements below	Nigerian standards EGASPIN (intervention valu Nigerian standards EGASPIN (intervention valu Nigerian standards EGASPIN (intervention valu WHO guidelines (benzene: 10 µg/l) Nigerian drinking water standards (mineral oils:	e 5000 mg/kg; target value 50 mg/kg) e 600 μg/l; target value 50 μg/l) e 5000 mg/kg; target value 50 mg/kg) 3 μg/l) 85 5.2 8,820.000 2 0.4 56	
Soil contamination Groundwater contamination Sediment contamination Drinking water contamination Number of soil samples Deepest investigation (m) Maximum soil TPH (mg/kg) Number of soil measurements gree Deepest sample greater than EGA Number of soil measurements below	Nigerian standards EGASPIN (intervention valu Nigerian standards EGASPIN (intervention valu Nigerian standards EGASPIN (intervention valu WHO guidelines (benzene: 10 µg/l) Nigerian drinking water standards (mineral oils: eater than EGASPIN intervention value ASPIN (m) ow 1m ow 1m greater than EGASPIN intervention value	e 5000 mg/kg; target value 50 mg/kg) e 600 μg/l; target value 50 μg/l) e 5000 mg/kg; target value 50 mg/kg) 3 μg/l) 85 5.2 8,820.000 2 0.4 56 0	
Soil contamination Groundwater contamination Sediment contamination Drinking water contamination Number of soil samples Deepest investigation (m) Maximum soil TPH (mg/kg) Number of soil measurements gre Deepest sample greater than EGA Number of soil measurements below Number of soil measurements below Number of soil measurements below	Nigerian standards EGASPIN (intervention valu Nigerian standards EGASPIN (intervention valu Nigerian standards EGASPIN (intervention valu WHO guidelines (benzene: 10 µg/l) Nigerian drinking water standards (mineral oils: eater than EGASPIN intervention value ASPIN (m) ow 1m ow 1m greater than EGASPIN intervention value	e 5000 mg/kg; target value 50 mg/kg) e 600 μg/l; target value 50 μg/l) e 5000 mg/kg; target value 50 mg/kg) 3 μg/l) 85 5.2 8,820.000 2 0.4 56 0	
Soil contamination Groundwater contamination Sediment contamination Drinking water contamination Number of soil samples Deepest investigation (m) Maximum soil TPH (mg/kg) Number of soil measurements gre Deepest sample greater than EGA Number of soil measurements below Number of soil measurements below Number of soil measurements below	Nigerian standards EGASPIN (intervention valu Nigerian standards EGASPIN (intervention valu Nigerian standards EGASPIN (intervention valu WHO guidelines (benzene: 10 µg/l) Nigerian drinking water standards (mineral oils: eater than EGASPIN intervention value ASPIN (m) ow 1m ow 1m greater than EGASPIN intervention value	e 5000 mg/kg; target value 50 mg/kg) e 600 μg/l; target value 50 μg/l) e 5000 mg/kg; target value 50 mg/kg) 3 μg/l) 85 5.2 8,820.000 2 0.4 56 0 12 77,000	
Soil contamination Groundwater contamination Sediment contamination Drinking water contamination Number of soil samples Deepest investigation (m) Maximum soil TPH (mg/kg) Number of soil measurements gree Deepest sample greater than EGA Number of soil measurements below Number of soil measurements below Number of soil measurements below Number of ground water samples Maximum groundwater TPH (µg/l) Number of groundwater measurements	Nigerian standards EGASPIN (intervention valu Nigerian standards EGASPIN (intervention valu Nigerian standards EGASPIN (intervention valu WHO guidelines (benzene: 10 µg/l) Nigerian drinking water standards (mineral oils: eater than EGASPIN intervention value ASPIN (m) ow 1m ow 1m greater than EGASPIN intervention value ments greater than EGASPIN intervention value	e 5000 mg/kg; target value 50 mg/kg) e 600 μg/l; target value 50 μg/l) e 5000 mg/kg; target value 50 mg/kg) 3 μg/l) 85 5.2 8,820.000 2 0.4 56 0 12 77,000 3	
Soil contamination Groundwater contamination Sediment contamination Drinking water contamination Number of soil samples Deepest investigation (m) Maximum soil TPH (mg/kg) Number of soil measurements gre Deepest sample greater than EGA Number of soil measurements below Number of soil measurements below Number of soil measurements below Number of ground water samples Maximum groundwater TPH (µg/l) Number of groundwater measurerer Number of community well samples	Nigerian standards EGASPIN (intervention valu Nigerian standards EGASPIN (intervention valu Nigerian standards EGASPIN (intervention valu WHO guidelines (benzene: 10 µg/l) Nigerian drinking water standards (mineral oils: eater than EGASPIN intervention value ASPIN (m) ow 1m ow 1m greater than EGASPIN intervention value ments greater than EGASPIN intervention value	e 5000 mg/kg; target value 50 mg/kg) e 600 μg/l; target value 50 μg/l) e 5000 mg/kg; target value 50 mg/kg) 3 μg/l) 85 5.2 8,820.000 2 0.4 56 0 12 77,000 3 0	
Soil contamination Groundwater contamination Sediment contamination Drinking water contamination Number of soil samples Deepest investigation (m) Maximum soil TPH (mg/kg) Number of soil measurements gre Deepest sample greater than EGA Number of soil measurements below Number of soil measurements below Number of soil measurements below Number of ground water samples Maximum groundwater TPH (µg/l) Number of groundwater measurer Number of community well samples Presence of hydrocarbons in comm	Nigerian standards EGASPIN (intervention valu Nigerian standards EGASPIN (intervention valu Nigerian standards EGASPIN (intervention valu WHO guidelines (benzene: 10 µg/l) Nigerian drinking water standards (mineral oils: eater than EGASPIN intervention value ASPIN (m) ow 1m ow 1m ow 1m greater than EGASPIN intervention value ments greater than EGASPIN intervention value	e 5000 mg/kg; target value 50 mg/kg) e 600 μg/l; target value 50 μg/l) e 5000 mg/kg; target value 50 mg/kg) 3 μg/l) 85 5.2 8,820.000 2 0.4 56 0 12 77,000 3 0 Not applicable	
Soil contamination Groundwater contamination Sediment contamination Drinking water contamination Number of soil samples Deepest investigation (m) Maximum soil TPH (mg/kg) Number of soil measurements gre Deepest sample greater than EGA Number of soil measurements below Number of soil measurements below Number of soil measurements below Number of ground water samples Maximum groundwater TPH (µg/l) Number of groundwater measurer Number of community well samples Presence of hydrocarbons in common Number of CL sediment TPH (mg/k Number of CL sediment TPH (mg/k	Nigerian standards EGASPIN (intervention valu Nigerian standards EGASPIN (intervention valu Nigerian standards EGASPIN (intervention valu WHO guidelines (benzene: 10 µg/l) Nigerian drinking water standards (mineral oils: eater than EGASPIN intervention value ASPIN (m) ow 1m ow 1m ow 1m greater than EGASPIN intervention value ments greater than EGASPIN intervention value	e 5000 mg/kg; target value 50 mg/kg) e 600 μg/l; target value 50 μg/l) e 5000 mg/kg; target value 50 mg/kg) 3 μg/l) 85 5.2 8,820.000 2 0.4 56 0 12 77,000 3 0 Not applicable 0	

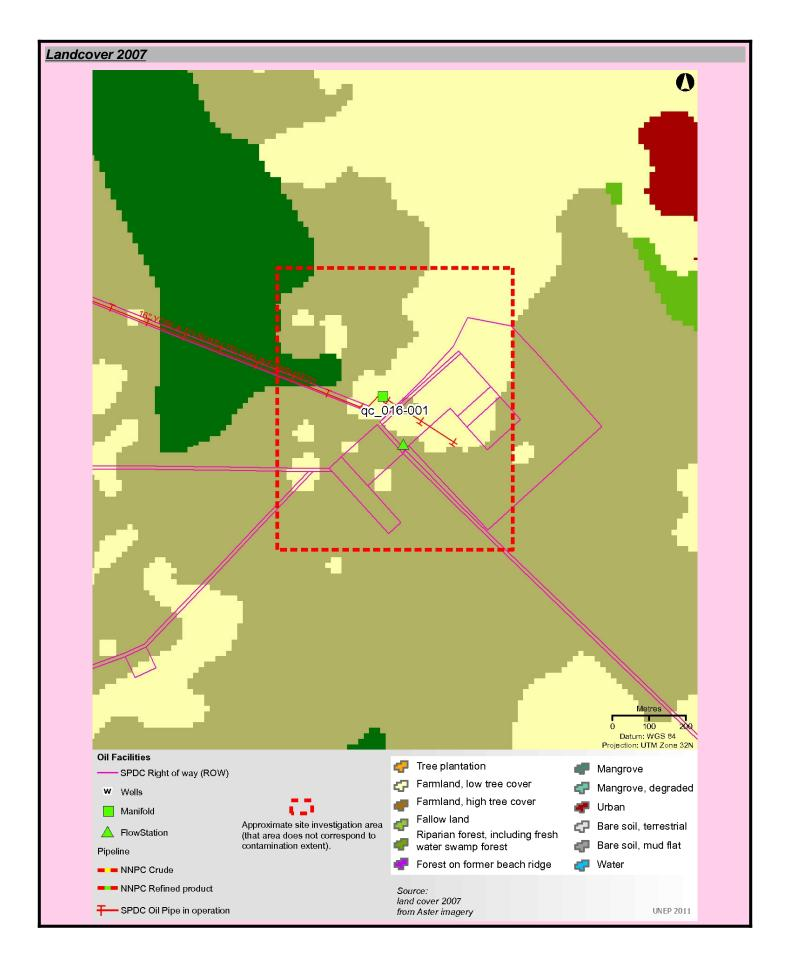


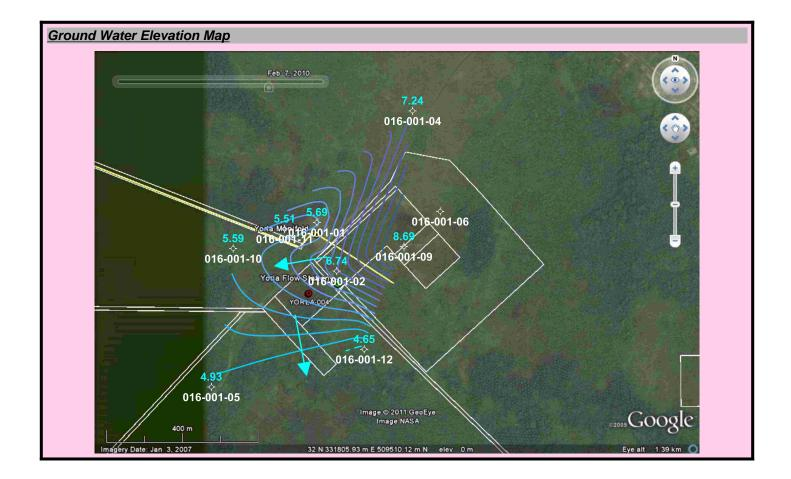
V - Maps

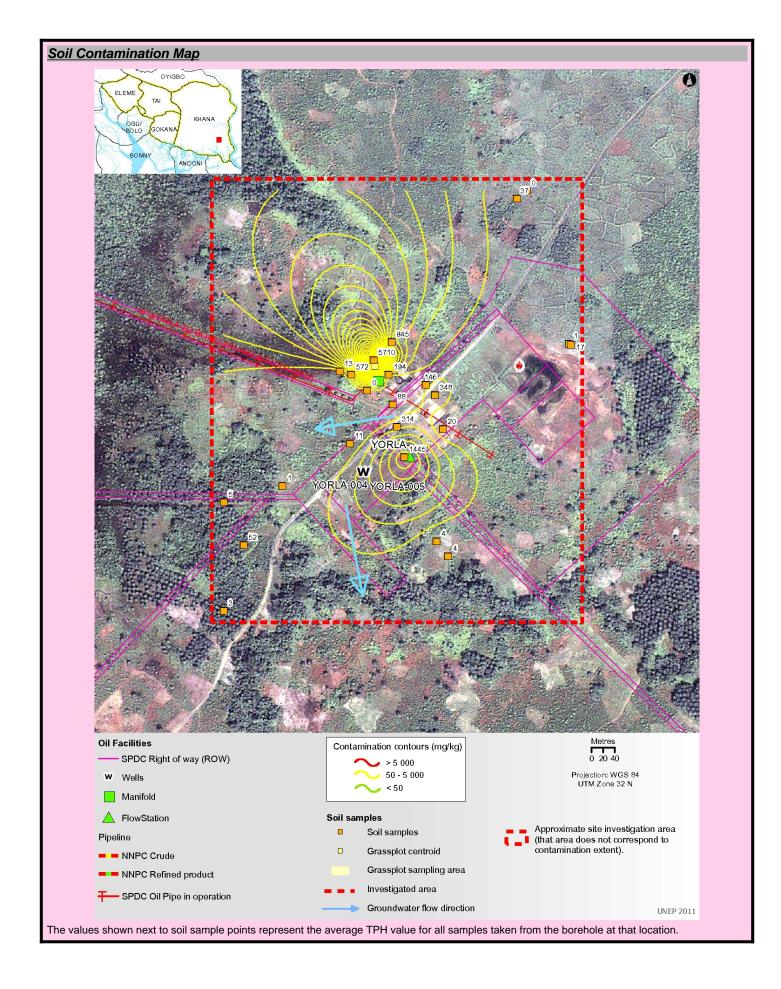
Satellite image of the site

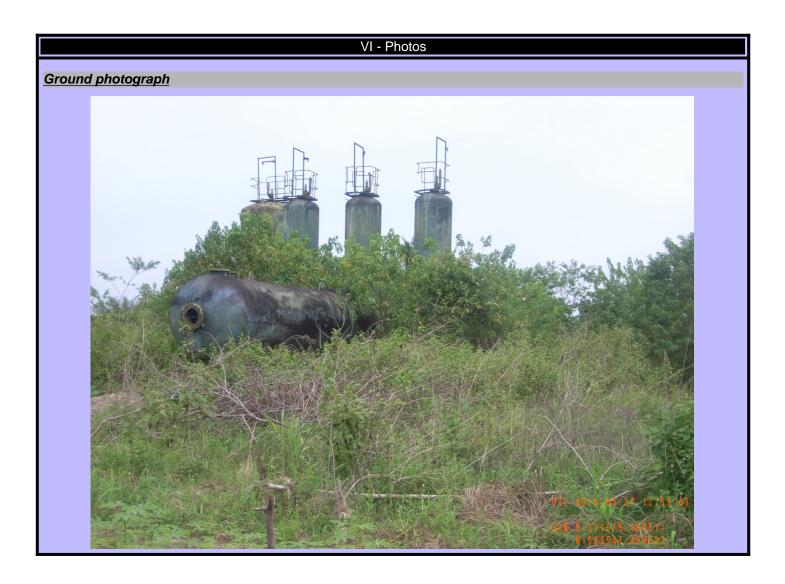












	VII - Sar	nple List		
Soil sample list				
Sample Identifier	Total petroleum hydrocarbon (mg/kg)	Depth (m)	Easting	Northing
1811647	6,380.000	0.40	331582	509597
1811693	1,150.000	0.40	331543	509572
1811748	4,450.000	1.00	331582	509597
1811769	264.000	0.50	331615	509520
1811792	999.000	0.20	331543	509572
1811799	8,820.000	0.20	331582	509597
1811826	3,070.000	-	331585	509586
1811838	1,090.000	0.20	331613	509628
1811857	1,280.000	-	331613	509628
1811880	800.000	0.40	331613	509628
1811940	BDL	1.50	331615	509520
1812238	2,770.000	0.25	331688	509536
1812254	21.300	1.20	331702	509477
1812266	223.000	1.40	331688	509536
1812293	BDL	1.00	331571	509544
1812379	15.000	2.60	331702	509477
1812420	27.900	0.70	331702	509477
1812468	2,070.000	1.00	331635	509429
1812488	659.000	0.50	331622	509481
1812528	141.000	1.50	331622	509481
1812543	820.000	0.50	331635	509429
1812561	194.000	0.50	331608	509572
1812832	59.400	3.00	331688	509536
1812868	237.000	1.00	331543	509572
2294877	182.000	2.20	331357	509277
2294933	27.800	0.40	331541	509452
2294945	BDL	1.00	331424	509379
2294973	5.480	0.40	331424	509379
2294990	14.100	2.80	331541	509452
2295000	BDL	5.00	331357	509277
2295012	35.400	0.80	331322	509163
2295028	BDL	2.20	331322	509163
2295049	15.300	1.20	331357	509277
2295054	17.900	1.00	331322	509351
2295064	BDL	2.00	331322	509351
2295073	BDL	3.00	331322	509163
2295081	BDL	3.50	331691	509283
2295095	14.100	1.40	331691	509283
2295111	BDL	4.00	331322	509163
2295126	BDL	5.00	331691	509283

Sample Identifier	Total petroleum hydrocarbon (mg/kg)	Depth (m)	Easting	Northing
2295301	11.300	0.30	331691	509283
2295320	BDL	4.00	331541	509452
2295344	BDL	2.00	331424	509379
2295359	BDL	3.40	331541	509452
2295379	9.650	0.20	331322	509163
2295419	BDL	2.00	331711	509257
2295444	BDL	3.60	331424	509379
2295460	2.380	4.50	331322	509351
2295486	BDL	1.00	331322	509163
2295501	BDL	0.50	331322	509163
2295518	161.000	0.40	331357	509277
2295534	BDL	1.50	331322	509163
2295562	BDL	1.90	331691	509283
2295575	13.800	1.00	331711	509257
2295589	BDL	4.00	331711	509257
2304419	0.937	3.50	331847	509890
2304456	BDL	1.80	331847	509890
2304797	13.500	0.20	331920	509625
2304975	BDL	2.00	331920	509625
2304993	BDL	4.00	331920	509625
2305001	BDL	4.00	331847	509890
2305109	BDL	0.20	331847	509890
2305200	BDL	0.50	331920	509625
2305217	BDL	0.80	331847	509890
2306057	10.500	1.80	331523	509577
2306091	140.000	1.30	331672	509554
2306120	not analyzed for TPH	4.60	331672	509554
2306141	32.300	1.00	331523	509577
2306205	897.000	0.60	331672	509554
2306240	28.200	0.30	331523	509577
2306303	34.900	1.60	331672	509554
2306325	19.000	4.60	331830	509876
2306354	64.000	2.60	331672	509554
2306379	15.100	2.50	331924	509623
2306425	51.300	0.40	331830	509876
2306458	13.700	3.30	331924	509623
2306491	31.200	5.00	331830	509876
2306546	24.000	5.00	331924	509623
2306594	not analyzed for TPH	5.20	331672	509554
2306638	BDL	4.50	331924	509623

Sample Identifier	Total petroleum hydrocarbon (mg/kg)	Depth (m)	Easting	Northing
2306678	34.300	4.00	331672	509554
2306767	99.800	0.30	331924	509623
2306804	BDL	4.00	331523	509577
2306834	50.100	2.80	331830	509876
2306879	19.200	2.50	331523	509577

Groundwater sample list

Sample Identifier	Total petroleum hydrocarbon (µg/l)	Easting	Northing
1822909	BDL	331616	509432
1822980	50,800	331591	509590
1955917	241	331821	509527
2575307	394	331328	509355
2575331	32	331370	509523
2575374	1,040	331505	509575
2575411	498	331315	509157
2575452	77,000	331590	509591
2575500	BDL	331641	509463
2575941	BDL	331819	509529
2576001	429	331716	509258
2576069	BDL	331843	509884

Guide To Content

Guide to content

The Site Fact Sheets present more detailed data from UNEP's environmental assessment of Ogoniland on a site-by-site basis. Note that all data is based on the analysis of samples taken during the fieldwork period. The period of most intensive fieldwork ran from April to December 2010. The final sampling visit was completed in January 2011.

Here is a guide to the terms and abbreviations used. Please refer to the Environmental Assessment of Ogoniland report for details of EGASPIN target and intervention values.

Terminology

Site number	Reference number allocated by UNEP to identify a study site		
Area (ha)	Estimated surface area (in hectares) of a given study site		
Well	Oil well, also referred to as a production well		
Fugro well	New well installed by Fugro at UNEP's request to enable scientific sampling and monitoring		
Community well	Wells belonging to communities which are used to collect water for drinking and sanitation needs		
Contamination contour	Maps that display the geographical distribution of oil contamination concentrations in an analyzed receptor		
Flare site	Indicates whether the burning of unwanted gas through a pipe (or flare) takes place at a given site		
Flow station	Separation facilities (also called gathering centres) which separate natural gas and water from crude oil extracted from production wells		
Incident number	Numbers as supplied from the SPDC oil spills database		
Manifold	An arrangement of piping or valves designed to control, distribute and often monitor fluid flow		
Abbreviations			
BDL	Below Detection Limit		
CL	Contaminated Land		
EGASPIN	Environmental Guidelines and Standards for Petroleum Industries in Nigeria		
GW	groundwater		
LGA	Local Government Area		
mbgs	metre/s below ground surface		
NNPC	Nigerian National Petroleum Corporation		
SPDC	Shell Petroleum Development Company of Nigeria		
ТРН	total petroleum hydrocarbons		
UNEP	United Nations Environment Programme		

Explanatory Note

1. The recommendations given are for initial risk reduction. Final clean up would need significant additional site specific engineering as well as consultation work.

2. Spill reported by SPDC has the date format YYYYMMDD

3. Assessment is done based on a screening of the measured value against a Nigerian or international standard

4. In the soil sample maps, the highest value has been cut-off to 2 times the intervention value. This was done to visually express the excedences above intervention values. Actual values are given in the sample tables.

5. The values of soil contamination listed in the Soil Contamination Maps are average values of all samples taken at that sampling location