UNITED NATIONS



UNEP/Ocean
Governance/WG.1/INF3



United Nations Environment Programme Distr.: General

1 October 2015

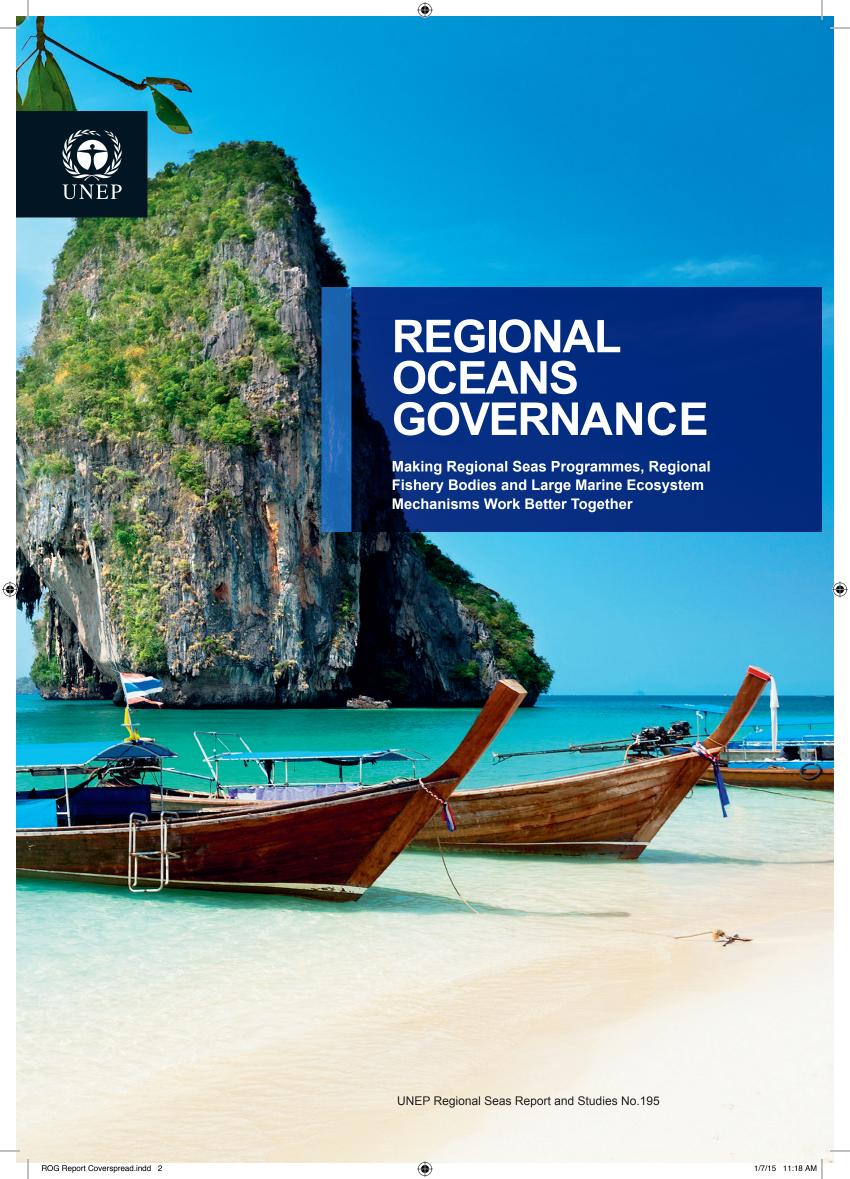
Original: English



The first meeting of the African Ocean Governance Strategy Istanbul, 19 October 2015

Regional Oceans Governance: Making Regional Sea Programmes, Regional Fisheries Bodies and Large Marine Ecosystem Mechanisms Better Work Together

For reasons of economy, this document is printed in a limited number. Delegates are kindly requested to bring their copies to meetings and not to request additional copies.



CITATION: UNEP (2014): Regional Oceans Governance

Making Regional Seas Programmes, Regional Fishery Bodies and Large

Marine Ecosystem Mechanisms Work Better Together

AUTHORS: Raphaël Billé, Lucien Chabason, Petra Drankier, Erik J. Molenaar, Julien

Rochette

SERIES: UNEP Regional Seas Report and Studies No. 195

COVER LAYOUT: Milcah Ndegwa, William Orlale (UNEP)

COVER IMAGE: Shutterstock

INFORMATION: UNEP Regional Seas Programme

PO Box 30552

Nairobi, Kenya

Tel.: +254 20 762 40 33

Fax: +254 20 762 46 18

www.unep.org/regionalseas

Context of the paper

The development of regional governance for the protection of the environment and its biodiversity is unquestionably a cornerstone of international environmental law and policy. With regard to marine and coastal issues, regional oceans governance has mainly been taking place through: (i) Regional Seas programmes, many of them supported or coordinated by the United Nations Environment Programme (UNEP); (ii) regional fishery bodies (RFBs), some established under the framework of the United Nations Food and Agriculture Organization (FAO); and (iii) Large Marine Ecosystem (LME) mechanisms, including projects supported by the Global Environment Facility (GEF). Although based on a similar geographical approach, these regional mechanisms raise concerns relating to their coordination and efficiency, and possibly overlap in what they aim to achieve.

Objectives of the paper

The review of existing regional oceans governance mechanisms in this paper is intended to assist states that participate in such mechanisms, as well as those that consider participating, by clarifying the key distinctions between the mandates of these mechanisms, and highlighting the successes and challenges of existing mechanisms and cooperation between them. Furthermore, options are identified for strengthening existing mechanisms and cooperation between them, as well as for the creation of new regional oceans governance mechanisms, with particular reference to the ecosystem approach.

Disclaimer

Chapter 1 and most of Annex II were submitted for the first time to UNEP on respectively 3 October 2012 and 4 October 2012. Improvements to the text have been made afterwards, but Annex II has not been updated since then. The views expressed in this document are those of the authors only and do not necessarily reflect UNEP's positions.

Regional Oceans Governance

Making Regional Seas Programmes, Regional Fishery Bodies and Large Marine Ecosystem Mechanisms Work Better Together

Raphaël Billé, Lucien Chabason, Petra Drankier, Erik J. Molenaar, Julien Rochette

TABLE OF CONTENTS

Contents

List of	f Acrony	yms	vi
Execu	tive Sun	nmary	ix
1. I	ntroduct	ion	1
1.1.	Cha	llenges for Regional Oceans Governance	1
1.2.	Insti	itutional Framework	3
1	.2.1.	Regional Seas Programmes	3
1	.2.2.	Regional Fishery Bodies	3
1	.2.3.	Large Marine Ecosystem (LME) Mechanisms	
1.3.	Ecos	system Management Concepts	5
1	.3.1.	Evolving Views on Ecosystem Management	5
1	.3.1.	Ecosystem-Based Management (EBM)	
1	.3.2.	Ecosystem Approach	8
1	.3.3.	Ecosystem Approach to Fisheries (EAF)	9
1.4.	Obje	ectives	11
1.5.	Geo	graphical Scope	11
1.6.	Stru	icture	11
2. T	The Glob	oal Framework for the Law of the Sea	13
2.1.	UNO	CLOS and its Implementing Agreements	13
2.2.	Mar	itime Zones and Their Regime	13
2.3.	Rele	evant Global Instruments and Bodies	15
2	.3.1.	Introduction	15
2	.3.2.	The Global Legal and Policy Regime for the Protection	and
P	reservat	tion of the Marine Environment	
2	.3.3.	The Global Legal and Policy Regime for Fisheries	18
2	.3.4.	The Global Legal and Policy Regime for the Conservation of Ma	
E	Biodivers	sity	22
2	2.3.5.	The Global Legal and Policy Regime for Ecosystem-Ba	ased
		nent	
3. F	Regional	Oceans Governance Mechanisms	25
3.1.	Intro	oduction	25
3.2.	Reg	ional Seas Instruments and Bodies	25
3	5.2.1.	Introduction	25
3	5.2.2.	Types of Regional Seas programmes	25
3	.2.3.	Substantive Mandates and Objectives	27
3	5.2.4.	Geographical Mandates	29
3	5.2.5.	Participation	30
3.3.	Reg	ional Fishery Instruments and Bodies	30
3	.3.1.	Introduction	30
3	3.3.2.	Types of RFBs	33
3	3.3.3.	Substantive Mandates and Objectives	35

3.3.4.	Geographical Mandates	36
3.3.5.	Participation	37
3.3.6.	Fisheries Conservation and Management Measures	38
3.4. LM	E Mechanisms	
3.4.1.	Introduction	38
3.4.2.	Types of LME Mechanisms	41
3.4.3.	Substantive Mandates and Objectives	42
3.4.4.	Geographical Mandates	43
3.4.5.	Participation	44
3.5. Coc	operation and Coordination between Regional Oceans	Governance
Mechanism	ns	44
3.5.1.	Introduction	44
3.5.2.	Cooperation and Coordination among Regional Seas Progra	ammes 45
3.5.3.	Cooperation and Coordination among RFBs	45
3.5.4.	Cooperation and Coordination between LME Mechanisms.	46
3.5.5.	Cooperation and Coordination between Regional Seas l	Programmes
and RFB	s46	
3.5.6.	Cooperation and Coordination between Regional Seas I	Programmes
and LMI	E Mechanisms	47
3.5.7.	Cooperation and Coordination between RFBs and LME	Mechanisms
	49	
3.5.8.	Cooperation and Coordination between Regional and Glo	bal Oceans
Governa	nce Mechanisms	50
3.6. Ove	erarching and Comparative Analysis	51
3.6.1.	Comparative analysis of key features of regional oceans	governance
mechani	sms	51
3.6.2.	Successes and challenges of existing regional oceans	governance
mechani	sms	53
3.6.3.	Successes and challenges in cooperation and coordinati	on between
regional	oceans governance mechanisms	62
	ıdies	
	t Asia Region	
4.1.1.	East Asian regional oceans governance mechanisms	64
4.1.2.	Cooperation and coordination between East Asian region	
	nce mechanisms	
4.2. We	st, Central and South Africa Region	
4.2.1.	West, Central and South Africa regional oceans	governance
mechani	sms	
4.2.2.	Cooperation and coordination between regional oceans	-
	sms	
	diterranean Region	
4.3.1.	Introduction	
4.3.2.	Regional Oceans Governance mechanisms in the Mediterra	
	The Regional Seas programme: the Mediterranean Action Pla	
	Regional fishery bodies	
43221	GFCM	96

4.3.3. The Strategic Partnership for the Mediterranean Sea Large Marine Ecosystem (MedPartnership)	4.3.2.2.2. ICCAT	97
4.3.4. The Union for the Mediterranean		
4.3.5. Synthesis	Ecosystem (MedPartnership)	99
4.3.6. Cooperation and coordination between the Regional Oceans Governance mechanisms in the Mediterranean	4.3.4. The Union for the Mediterranean	103
Governance mechanisms in the Mediterranean	4.3.5. Synthesis	106
4.3.6.1. Cooperation and coordination between the Mediterranean Action Plan and relevant RFBs	4.3.6. Cooperation and coordination between the Regional Oce	ans
and relevant RFBs	Governance mechanisms in the Mediterranean	111
4.3.6.2. Cooperation and coordination between the Mediterranean Action Plan and the Strategic Partnership for the Mediterranean Sea Large Marine Ecosystem (MedPartnership)	4.3.6.1. Cooperation and coordination between the Mediterranean Action F	Plan
and the Strategic Partnership for the Mediterranean Sea Large Marine Ecosystem (MedPartnership)		
(MedPartnership)	4.3.6.2. Cooperation and coordination between the Mediterranean Action F	Plan
4.3.6.3. Cooperation and coordination between relevant RFBs and the Strategic Partnership for the Mediterranean Sea Large Marine Ecosystem (MedPartnership)		
Partnership for the Mediterranean Sea Large Marine Ecosystem (MedPartnership)	` 1'	
(MedPartnership)1124.3.6.4. Cooperation and coordination between the Union for the Mediterranean and the other regional organisations1124.3.7. Conclusion1135. Options for Regional Oceans Governance Mechanisms1145.1. Preliminary Remarks1145.2. What should be Avoided in the Future1145.3. The Way Forward115References119Glossary124ANNEX I: Regional Seas Programmes126		
4.3.6.4. Cooperation and coordination between the Union for the Mediterranean and the other regional organisations		
Mediterranean and the other regional organisations1124.3.7. Conclusion1135. Options for Regional Oceans Governance Mechanisms1145.1. Preliminary Remarks1145.2. What should be Avoided in the Future1145.3. The Way Forward115References119Glossary124ANNEX I: Regional Seas Programmes126		
4.3.7.Conclusion1135.Options for Regional Oceans Governance Mechanisms1145.1.Preliminary Remarks1145.2.What should be Avoided in the Future1145.3.The Way Forward115References119Glossary124ANNEX I: Regional Seas Programmes126	<u>•</u>	
5. Options for Regional Oceans Governance Mechanisms 114 5.1. Preliminary Remarks 114 5.2. What should be Avoided in the Future 114 5.3. The Way Forward 115 References 119 Glossary 124 ANNEX I: Regional Seas Programmes 126		
5.1. Preliminary Remarks 114 5.2. What should be Avoided in the Future 114 5.3. The Way Forward 115 References 119 Glossary 124 ANNEX I: Regional Seas Programmes 126		
5.2. What should be Avoided in the Future1145.3. The Way Forward115References119Glossary124ANNEX I: Regional Seas Programmes126	1	
5.3. The Way Forward 115 References 119 Glossary 124 ANNEX I: Regional Seas Programmes 126	· · · · · · · · · · · · · · · · · · ·	
References		
Glossary	·	
ANNEX I: Regional Seas Programmes		
	· · · · · · · · · · · · · · · · · · ·	
ANNEX II: Regional Fishery Bodies144		
	ANNEA II: Regional Fishery Bodies	144

List of Acronyms

Note: acronyms for international instruments and RFBs are not included. As regards RFBs, see Table 3.2 in subsection 3.3.1 for a complete list of RFBs with acronyms.

ABNJ Areas beyond national jurisdiction

Areas Beyond National Jurisdiction ATS Antarctic Treaty System

BBNJ Working Ad Hoc Open-ended Informal Working Group to study issues Group relating to the conservation and sustainable use of marine

biological diversity beyond areas of national jurisdiction

BCC Benguela Current Commission
BP/RAC Blue Plan Regional Activity Centre
CBD Convention on biological diversity

CCLME Canary Current Large Marine Ecosystem
COBSEA Coordinating Body of the Seas of East Asia

COFI FAO Committee on Fisheries
COP Conference of the Parties
COP Conference of the Parties
EAF ecosystem approach to fisheries

EAS East Asian Seas

EBM ecosystem-based management

EBSA ecologically or biologically significant marine area

EEZ exclusive economic zone

EIA environmental impact assessment

EU European Union EU European Union

FAO United Nations Food and Agriculture Organization FAO United Nations Food and Agriculture Organisation FFEM Fonds Français pour l'Environnement Mondial GAIRAS generally accepted international rules and standards

GCC Guinea Current Commission

GCLME Guinea Current Large Marine Ecosystem

GEF Global Environmental Facility
GEF Global Environment Facility

GFCM General Fisheries Commission for the Mediterranean and Black

Sea

GOOS Global Ocean Observing System

GPA Global Programme of Action for the Protection of the Marine

Environment from Land-based Activities

GWP-Med Global Water Partnership – Mediterranean

ICCAT International Commission for the Conservation of Atlantic Tunas

ICZM integrated coastal zone management ICZM Integrated Coastal Zone Management IMO International Maritime Organization

INFO/RAC Information and Communication Regional Activity Centre

IOC Intergovernmental Oceanographic Commission of UNESCO

ISA International Seabed Authority

IUU Illegal, unreported and unregulated (fishing)

IWC International Whaling Commission
IWRM Integrated Water Resources Management

LBSA Land-based sources and activities

LME Large marine ecosystem MAP Mediterranean Action Plan

MCSD Mediterranean Commission on Sustainable Development

MEDU MAP Coordinating Unit

MIO-ECSDE Mediterranean Information Office for Environment, Culture and

Sustainable Development

MOP Meeting of the Parties

MOU Memorandum of Understanding MoU Memorandum of Understanding

MPA marine protected area MPA Marine Protected Area

MSSD Mediterranean Strategy on Sustainable Development

MSY maximum sustainable yield
MTF Mediterranean Trust Fund
NAP National Action Plan
NFP National Focal Points

NGO Non-Governmental Organisation

nm nautical mile

NOAA United States National Oceanic and Atmospheric Administration

NOWPAP Northwest Pacific Action Plan

PAP/RAC Priority Action Programme Regional Activity Centre

PCBs Polychlorinated Biphenyls

PEMSEA Partnerships in Environmental Management for the Seas of East

Asia

PMU Project Management Unit
POPs Persistent Organic Pollutants
RAC regional activity centre
RAC Regional Activity Centre
RCU Regional Coordinating Unit

REMPEC Regional Marine Pollution Emergency Response Centre for the

Mediterranean Sea

RFB regional fishery body
RFB Regional Fishery Body

RFMO regional fisheries management organisation

RSP UNEP's Regional Seas Programme

SAP Strategic Action Programme

SAP-BIO Strategic Action Program for the Conservation of Mediterranean

Marine and Coastal Biological Diversity

SAP-MED Strategic Action Program to address pollution from land-based

activities

SBSTTA CBD's Subsidiary Body on Scientific, Technical and

Technological Advice

SCP/RAC Sustainable Consumption and Production Regional Activity

Centre

SOM Senior Officials Meetings

SPA/RAC Specially Protected Areas Regional Activity Centre

SPCG Strategic Partnership Coordination Group SPSC Strategic Partnership Steering Committee

TAC total allowable catch

TDA Transboundary Diagnostic Analysis
TDA Transboundary Diagnostic Analysis

TDA-MED Transboundary Diagnostic Analysis for the Mediterranean

UfM Union for the Mediterranean

UNCLOS United Nations Convention on the Law of the Sea

UNDP United Nations Development Programme
UNEP United Nations Environment Programme
UNEP United Nations Environment Programme

UNESCO United Nations Educational, Scientific and Cultural Organization

UNGA United Nations General Assembly UNGA United Nations General Assembly

UNIDO United Nations Industrial Development Organisation

VME vulnerable marine ecosystem

WB The World Bank

Executive Summary

Introduction and Objective

Oceans are of vital importance to the international community. Not only for their living and non-living resources, or the shipping and other maritime uses they facilitate, but also for the key role they play in the global climate and weather system. The marine environment, its resources and its biodiversity are under increasing threat by human activities — both maritime and terrestrial. Anthropogenic climate change, other forms of sea-based and land-based pollution, habitat destruction, accidental or intentional introductions of alien species, over-exploitation of renewable resources and destructive fishing practices are among the most serious threats. While each of these threats requires dedicated, separate attention, there is increasingly wide support for more holistic and integrated governance approaches that take due account of the spatial dimension and functioning of ecosystems. This paper uses the concept of ecosystem-based management (EBM) to refer to such approaches.

The following three types of regional oceans governance mechanisms are reviewed in this paper:

- (a) Regional Seas programmes, most of which are supported or coordinated by the United Nations Environment Programme (UNEP);
- (b) Regional fishery bodies (RFBs), some of which have been established under the framework of the United Nations Food and Agriculture Organization (FAO); and
- (c) Large Marine Ecosystem (LME) mechanisms, including projects supported by the Global Environment Facility (GEF).

This review is intended to assist states that participate in existing regional oceans governance mechanisms, as well as those that consider participating in them, by clarifying the key distinctions between their mandates, and highlighting the successes and challenges of existing mechanisms and cooperation and coordination between them. Furthermore, options are identified for strengthening existing mechanisms and cooperation and coordination between them, as well as for the creation of new regional oceans governance mechanisms, with particular reference to EBM.

Global Framework for the Law of the Sea

Regional oceans governance mechanisms operate under the global framework for the law of the sea, whose cornerstone is the United Nations Convention on the Law of the Sea (UNCLOS) and its two Implementing Agreements (on deep-sea mining and fish stocks). A new Implementing Agreement on marine biodiversity in areas beyond national jurisdiction – which may culminate in a legally binding obligation on EBM – is currently considered under the auspices of the United Nations General Assembly (UNGA).

A large number of global and regional instruments and bodies either implement the UNCLOS and its Implementing Agreements, complement them, or do both. Chapter 2 provides an overview of relevant key features of the UNCLOS and its Implementing Agreements as well as other related global instruments and bodies. Separate subsections focus on the 'protection and preservation of the marine environment', 'fisheries', 'conservation of marine biodiversity' and 'EBM'. Each devotes specific attention to obligations on regional cooperation and implementation laid down in global instruments.

Analysis of Existing Regional Oceans Governance Mechanisms

The paper's analysis of existing the Regional Seas programmes, RFBs and LME mechanisms is laid down in Chapters 3 and 4, and its two Annexes. The two casestudies in Chapter 4 – on the East Asia Region, and the West, Central and South Africa Region – as well as the detailed information on the Regional Seas programmes and the RFBs in Annexes I and II, provided inputs for the analysis in Chapter 3. This analysis focuses first of all on categorizing mechanisms, and identifying their substantive mandates and objectives, geographical mandates, and participation. Table ES.1 below contains a schematic overview of the comparative analysis of key features of the three types of regional oceans governance mechanisms.

Successes and Challenges of Existing Regional Oceans Governance Mechanisms

Each type of regional oceans governance mechanism has had many successes so far but also continues to face a variety of challenges. While Regional Seas programmes and RFBs are well-established and generally accepted regional oceans governance mechanisms, the key problems they were meant to resolve remain as pressing or worse than when they were founded. Land-based pollution and over-exploitation of target species – often due to overcapacity and subsidies – are among their most serious challenges, together with implementing a precautionary approach to fisheries management. Many Regional Seas programmes lack modern and well-funded institutions. While LME mechanisms have strengthened regional oceans governance, for instance by generating valuable scientific data and assessments, as well as contributing to capacity building, their principal challenge is to ensure that their successes secure sufficient support by regional stakeholders and are fed into adequate governance mechanisms so that regional threats to the marine environment and its biodiversity are addressed.

Table ES.1: Key Features of Regional Oceans Governance Mechanisms

	Regional Seas	RFBs	LME mechanisms
Geographical	programmes Mostly coastal areas up	Three groups: (1) both high	Some in high seas but
scope	to the limits of EEZ (with CCAMLR, Barcelona, OSPAR and SPREP conventions covering areas beyond national jurisdiction (ABNJ; high seas and the Area)	seas and coastal state maritime zones; (2) only or mainly the high seas; and (3) only coastal state maritime zones	most in EEZ and territorial sea only
Mandate	From pollution to protection of marine biodiversity No mandate on what is covered by sectoral organisations such as IMO ¹ , ISA, FAO / RFBs	Advisory or not; Specific (types of) species or 'residual' within certain area; Mostly only one human activity, namely fishing (and associated activities); sometimes also aquaculture and/or research; Aimed at target species or EAF;	Multi-sectoral ecosystem-based assessment and management of LME goods and services.
Participation	Only coastal states (with the exception of the ATS)	Depending on spatial scope, either exclusively coastal states or both coastal states and extra-regional states (mostly distant water fishing states)	Only coastal states
Institutional arrangements	Secretariat / RCU, COP / inter- governmental meeting. RACs in some Status depending on nature of relationship to UNEP	Stand-alone bodies or FAO bodies; International organizations (with secretariat) or Conference of the Parties/Meetings of the Parties (COPs/MOPs) (commonly without secretariat)	Multi-agency partnership, under the leadership of an international organisation Very few institutions established (Beguile Current Commission + Guinea soon)

However, many Regional Seas programmes have adopted Oil spills / Emergency protocols, which are also a topic in the framework of IMO's mandate. In some cases, RACs have been created to deal with this issue and are run or supported by IMO.

Cooperation and Coordination between Existing Regional Oceans Governance Mechanisms

In sections 3.5 and 3.6 and Chapter 4, attention is paid to cooperation and coordination between existing regional oceans governance mechanisms, which can occur either among the same types of mechanisms or between different types of mechanisms.

Because the three types of regional oceans governance mechanisms investigated in this paper have been conceived and designed successively and independently from one another – and not as a bundle of complementary tools – cooperation and coordination between them is a crucial challenge.

Despite the absence of a general framework and obligation to cooperate, regional oceans governance mechanisms make increasing efforts to ensure the coordination between their respective activities. Indeed, more and more Regional Seas programmes and RFBs enter in partnerships, among other things through memoranda of understanding. LME mechanisms have entered this rather over-crowded governance arena trying to support rather than disturb on-going efforts. Some of the Regional Seas programmes and the RFBs have even managed to strengthen their activities making use of GEF LME projects. However, the issue will have to be addressed much more explicitly by the GEF in the near future if synergies are to be fully exploited.

The level of cooperation and coordination between regional ocean governance mechanisms varies from one region to another, however, as illustrated by the two case-studies provided in Chapter 4. In the West, Central and South Africa Region, cooperation between RFBs and the Abidjan Convention seems to be on track, as demonstrated by the 2012 Decision of the Abidjan Convention Contracting Parties to work together with these organisations and develop fields of cooperation. The Guinea Current Large Marine Ecosystem (GCLME) project has proven useful in the process of revitalising the Abidjan Convention. The Canary Current Large Marine Ecosystem (CCLME) project – currently being implemented – has established cooperative arrangements both with the Abidjan Convention and the Sub-Regional Fisheries Commission (SRFC). The decision to create the Guinea Current Commission (GCC) within the Abidjan Convention framework is a positive approach in terms of governance and will certainly facilitate the cooperation between both mechanisms.

The East Asian region is a telling example of organisational complexity with regard to regional oceans governance. The two Regional Seas programmes and two RFBs in the region are complemented with a high density of LMEs, some of them still being purely ecological concepts while others have been the subject of a GEF LME project producing a Transboundary Diagnostic Analysis (TDA) and a Strategic Action Programme (SAP). To make it more complex, some GEF projects covered two LMEs

with one not being part of the region² like the South China Sea and Gulf of Thailand LME project. The potential Yellow Sea Commission, emerging from the YSLME project on top of pre-existing NOWPAP and RFBs, is an additional example of questionable addition of layers of institutions.

Last, it should be kept in mind when considering coordination between RFBs and Regional Seas programmes that these are often individually weak mechanisms: they are short of resources to effectively implement their mandates, and states remain the key actors when it comes to concrete implementation of measures agreed at the regional level. Therefore, while cooperation and coordination are major issues, they should never overshadow the basic need to strengthen each mechanism in itself in the first place.

Options for New and Existing Regional Oceans Governance Mechanisms

The concluding Chapter provides recommendations and options towards applying EBM in regional oceans governance. This means making the existing system more coherent, effective and efficient, including by a better use of scarce available resources (human, financial, logistical, etc.). This may be done through:

- (a) Strengthening existing regional oceans governance mechanisms;
- (b) Creating new regional oceans governance mechanisms (including to replace existing ones) as necessary; and
- (c) Enhancing cooperation and coordination between existing as well as new mechanisms.

We first draw attention to three strategic dead-ends that should be avoided:

- 1. Bypassing existing regional oceans governance mechanisms in cases where they are deemed weak or at least unable to deliver change;
- 2. Developing action plans without seriously considering future implementation issues, means, resources and actors; and
- 3. Passively or actively maintaining weak regional oceans governance mechanisms while claiming the importance of the regional oceans governance.

Second, while acknowledging that regional oceans governance is made of highly heterogeneous arrangements – which makes it difficult to read and embrace globally – and that this variety reflects the fragmentation of competences at the national level, we suggest:

1. To revise the mandates of various regional oceans governance mechanisms so as, *inter alia*, to fill gaps and facilitate EAF implementation by RFBs and EBM by Regional Seas programmes;

In the sense of the Partnership in Environmental Management for the Seas of East Asia (PEMSEA).

- 2. To strengthen the functioning of individual mechanisms in parallel to efforts to improve their coordination; and
- 3. To promote essentially informal cooperation and coordination arrangements, which are often more realistic for historical and institutional reasons than formal reorganisations. For instance merging the Regional Seas programmes and the RFBs into so-called Regional Oceans Management Organisations (ROMOs) may be the way forward in a few very specific cases but cannot be a generally applicable pathway. In the same vein, the Benguela Current Commission (BCC) is suited to a specific context but should not be taken as a model since its generalisation would reinforce the institutional proliferation syndrome.

Finally, we devote special attention to LME mechanisms and their role in regional oceans governance. Many of them have only materialised thanks to a GEF project, which raises concerns as to their sustainability, while an increasing number of originally GEF-supported LME projects have also given birth to formal, perennial organisations, which then raises other concerns about the 'niche' they may occupy in the crowded oceans governance landscape. Whereas the added value of LME mechanisms with regard to TDAs and SAPs is widely acknowledged, there is also a widespread expert opinion that the governance dimension of LME mechanisms needs further consideration. We recommend that national and international agencies supporting LME mechanisms work together to develop and adopt an explicit and comprehensive strategy with regard to LME governance. Some guiding principles could include:

- 1. Governance, and its knowledge needs, should be first and drive scientific assessments in an iterative process;
- 2. LME mechanisms may form a platform for scientific assessments, capacity building and on-the-ground interventions, but these should be operated under existing regional oceans governance mechanisms wherever possible;
- 3. When a new international body is deemed necessary to implement the LME approach in a sub-geographic area of a Regional Seas programme, it should be established under its umbrella;
- 4. Although considered a flagship governance outcome of the LME approach, replication of the BCC scenario should be based on a detailed and context-specific governance gap analysis rather than being considered a generally applicable pathway;
- 5. LME mechanisms should be used primarily as catalysers of change in existing regional oceans governance mechanisms; and
- 6. To allow a clearer governance strategy to be developed, several terms and concepts should be clarified promptly.

1. Introduction

1.1. Challenges for Regional Oceans Governance

Governance can be defined as "the structures, functions, processes, and organizational traditions that have been put in place within the context of a program's authorizing environment to define and achieve objectives in an effective and transparent manner" (IEG-Worldbank 2007). With respect to an important aspect of regional oceans governance a highly interesting document is the 2012 United Nations Food and Agriculture Organization (FAO) report on governance performance of regional fishery bodies (RFBs) (FAO 2012), referring in its recommendations to current key governance challenges as transparency (e.g. regarding the rules for observers); relationships with non-contracting parties; cooperation with other international organizations and other RFBs, especially those targeting the same species; and special requirements of developing states. Although similar performance reviews for regional seas programmes and Large Marine Ecosystem (LME) mechanisms are lacking, it is clear that effective regional oceans governance is not only about what should be done, but also who should be engaged and how this could be organized within and between various (international) organizations. Cooperation between organizations is not only needed because of overlapping convention areas and/or straddling fish stocks and the interconnection between ecosystems, but also because of different responsibilities regarding a wide range of activities that take place in, on, near and above the oceans.

Oceans play a key role in the global climate and weather system, but they also accommodate uses such as fisheries, shipping, mining, bioprospecting, renewable energy production and telecommunication. In other words, the marine environment serves important functions for global food security and economic prosperity. An essential condition for sustaining both these functions, as well as the intrinsic value of the environment, is healthy and productive marine ecosystems, also resilient to external pressure for changes.

Significant damage to the oceans is caused by sea-based and land-based pollution, unsustainable exploitation of living and non-living resources, physical impacts by human activities on habitats for important and endangered species and important ecosystem services for human benefits and climate change. Examples of threats faced by the oceans are overfishing and destructive fishing practices, ocean acidification, ocean warming, marine debris, industrial, agricultural and urban run-offs, accidental oil and other chemical spills, nuclear accidents, invasive alien species from ballast water,³ among others. Overfishing is in particular a challenge, *inter alia*, because of the challenges of (at-sea) enforcement of deep-sea bottom trawl fishing (UNEP 2006; 24) far from coasts. However, coastal areas and exclusive economic zones (EEZs) also have particular challenges, such as the lack of interaction between the fisheries sector and other socio-economic sectors (as further explained in section 3.6.2).

1

_

³ UNCSD Secretariat, RIO 2012 Issues Briefs. No. 4 Oceans, pp. 3-4.

To ensure the preservation and protection of the marine and coastal environment and its biodiversity for future generations, as well as maintaining ecosystem services for the economic and social benefits of human beings, these three pillars of sustainable development need to be in balance. The concept of 'sustainable development' was introduced by the World Commission on Environment and Development (Brundtland Commission) in 1987. It was defined as "development that meets the needs of the present without compromising the ability of future generations to meet their own needs". A sustainable approach is a systems-based approach that seeks to understand the interactions which exist among the three pillars (environment, social, and economic) in an effort to better understand the consequences of our actions. Despite critical debates between actors related to each of the pillars about the apparent dominance of one of the pillars in various situations, the international community has continued to use the concept.⁵

A holistic approach to oceans management was explicitly stimulated by Agenda 21, as developed at the 1992 United Nations Conference on Environment and Development (UNCED or Rio Summit). Chapter 17 of this action plan for the 21st century observes that the marine environment, including the oceans and all seas and adjacent coastal areas, form an integrated whole. For this reason, marine and coastal area management requires an approach that is integrated in content, at the national, (sub-) regional and global levels. Such an approach requires the involvement of all sectors for efficient coordination between organizations, compatibility between policies and activities, as well as a balance of uses. 6 Since management measures are in many cases sectoral in nature, coordination is required internally as well as with the competent organizations. Chapter 17.1 further provides that international law as reflected in the provision of the United Nations Convention on the Law of the Sea (UNCLOS)⁷ provides the international basis upon which to pursue the protection and sustainable development of the marine and coastal environment and its resources. At Rio+10 in Johannesburg, 2002, the commitments to the Rio Principles and Agenda 21 were reaffirmed. The Johannesburg Plan of Implementation (JPOI) paid much attention to the three components of sustainable development (economic development, social development and environmental protection) as interdependent and mutually reinforcing pillars.⁸

At Rio+20, in Rio de Janeiro, 2012, the earlier commitments were reaffirmed again in the oceans section of the outcome document 'The Future We Want'.

⁴ Sustainable Development – concept and action, available at http://www.unece.org/oes/nutshell/2004-2005/focus_sustainable_development.html

Sustainability Primer, available at http://www.epa.gov/ncer/rfa/forms/sustainability_primer_v7.pdf
Earth Summit. Agenda 21: The United Nations Action Programme from Rio, para. 17.5(a). Available at: http://sustainabledevelopment.un.org/content/documents/Agenda21.pdf

Montego Bay, 10 December 1982. In force 16 November 1994, 1833 *United Nations Treaty Series* 396; <www.un.org/Depts/los>.

World Summit on Sustainable Development (2002), Plan of Implementation. Available at http://www.un.org/esa/sustdev/documents/WSSD_POI_PD/English/WSSD_PlanImpl.pdf

⁹ UN doc. A/CONF.216/L.1, of 19 June 2012.

1.2. Institutional Framework

States frequently participate in three different types of regional oceans governance mechanisms: Regional Seas programmes RFBs and LME mechanisms. One of the key institutional challenges is the overlap in mandates and geographical coverage of these mechanisms.

1.2.1. Regional Seas Programmes

In the early 1970s the United Nations Environment Programme (UNEP) Governing Council endorsed a regional cooperation approach to address marine pollution and in 1974 the UNEP Regional Seas Programme (RSP) was established. The UNEP RSP covers 18 marine and coastal regions worldwide. The 14 Regional Seas programmes were established under UNEP auspices. Six of them are directly administered by UNEP further to a decision by the states participating in the relevant regional seas convention or action plan. The Eight individual Regional Seas programmes are administered by other regional organizations that host and/or provide the Secretariat, including the management of the financial, budgetary and administrative services. These programmes received initial support from UNEP in setting up the relevant conventions or action plans for the respective regions. Finally, the four Regional Seas programmes were established independently and, thus, act as independent programmes. However, they are invited to participate in the global meetings of the RSPs, share experiences, are parties in twinning arrangements and exchange policy advice and support. For each of the Regional Seas programmes, an action plan serves as the basis for regional cooperation to address the issues prioritised regarding their marine and coastal environments. For some of the Regional Seas programmes, the participating states decided to adopt legally-binding instruments and framework conventions, and protocols were therefore developed to support the parties in the achievement of their common objectives. The work of UNEP RSP is coordinated by UNEP's Freshwater and Marine Ecosystems Branch in the Division of Environmental Policy Implementation, based at the Nairobi Headquarters. Regional Coordinating Units (RCUs) have been established to support the secretariat functions and the implementation of the regional seas conventions and action plans of the UNEPadministered Regional Seas programmes.

1.2.2. Regional Fishery Bodies

RFBs are regional mechanisms through which states or entities (i.e. the European Union (EU) and Chinese Taipei (Taiwan)) cooperate on the sustainable use and conservation of marine living resources (fish as well as marine mammals) and/or the development of marine capture fisheries. As will be explained in subsection 3.3.2, different types of RFBs exist due to their diverging mandates, which can be specified

Excluded are therefore regional bodies aimed exclusively at the conservation of marine species, e.g. regional bodies established in the framework of the Convention on the Conservation of Migratory Species of Wild Animals (CMS; Bonn, 23 June 1979. In force 1 November 1983, 1651 *United Nations Treaty Series* 355; www.cms.int).

geographically, in terms of species, in terms of functions (advisory or not) or a combination of these. The most important distinction is that there are RFBs with a management mandate that includes the competence to establish legally binding conservation and management measures – so-called regional fisheries management organisations (RFMOs) – and 'advisory' RFBs. For the purpose of this paper, the term RFMO also covers a so-called 'Arrangement', ¹¹ unless specifically indicated otherwise. The main differences between an RFMO's constitutive instrument and an Arrangement are that the latter does not establish an international organisation – and therefore no Secretariat – and may also be non-legally binding.

As explained in section 1.5, the geographical scope of this paper is – subject to some exceptions – confined to the marine environment. No attention will therefore be devoted to RFBs whose mandate is confined to inland waters; the acronym RFB is therefore from here onwards understood not to include such 'inland waters-RFBs'. Not excluded, however, are regional bodies whose mandate consists of sustainable use as well as conservation of marine mammals, for instance the North Atlantic Marine Mammal Commission (NAMMCO). Regional marine mammal bodies only aimed at conservation and not also at sustainable use are excluded from the scope of this paper. ¹²

Currently, there are 41 marine RFBs worldwide, 21 of which are RFMOs and 20 are advisory RFBs (3 scientific and 17 management advisory). Other RFBs are in the planning or development stage, contributing to the aim of global high seas coverage of RFBs. Some RFBs have been modernized in recent years and have updated their constitutive instruments or replaced them with new ones. However, the mandates of some RFBs are considered by the FAO as outdated, since they do not adequately address current fisheries management issues, such as impacts on non-target species and the broader marine ecosystem. ¹³

1.2.3. Large Marine Ecosystem (LME) Mechanisms

Based on the United States National Oceanic and Atmospheric Administration (NOAA)'s research and proposed approach, 64 LMEs have been identified and delimited (Sherman and Hempel 2008). Since its establishment in 1991, the Global Environment Facility (GEF) has adopted the LME concept as the marine component

See the definition in art. 1(1)(d) of the Agreement for the Implementation of the Provisions of the United Nations Convention on the Law of the Sea of 10 December 1982 relating to the Conservation and Management of Straddling Fish Stocks and Highly Migratory Fish Stocks (hereafter Fish Stocks Agreement), New York, 4 August 1995. In force 11 December 2001, 2167 *United Nations Treaty Series* 3; <www.un.org/Depts/los>), whose main conditions are consistency with international law and a purpose that falls within the scope of the Fish Stocks Agreement. This does not prevent states from establishing an Arrangement with a purpose that extends beyond the scope of the Fish Stocks Agreement, for instance because it also deals with discrete high seas fish stocks. It is this broader meaning of the term Arrangement that is adopted in this paper.

E.g. those established pursuant to the CMS, note 10 supra...

FAO (2012), The State of World Fisheries and Aquaculture 2012, p. 92. Available at: http://www.fao.org/docrep/016/i2727e/i2727e00.htm

of its International Waters focal area, with 21 LME projects involving 110 states as well as intergovernmental organizations such as UNEP, the United Nations Development Programme (UNDP), the Intergovernmental Oceanographic Commission (IOC) of UNESCO, FAO, the World Bank and regional development banks, and amounting to 3.1 billion United States dollars (Sherman 2013). LME projects aim at engaging states and partners in an ecosystem approach linking coastal zone management with the marine environment, including socio-economic aspects. In some cases, states have been invited to establish new governance bodies, such as LME commissions.¹⁴

1.3. Ecosystem Management Concepts

First, this section describes how the various concepts of ecosystem management have evolved over time. Next, the most relevant concepts for regional oceans governance will be described in more detail, respectively: ecosystem-based management (EBM), ecosystem management and the ecosystem approach to fisheries (EAF). The latter is developed exclusively by the fisheries sector, while the other two concepts have been developed and matured in various forums. The most relevant international forums with respect to regional oceans management will be mentioned, i.e. UNEP with respect to EBM, and the Conference of the Parties (COP) to the Convention on Biological Diversity (CBD), ¹⁵ the United Nations General Assembly (UNGA) and UNEP with respect to the ecosystem approach.

1.3.1. Evolving Views on Ecosystem Management

As discussed in section 1.1 of this paper, it is important that marine and coastal ecosystem services are managed sustainably in order to ensure the well-being of people as well as a good condition of the natural environment (UNEP 2011; 10). Ecosystem services are the benefits provided by ecosystems that contribute to making human life both possible and worth living, including products (such as food and water) and non-material benefits (such as recreational benefits in natural areas). The impact of an activity or process on one component in an ecosystem may have consequences on other components of the same system. As stated by UNEP (UNEP 2009; 10), the traditional approaches to environmental management according to sectors or biomes have a number of shortcomings, such as disregarding the interdependence of ecosystem services and human needs. For this reason, holistic decision-making is required for sustainable ecosystem management, preferably by participation of all relevant stakeholders.

5

http://www.lme.noaa.gov/index.php?option=com_content&view=article&id=47&Itemid=41

Convention on Biological Diversity, Nairobi, 22 May 1992. In force 29 December 1993, 1760 *United Nations Treaty Series* 143 (1993); <www.biodiv.int>.

UK National Ecosystem Assessment, available at http://uknea.unep-wcmc.org/EcosystemAssessmentConcepts/EcosystemServices/tabid/103/Default.aspx

Biomes can be defined as geographically and climatically linked natural communities (UNEP 2009; p. 10.

¹⁸ Ibid.

It has been set out by FAO (FAO 2003; 3-4) that ecosystem management derives from wildlife management, born on land, involving direct manipulation of the habitat and population as well as of human activity with a view to optimizing long-term returns to humans. Inland fisheries management has developed as an extension of such wildlife management. However, FAO argues (FAO 2003; 3-4) that the possibility of marine environment management is limited to controlling human activities, such as fisheries. The latter is also the view of many scientists with regard to EBM, which would focus on the management of human activities, rather than on the management of entire ecosystems (including human activities), as is the view of UNEP. 19

The terms EBM and the ecosystem approach are often used interchangeably in the international discourse. However, the term ecosystem-based fisheries management (EBFM), as defined by the United States National Research Council, found insufficient support at the 2001 FAO Reykjavik Conference on Responsible Fisheries in the Marine Ecosystem (2001 Reykjavik Conference). Possibly some states may have interpreted the term as giving the environmental pillar pre-eminence over the other pillars of sustainable development. Instead, a preference existed for the acronym EAF (FAO 2003; 6; UNEP 2001). EAF is a key component of marine EBM, although the latter is generally regarded to be an overarching or more comprehensive concept covering multiple sectors for common objectives (UNEP 2011; 10-12). Finally, the different ecosystem management concepts all ensue from an area-based approach. Rather than jurisdictional boundaries, the ecosystems represent the spatial scopes of the management radius. Especially regional-scale management is an important practice in ecosystem management (UNEP 2011; 10-11).

Since its establishment in 1974, UNEP's RSP has adapted itself to address the changing needs of its participating states from initially addressing pollution, monitoring and capacity building towards integrated ecosystem management. The Regional Seas programmes were therefore requested to cover a wider range of issues related to the sustainable development of marine and coastal areas. This is among other things reflected in the revised versions and new titles of some of the regional seas conventions and protocols. Moreover, rather than mere 'protection', the focus

-

Scientific Consensus Statement on Marine Ecosystem-Based Management. Prepared by scientists and policy experts to provide information about coats and oceans to U.S. policy-makers, Released on March 21, 2005, p. 6.

E.g. the 1976 Convention for the Protection of the Mediterranean Sea against Pollution (Barcelona, 16 February 1976. In force 12 February 1978, 15 *International Legal Materials* 290; www.unepmap.org) was revised in 1995 as the Convention for the Protection of the Marine Environment and the Coastal Region of the Mediterranean (Barcelona, 10 June 1995. In force 9 July 2004, www.unepmap.org); and Annex V 'On the Protection and Conservation of the Ecosystems and Biological Diversity of the Maritime Area' (Sintra, 23 September 1998. In force 30 August 2000) to the OSPAR Convention (Convention for the Protection of the Marine Environment of the North-East Atlantic, Paris, 22 September 1992. In force 25 March 1998, www.ospar.org).

also expanded to encompass 'management'. This, too, was reflected in the titles of amended conventions.²¹

A similar development is ongoing within the fisheries sector, where RFBs are moving from focusing exclusively on target species towards pursuing multiple objectives under the broader concept of EAF. For example, the International Commission on the Conservation of Atlantic Tunas (ICCAT) has a tuna mandate, but is also looking at sharks in ecological risk and stock assessments.²² However, implementation is a challenge and is only taking place in a few regions, so a lot of commitment and action will be needed in the coming decades to ensure global application.

The basic purpose of the LME approach is promoting the ecosystem approach and management through a Transboundary Diagnostic Analysis (TDA) and a Strategic Action Programme (SAP), addressing together all aspects of marine and coastal development. Basically oriented on large-scale assessment and monitoring of the marine environment, LME projects have started to encompass policy and governance issues, moving towards the establishment of permanent structures, mainly in the form of LME commissions.

1.3.1. Ecosystem-Based Management (EBM)

EBM is an approach that recognizes ecosystems as a mix of elements interacting with each other, which is especially important for the sustainable management of oceans and coasts (UNEP 2011; 10). The EBM approach is developed and applied by many actors, but notable are the UNEP's extensive 2011 guidelines 'Taking Steps toward Marine and Coastal Ecosystem-Based Management – An Introductory Guide'.

Most EBM definitions are based on the one prepared in 2005 by 70 United States scientists and policy experts. Their Scientific Consensus Statement on Marine Ecosystem-Based Management defines EBM as follows:

[A]n integrated approach to management that considers the entire ecosystem, including humans. The goal of [EBM] is to maintain an ecosystem in a healthy, productive and resilient condition so that it can provide the services humans want and need. [EBM] differs from current approaches that usually focus on a singles species, sector, activity or concern; it considers the cumulative impacts of different sectors.²³

For the purpose of this paper, however, the definition as provided by UNEP will be used:

E.g. the 1981 Abidjan Convention for Co-operation in the Protection and Development of the Marine and Coastal Environment of the West and Central African Region is since 2008 the Convention for Co-operation in the Protection, Management and Development of the Marine and Coastal Environment of the Atlantic Coast of the West, Central and Southern Africa Region.

See www.iccat.int/en/assess.htm and www.iccat.int/Documents/Meetings/Docs/SCRS/SCRS-08-138_Cortes_et_al.pdf.

²⁰⁰⁵ Scientific Consensus Statement, note 19 supra, at p.1.

In EBM, the associated human population and economic/social systems are seen as integral parts of the ecosystem. Most importantly, EBM is concerned with the processes of change within living systems and sustaining the services that healthy ecosystems produce. EBM is therefore designed and executed as an adaptive, learning-based process that applies the principles of the scientific method to the processes of management (UNEP 2006; 5).

Various characteristics of EBM are especially important to take into account. Firstly, EBM is a work in progress and should be considered a process rather than an end state. In order to deal with the complex and dynamic nature of ecosystems and the lack of full scientific knowledge of the ecosystems' functioning, it is important to apply adaptive management (UNEP 2011; 12-13 and 29). Secondly, EBM requires the identification of spatial units capturing ecosystem structure and functions. Area-based approaches and transboundary perspectives are central to EBM, since these provide more opportunities to effectively deal with many threats to the environment such as transboundary pollution (UNEP 2011; 15). It has been advised by the Norwegian Polar Institute to the Arctic Council's Sustainable Development Working Group and its Protection of the Arctic Marine Environment Working Group that the identification of management units within ecosystems should be based on ecological criteria instead of institutional boundaries or criteria, whether national or sectoral. Issues of scale can be addressed by viewing ecosystems as nested systems. Increased international cooperation in shared ecosystems could be addressed through existing regional management bodies and, as necessary, new collaborative efforts focused on individual ecosystems.²⁴

1.3.2. Ecosystem Approach

The ecosystem approach has been described by the COP to the CBD as "a strategy for the integrated management of land, water and living resources that promotes conservation and sustainable use in an equitable way". The definition used by UNEP is almost the same, but leaves out the term 'conservation' and instead includes "sustainable delivery of ecosystem services" (UNEP 2011; 13).

Regarding the ecosystem approach to ocean management, the UN General Assembly (UNGA) noted in 2006, and has reiterated since then in its annual resolutions on oceans and the law of the sea, that it should be focused on managing human activities in order to maintain and, where needed, restore ecosystem health to sustain goods and environmental services, provide social and economic benefits for food security, sustain livelihoods in support of international development goals, [...], and conserve marine biodiversity.²⁶

Norwegian Polar Institute, Best Practices in Ecosystem-Based Oceans Management in the Arctic, Report Series no. 129, April 2009, pp. 111-112. Available at: http://portal.sdwg.org/media.php?mid=1017&xwm=true

²⁵ COP Decision V/6 on Ecosystem Approach (2002), para. A (1).

UNGA Resolution 61/222 (doc. A/RES/61/222, of 16 March 2007), p. 20, para. 119(b).

Pursuant to the CBD, the ecosystem approach is a normative framework that needs to be translated into methods for further application which are tailored to the needs of specific users. 'One-size-fits-all' solutions for the ecosystem approach are neither feasible nor desirable. Therefore, CBD parties are invited to develop guidelines for the application of the ecosystem approach for specific bio-geographical regions and circumstances, where applicable, and building upon existing efforts.²⁷

Already in 2000 the 5th COP (COP-5) to the CBD adopted 12 complementary and interlinked principles of the ecosystem approach, as well as 5 operational guidelines for its application. ²⁸ It is, *inter alia*, recognized that management of natural resources calls for increased inter-sectoral communication and cooperation at a range of levels. ²⁹ Secondly, in 2008 COP-9 adopted scientific criteria for the identification of ecologically or Biologically Significant Marine Areas (EBSAs). Areas found to meet the criteria may require enhanced conservation and management measures. ³⁰ A process to identify EBSAs has been set out by COP-10. However, the CBD emphasizes that the identification of EBSAs and the selection of conservation and management measures is a matter for states and competent intergovernmental organizations, in accordance with international law, including the UNCLOS. ³¹

Within the context of UNEP, the term ecosystem approach has since several years been incorporated in its global strategy documents. For example, the UNEP Global Strategic Directions for the Regional Seas Programme 2008-2012, emphasizes the need to implement the ecosystem approach "as an overarching management framework for addressing threats to the sustainability of regional seas" (UNEP 2007). The UNEP Medium-term Strategy 2010-2013 identifies ecosystem management as one of its six cross-cutting thematic priorities.³² It is foreseen that ecosystem management will continue to be a priority in the Medium-term Strategy 2014-2017.³³

1.3.3. Ecosystem Approach to Fisheries (EAF)

The EAF is perceived by FAO (FAO 2003; 6 and 11) as the 'merger' of two related paradigms: ecosystem management and fisheries management. The latter is also known as 'target resources-oriented management' (TROM) (FAO 2003; 11). Both paradigms have different objectives, based on different perspectives, processes and institutions. However, it was considered by FAO (FAO 2003; 73) that the EAF "is not a departure from the past fisheries management paradigms; it is, rather, a new phase in a process of continuous evolution".

30 COP Decision IX/20 (2008), pp. 1 and 7-12.

²⁷ COP Decision IX/7 (2008), para. 2(f).

²⁸ COP Decision V/6, note 25 supra, at para. A (1).

²⁹ *Ibid.*, para. 12.

See COP Decision X/29 (2010), para. 26.

UNEP (date unknown), UNEP Medium-term Strategy 2010-2013: Environment for Development, UNEP/GCSS.X/8, pp. 9, 11 and 27. Available at: http://www.unep.org/PDF/FinalMTSGCSS-X-8.pdf

http://uncsd.iisd.org/news/unep-preparing-draft-medium-term-strategy/

Although the FAO Code of Conduct for Responsible Fisheries (CCRF),³⁴ a voluntary framework to increase the sustainable contribution of fisheries to development, does not mention the EAF, it does cover most of its components. At the 2001 Reykjavik Conference a major step was taken by trying to identify means by which ecosystem considerations could be included in capture fisheries management. One of the key provisions in the Reykjavik Declaration on Responsible Fisheries in the Marine Ecosystem is the following:

It is important to strengthen, improve, and where appropriate establish, regional and international fisheries management organizations and incorporate in their work ecosystem considerations and improve cooperation between those bodies and regional bodies in charge of managing and conserving the marine environment.³⁵

As can be noticed, much emphasis is put on the institutional aspect which needs strengthening and improvement for successfully incorporating ecosystem considerations in fisheries management.

EAF was included in the framework of the CCRF by means of Technical Guidelines adopted in 2003, and defined as follows:

an ecosystem approach to fisheries (EAF) strives to balance diverse societal objectives, by taking into account the knowledge and uncertainties about biotic, abiotic and human components of ecosystems and their interactions and applying an integrated approach to fisheries within ecologically meaningful boundaries (FAO 2003; 14).

The term 'approach' indicates, according to FAO, that the EAF is a way of taking ecosystem considerations into more conventional fisheries management, or "the spirit in which the [FAO CCRF] ought to be implemented" (FAO 2003; 6). It was emphasized by FAO that the existing management controls and measures used to regulate fishing mortality will retain their importance, but these will need to be considered in a broader context and include objectives as minimizing or avoiding impacts of fishing on non-target species (FAO 2003; 29).

Additional papers which elaborated on the EAF include: Putting into Practice the Ecosystem Approach to Fisheries (2005);³⁶ Best Practices in Ecosystem Modelling for Informing an Ecosystem Approach to Fisheries (2008);³⁷ The Human Dimension of the Ecosystem Approach to Fisheries (2009);³⁸ and Marine Protected Areas and Fisheries (2011).³⁹

Code of Conduct for Responsible Fisheries. Adopted by the Twenty-eight Session of the FAO Conference, Rome, 31 October 1995, <www.fao.org/fishery/code/en>.

Available at: http://www.fao.org/docrep/meeting/004/Y2211e.htm

Available at: ftp://ftp.fao.org/docrep/fao/008/a0191e/a0191e00.pdf

Available at http://www.fao.org/docrep/011/i0151e/i0151e00.htm

Available at http://www.fao.org/docrep/010/i0163e/i0163e00.htm

Available at: http://www.fao.org/docrep/015/i2090e/i2090e.pdf

Some RFBs already have chosen to orient their management mandate towards EAF. However, in general EAF is still an evolving practice and the pace to incorporate components of EAF varies per region and RFB. Challenges for the implementation of EAF include the reduction of fragmentation in policies, sectors, institutions and sciences; institutionalization of the implementation process; and simplification of regulatory frameworks (CBD 2007; 12-16). It has been emphasized by FAO that EAF does not replace or diminish the need to control fish mortality on target and bycatch species, nor the need to control fishing capacity (FAO 2003; 26).

1.4. Objectives

The review of existing regional oceans governance mechanisms in this paper is intended to assist states and other stakeholders that participate in existing mechanisms, as well as those that consider participating, by clarifying the key distinctions between the mandates and scope of these mechanisms, and highlighting the successes and challenges of existing mechanisms and cooperation between them. Furthermore, options are identified for strengthening existing mechanisms and cooperation between them, as well as for the creation of new regional oceans governance mechanisms, with particular reference to the ecosystem approach.

1.5. Geographical Scope

As this paper deals with regional oceans governance, its geographical scope is primarily limited to the marine environment, which comprises the salt water environment – both the water column and the seabed and subsoil – in the various coastal state maritime zones and areas beyond national jurisdiction (ABNJ) (see section 2.2). Also included, however, are regional oceans governance mechanisms whose geographical mandate covers inland waters and land territory (e.g. catchment areas), but whose main focus is the protection and preservation of the marine environment, the conservation of marine biodiversity and/or EBM.

1.6. Structure

This first Chapter addressed shortly the challenges for regional oceans governance and the institutional framework with respect to RSPs, RFBs and LME mechanisms. Both the challenges and institutional framework will be further elaborated upon in respectively Chapters 4 and 3. Moreover, Chapter 1 described the various ecosystem-based concepts which have been discussed and promoted by countries and are guiding the action of relevant organisations. Chapter 2 of this paper provides an overview of the global framework for the law of the sea. The key instruments, institutions and developments at the global level are described, as well as the obligations under the law of the sea related to regional cooperation. Chapter 3 analyses existing regional oceans governance mechanisms, drawing from the two Annexes that provide an overview of Regional Seas programmes and RFBs, including information on their legal basis, institutional frameworks and financial arrangements. The first focus of chapter 3 is on the instruments and bodies of the various Regional Seas programmes,

RFBs and LME mechanisms. Then, attention is paid to cooperation and coordination between regional oceans governance mechanisms. The Chapter finishes with an overarching and comparative analysis, including an identification of the successes and challenges of existing mechanisms and cooperation activities. Chapter 4 is dedicated to two case-studies, namely the Wider East Asia Region and the West, Central and South Africa Region. An attention is paid to, inters *alia*, the mandates, institutional arrangements, cooperation mechanisms, financial arrangements and best practices of effective governance pursuing the ecosystem approach. Chapter 5 offers a rationale and options for new regional oceans governance mechanisms or possible adjustments to the existing ones. In developing these options, various considerations are taken into account, such as avoiding duplication and overlap, enhancing coherence and efficiency, and incorporating the ecosystem approach.

2. The Global Framework for the Law of the Sea

2.1. UNCLOS and its Implementing Agreements

The UNCLOS and its two Implementing Agreements – the Part XI Deep-Sea Mining Agreement⁴⁰ and the Fish Stocks Agreement⁴¹ – set out the legal framework within which all activities in the oceans and seas must be carried out and, as recalled by the UNGA, is of strategic importance as the basis for national, regional and global action and cooperation in the marine sector. At the time of writing, there were 166 parties to the UNCLOS, including the EU.

The UNCLOS establishes a delicate balance between the rights and duties of states in the various maritime zones as well as between the need for economic and social development through the use of the oceans and their resources and the need to protect and preserve the marine environment, and conserve and manage those resources. From that perspective, it can be considered to embody the concept of sustainable development.

The UNCLOS, which divides the oceans into a number of maritime zones where states have different rights and obligations, includes provisions on: navigation; conservation and management of marine living resources; exploration and exploitation of mineral resources in the Area; the protection and preservation of the marine environment; marine scientific research, transfer of marine technology; and dispute settlement mechanisms.

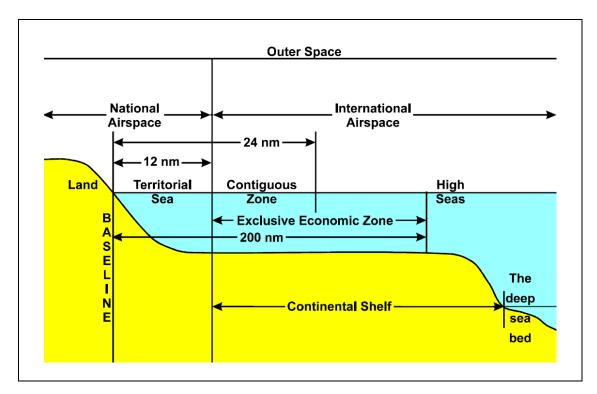
2.2. Maritime Zones and Their Regime

Seaward from the baselines, the zones under national sovereignty or jurisdiction are: the territorial sea (up to 12 nautical miles (nm)); the contiguous zone (up to 24 nm); the EEZ (up to 200 nm); and the continental shelf (up to 200 nm but which can extend further up to 350 nm or 100 nm from the 2,500-metre isobaths, subject to a number of conditions as set out in article 76 of the UNCLOS). The zones beyond areas of national jurisdiction are the high seas and the Area (see Figure 2.1 below).

Agreement relating to the Implementation of Part XI of the United Nations Convention on the Law of the Sea of 10 December 1982, New York, 28 July 1994. In force 28 July 1996, 1836 *United Nations Treaty Series* 42 (1994); www.un.org/Depts/los>.

See note 11 supra.

Figure 2.1: Maritime Zones



The sovereignty of a coastal state extends beyond its land territory and internal waters and, in the case of an archipelagic state, its archipelagic waters, to the territorial sea. This sovereignty extends to the seabed and subsoil.

In the contiguous zone, the coastal state may exercise control for preventing and punishing infringement of its laws and regulations concerning customs, fiscal, immigration or sanitary matters within its territory or territorial sea, as well as removal of archaeological and historical objects found at sea.

In the EEZ, the coastal state has: (a) sovereign rights for the purpose of exploring and exploiting, conserving and managing the natural resources, whether living or non-living, of the waters superjacent to the seabed and of the seabed and its subsoil, and with regard to other activities for the economic exploitation and exploration of this zone, such as the production of energy from the water, currents and winds; (b) jurisdiction with regard to the establishment and use of artificial islands, installations and structures, marine scientific research and the protection and preservation of the marine environment; and (c) other rights and duties provided for in the UNCLOS. It must be pointed out that a number of coastal states have chosen not to establish an EEZ and instead, some of them claim, or continue to claim, exclusive fishery zones or ecological protection zones, although the UNCLOS does not provide for such zones.

Coastal states exercise over the continental shelf, which comprises the seabed and subsoil of the submarine areas that extend beyond its territorial sea, sovereign rights

for the purpose of exploring it and exploiting its natural resources. Such rights do not depend on occupation, effective or notional, or on any express proclamation. The natural resources consist of mineral and other non-living resources of the seabed and subsoil, together with living organisms belonging to sedentary species. Such species are defined as organisms which, at the harvestable stage, either are immobile on or under the seabed or are unable to move except in constant physical contact with the seabed or the subsoil.

The high seas are governed by the regime of the freedom of the high seas, which contains for all states the freedom of navigation; freedom of overflight; freedom to lay submarine cables and pipelines, subject to Part VI of the UNCLOS; freedom to construct artificial islands and other installations permitted under international law, subject to Part VI of the UNCLOS; freedom of fishing, subject to the conditions laid down in section 2 of Part VII of the UNCLOS on the conservation and management of the living resources of the high seas; and freedom of scientific research, subject to Parts VI and XIII of the UNCLOS. The Area and its resources have the status of common heritage of mankind and are subject to the regime laid down in Part XI of the UNCLOS and in the Part XI Deep-Sea Mining Agreement.

2.3. Relevant Global Instruments and Bodies

2.3.1. Introduction

The UNCLOS serves as a unifying framework for a growing number of more detailed international instruments on marine environmental protection and the utilization, conservation and management of marine resources, which implement or further develop its general provisions. Global instruments include the International Convention for the Prevention of Pollution from Ships (MARPOL), ⁴² the Convention on the Prevention of Marine Pollution by Dumping of Wastes and Other Matter (London Convention) ⁴³ and its Protocol, ⁴⁴ the CBD and its Cartagena and Nagoya Protocols, ⁴⁵ the Global Programme of Action for the Protection of the Marine

International Convention for the Prevention of Pollution from Ships, London, 2 November 1973, as modified by the 1978 Protocol (London, 1 June 1978) and the 1997 Protocol (London, 26 September 1997) and as regularly amended. Entry into force varies for each Annex. At the time of writing Annexes I-VI were all in force.

Convention on the Prevention of Marine Pollution by Dumping of Wastes and Other Matter, London, Mexico City, Moscow, Washington D.C., 29 December 1972. In force 30 August 1975, 11 *International Legal Materials* 1294 (1972); as amended; consolidated version available at <www.imo.org>.

⁴⁴ 1996 Protocol, London, 7 November 1996. In force 24 March 2006, *Law of the Sea Bulletin* No. 34 (1997), p. 71; as amended in 2006, consolidated version at <www.imo.org>.

Cartagena Protocol on Biosafety to the Convention on Biological Diversity (Montreal, 29 January 2000. In force 11 September 2003; 2226 *United Nations Treaty Series* 208 (257) (2005); <www.biodiv.int>); Protocol on Access to Genetic Resources and the Fair and Equitable Sharing of Benefits Arising from their Utilization (Nagoya, 29 October 2010. Not in force; Doc. UNEP/CBD/COP/DEC/X/1, of 29 October 2010; <www.biodiv.int>).

Environment from Land-based Activities (GPA),⁴⁶ as well as the FAO's Compliance Agreement,⁴⁷ its CCRF, and several of its International Plans of Action.

Both the UNCLOS and its Implementing Agreements acknowledge the competence of pre-existing global or regional instruments and bodies impose obligations on states to cooperate and agree on regulations through them. While pre-existing international bodies are occasionally mentioned by name, ⁴⁸ it is more common for the UNCLOS to use non-specific references to 'competent' international organisations. This method acknowledges not only that more than one pre-existing international body may have competence in certain scenarios, but also that the mandates of international bodies may develop over time, and that new international bodies may be established.⁴⁹

Parties to the UNCLOS can be bound to the regulations adopted by these competent international organisations by so-called 'rules of reference' included in the UNCLOS. As regards vessel-source pollution, for instance, flag states are required to adopt laws and regulations that have "at least the same effect as that of generally accepted international rules and standards established through the competent international organization or general diplomatic conference". The primary competent international organisation is in this case the International Maritime Organization (IMO)⁵¹ and 'generally accepted international rules and standards' (GAIRAS) are at any rate those laid down in legally binding IMO instruments that have entered into force (Molenaar 1998; 140-167). Rules of reference relating to fisheries (for other than marine mammals) are intended to refer primarily to FAO and RFBs.⁵² The United Nations Environment Programme (UNEP) is also regarded as a competent international organisation for a number of relevant provisions in the UNCLOS.⁵³

The UNGA is the global institution with the competence to undertake an annual consideration and review of developments relating to ocean affairs and the law of the sea (UNGA resolution 68/70). It has established processes to address specific issues. For example, since 2011, the Working Group established in 2004 by the UNGA to study the conservation and sustainable use of marine biological diversity in areas beyond national jurisdiction has embarked on a process to ensure that the legal framework effectively addresses the issue, including through the implementation of

Washington D.C., 3 November 1995. Doc. UNEP (OCA)/LBA/IG.2/7, of 5 December 1995; <www.gpa.unep.org>.

Agreement to Promote Compliance with International Conservation and Management Measures by Fishing Vessels on the High Seas, Rome, 24 November 1993. In force 24 April 2003, 33 *International Legal Materials* 969 (1994); <www.fao.org/legal>.

⁴⁸ E.g. the International Civil Aviation Organization (ICAO) in art. 39(3) (a) of the UNCLOS.

See the study "Competent or relevant international organizations" under the United Nations Convention on the Law of the Sea", *Law of the Sea Bulletin* No. 31 (1996), pp. 79-96.

⁵⁰ Art. 211(2) of the UNCLOS.

See the 1996 Study, note 49, at p. 87. See also IMO doc. LEG/MISC.7, of 19 January 2012, "Implications of the United Nations Convention on the Law of the Sea for the International Maritime Organization".

See, *inter alia*, art. 61(3) of the UNCLOS and the 1996 Study note 49.

⁵³ See the 1996 Study, note 49.

existing instruments and the possible development of an international instrument under the UNCLOS. In light of the commitment made in Rio+20 to address, on an urgent basis, the issue of the conservation and sustainable use of marine biological diversity of areas beyond national jurisdiction, including by taking a decision on the development of an international instrument under the UNCLOS, the UNGA, in resolution 68/70, mandated the Working Group to provide it with recommendations on the scope, parameters and feasibility of an international instrument under the UNCLOS.

2.3.2. The Global Legal and Policy Regime for the Protection and Preservation of the Marine Environment

Part XII of the UNCLOS is the cornerstone in the global legal regime for the protection and preservation of the marine environment (see above), and provides that states have the sovereign right to exploit their natural resources pursuant to their policies and in accordance with their duty to protect and preserve the marine environment.

Before dealing with relevant obligations on regional cooperation and implementation in the UNCLOS, a concise overview is given of the main global instruments relating to the different sources of marine pollution distinguished in Sections 5 and 6 of Part XII, namely;

- (a) Land-based pollution: Substantive rules specifically aimed at the marine environment are laid down in UNEP's non-legally binding GPA. More general instruments on land-based pollution include the global Watercourses Convention⁵⁴ (not yet in force) and the Stockholm Convention on Persistent Organic Pollutants (POPs Convention)⁵⁵;
- (b) Pollution from seabed activities in areas under national jurisdiction: There are no legally binding or non-legally binding (intergovernmental) instruments on pollution from seabed activities in areas under national jurisdiction at the global level.
- (c) Pollution from activities in the Area: The only global instrument in existence is the ISA's Mining Code; ⁵⁶
- (d) Pollution by dumping: Only one global instrument exists, namely the London Convention as modified by its Protocol;

Convention on the Non-Navigational Uses of International Watercourses, New York, 21 May 1997. Not in force; doc. UNGA Res. 51/229 (1997).

Convention on Persistent Organic Pollutants, Stockholm, 22 May 2001. In force 17 May 2004; text at <chm.pops.int>.

Available at <www.isa.org.jm>.

- (e) Vessel-source pollution: Regulatory activity predominantly takes place at the global level within IMO. Relevant instruments include the MARPOL, the Anti-fouling Convention,⁵⁷ the International Convention on Oil Pollution Preparedness, Response and Cooperation (OPRC),⁵⁸ the Ship Recycling Convention,⁵⁹ the various instruments on liability and compensation for pollution damage, and the various standards that can be made applicable in specific areas, such as Special Areas under various Annexes of MARPOL and the Associated Protective Measures applicable within Particularly Sensitive Sea Areas (PSSAs); and
- (f) Pollution from or through the atmosphere: As regards activities at sea, reference can be made to the global regulation of incineration at sea by the London Convention as modified by its 1996 Protocol, and the regulation of vessel-source air pollution through Annex VI to MARPOL. As regards activities on land, reference can be made to the United Nations Framework Convention on Climate Change (UNFCCC)⁶⁰ and its 1997 Kyoto Protocol,⁶¹ and, on ozone, the Vienna Convention⁶² and its Montreal Protocol⁶³.

Issue-specific instruments that are difficult to group under these sources of marine pollution, but which are relevant for regional implementation, include the Basel Convention.⁶⁴

2.3.3. The Global Legal and Policy Regime for Fisheries

The global instruments on marine capture fisheries have primarily been developed under the auspices of the UNGA and FAO. The only other global instrument is the stand-alone International Convention for the Regulation of Whaling (ICRW),⁶⁵ which is aimed at the conservation and management of large whales. The International

7

International Convention on the Control of Harmful Anti-fouling Systems on Ships, London, 5 October 2001. In force 17 September 2008, IMO Doc. AFS/CONF/26, of 18 October 2001.

International Convention on Oil Pollution Preparedness, Response and Cooperation, London, 30 November 1990. In force 13 May 1995, 1891 *United Nations Treaty Series* 77 (1995).

Hong Kong International Convention for the Safe and Environmentally Sound Recycling of Ships, Hong Kong, 15 May 2009. Not in force, IMO doc. SR/CONF/14, of 19 May 2009.

United Nations Framework Convention on Climate Change, New York, 9 May 1992. In force 21 March 1994, 1771 *United Nations Treaty Series* 107; <unfccc.int>.

Kyoto Protocol, Kyoto, 11 December 1997. In force 16 February 2005, 2303 *United Nations Treaty Series* 214 (2005); <unfccc.int>.

⁶² Convention for the Protection of the Ozone Layer, Vienna, 22 March 1985. In force 22 September 1988, 1513 *United Nations Treaty Series* 324 (1988); <www.unep.org/ozone>.

Protocol on Substances that Deplete the Ozone Layer, Montreal, 16 September 1987. In force 1 January 1989, as amended. Consolidated version available at <www.unep.org/ozone>.

Convention on the Control of Transboundary Movements of Hazardous Wastes and Their Disposal, Basel, 22 March 1989. In force 5 May 1992, 28 *International Legal Materials* 657 (1989); <www.basel.int>.

International Convention for the Regulation of Whaling, Washington D.C., 2 December 1946. In force 10 November 1948, 161 *United Nations Treaty Series* 72; <www.iwcoffice.org>.

Whaling Commission (IWC) established by it has for that purpose adopted a moratorium on commercial whaling, which is currently in force.

In addition to the UNCLOS and the Fish Stocks Agreement, the contributions by the UNGA to international fisheries law consist of relevant UNGA Resolutions. By means of the latter, the UNGA has, among other things, contributed to the phase-out of large-scale pelagic driftnet fishing and imposed innovative restrictions on bottom-fisheries on the high seas. ⁶⁶ Both initiatives were predominantly aimed at the conservation of non-target species and vulnerable marine ecosystems (VMEs).

The UNCLOS provides the overarching international legal framework for the conservation and management of marine living resources. In terms of the sovereign right of coastal states to explore and exploit their natural resources, and in particular the living resources in the EEZ, the UNCLOS provides that the coastal state has the obligation to ensure that living resources, including fishery resources, are not endangered by overexploitation, taking into account the best scientific evidence available to it, with a view to promoting the optimum utilization of such resources. To this end, the coastal state is entitled to enforce its fisheries laws and regulations in the EEZ against foreign fishing vessels, by taking such measures as boarding and inspection, arrest and judicial proceedings, to ensure compliance with its laws and regulations. Conservation measures are to be aimed at maintaining or restoring populations of harvested species at levels which can produce the maximum sustainable yield, as qualified by relevant environmental and economic factors.

The Fish Stocks Agreement aims at implementing the relevant provisions of the UNCLOS by setting out a more detailed legal framework for the conservation and management of straddling fish stocks and highly migratory fish stocks. The Agreement stipulates that its general principles, as well as the application of the precautionary approach and its provisions on compatibility of conservation and management measures also apply within areas under national jurisdiction. The Agreement gives full consideration to the special requirements of developing states in respect of the conservation and management of straddling fish stocks and highly migratory fish stocks. The Fish Stocks Agreement and other FAO instruments are implemented through fisheries regulations carried out by states individually or collectively, including through RFBs (see section 3.3).

Under the UNCLOS, responsibility for ensuring the long-term sustainability of living resources in the waters of the EEZ rests with the coastal state. Pursuant to the rights and obligations set out in Part V of the Convention, the coastal state is obligated to determine the total allowable catch (TAC) of the living resources in its EEZ (article 61), and its capacity to harvest those resources (article 62).

When a coastal state does not have the capacity to harvest the entire TAC of the living resources of its EEZ, it is required to give other states access to the surplus of the

_

⁶⁶ See e.g. UNGA Res. 46/215 (1991) and UNGA Res. 61/105 (2006), paras 80-89.

allowable catch, through agreements or other arrangements, having particular regard to the right of land-locked states (article 69) and the right of geographically disadvantaged states (article 70), especially in relation to developing states (article 62). In giving access to other states to its EEZ, the coastal state must take into account all relevant factors, including the significance of the living resources of the area to its economy and other national interests (article 62(3)).

Nationals of other states who fish in the EEZ are required to comply with the conservation measures established in the laws and regulations of the coastal state, which must be consistent with the Convention (article 62(4)). These laws and regulations shall be consistent with the UNCLOS and may relate, *inter alia*, to regulating seasons and areas of fishing, the types, sizes and amount of gear, and the types, sizes and number of fishing vessels that may be used. In exercising its sovereign rights to explore, exploit, conserve and manage the living resources in the EEZ, the coastal state may take such measures, including boarding, inspection, arrest and judicial proceedings, as may be necessary to ensure compliance with these laws and regulations (article 73).

The UNCLOS also requires states to take, or cooperate with other states in taking, measures for their respective nationals as may be necessary for the conservation of the living resources of the high seas (article 117) and to cooperate with each other in the conservation and management of living resources in the high seas (article 118). Obligations to cooperate on transboundary fish stocks are also contained in other provisions of the UNCLOS, *inter alia*, in articles 63-64 and 66-67. Many RFBs have been established pursuant to these provisions. Table 2.1 below sets out the different categories of fish stocks that are distinguished in international fisheries law.

Table 2.1: Categories of fish stocks

Category	Definition
Discrete inshore stocks	Occur exclusively in the maritime zones (or inland
	waters) of one single state
Joint (shared) stocks	Occur within the maritime zones (or inland waters) of
	two or more coastal states, but not on the high seas
Straddling stocks	Occur within the maritime zones of one or more coastal
	states and on the high seas
Highly migratory stocks	The fish species listed in Annex I to the UNCLOS (e.g.
	tuna)
Anadromous stocks	Spawn in rivers but otherwise occur mostly at sea (e.g.
	salmon)
Catadromous stocks	Spend greater part of life cycle in inland waters but
	spawn at sea (e.g. eels)
Discrete high seas stocks	Occur exclusively on the high seas

As regards marine mammals, article 65 of the UNCLOS stipulates the following:

[...] States shall cooperate with a view to the conservation of marine mammals and in the case of cetaceans shall in particular work through the appropriate international organizations for their conservation, management and study.

Article 65 contains a number of intricacies, but the main point of relevance here is that while it does not require cooperation to be at the regional level, it also does not prohibit it, not even in the case of cetaceans. Even though the global IWC was established several decades prior to the adoption of the UNCLOS, article 65 does not stipulate that "appropriate international organizations" have to be global organisations, and the use of the plural indicates that other organisations than the IWC may have competence as well. Consequently, not only the NAMMCO but also the COPs of the Convention on International Trade in Endangered Species of Wild Fauna and Flora (CITES), ⁶⁷ and the Convention on the Conservation of Migratory Species of Wild Animals (CMS) are relevant under article 65.

The Fish Stocks Agreement only applies to straddling and highly migratory fish stocks. The conservation and management of such stocks must be based on the precautionary approach and the best scientific evidence available. The Agreement also elaborates on the fundamental principle established in the Convention that states should cooperate in taking the measures necessary for the conservation of these resources. Under the Fish Stocks Agreement, RFMOs are the primary vehicles for cooperation between coastal states and high seas fishing states in the conservation and management of straddling fish stocks and highly migratory fish stocks.

The Fish Stocks Agreement also incorporated new principles, norms and rules that constitute a progressive development of the relevant provisions of the Convention and are aimed at addressing new challenges affecting high seas fisheries. Conservation and management measures that are adopted for areas under national jurisdiction and established in the high seas are required to be compatible. In addition, mechanisms are provided for the compliance and enforcement of measures on the high seas. The Fish Stocks Agreement further recognizes the special requirements of developing states, including in the development of their own fisheries and in their participation in high seas fisheries for straddling and highly migratory fish stocks.

The FAO – especially through its Committee on Fisheries (COFI) – has adopted a wide range of fisheries instruments, both legally binding and non-legally binding. The two legally binding instruments are the Compliance Agreement and the Port State Measures Agreement. The Compliance Agreement addresses the problem of reflagging and the need for flag state responsibility. The Port State Measures Agreement – which is not yet in force – establishes global minimum standards for

-

Convention on International Trade in Endangered Species of Wild Fauna and Flora, Washington, D.C., 3 March 1973. In force 1 July 1975, 993 *United Nations Treaty Series* 243; <www.cites.org>.

Agreement on Port State Measures to Prevent, Deter and Eliminate Illegal, Unreported and Unregulated Fishing, Rome, 22 November 2009. Not in force; <www.fao.org/Legal>.

measures taken by port states in order to combat illegal, unreported and unregulated (IUU) fishing.

Prominent among FAO's non-legally binding instruments is the CCRF, which complements the UNCLOS, the Compliance Agreement and the Fish Stocks Agreement with more practical guidance on a broad range of fisheries management issues, including aquaculture development. The CCRF is complemented by a large number of Technical Guidelines for Responsible Fisheries, ⁶⁹ the Guidelines to Reduce Sea Turtle Mortality in Fishing Operations (2009) and four International Plans of Action (IPOAs), namely on reducing incidental catch of seabirds in longline fisheries (1999), on management of fishing capacity (1999), on management and conservation of sharks (1999) and on IUU fishing (2001).

Other key non-legally binding FAO fisheries instruments include the International Guidelines for the Ecolabelling of Fish and Fishery Products from Marine Capture Fisheries (2005), the International Guidelines on Deep-sea Fisheries in the High Seas (2008), the Recommendations on a Global Record of Fishing Vessels (2010), the International Guidelines on Bycatch Management and Reduction of Discards (2010), the Voluntary Guidelines for Flag State Performance (2013) and the Voluntary Guidelines for Securing Sustainable Small-scale Fisheries in the Context of Food Security and Poverty Eradication (2014).

2.3.4. The Global Legal and Policy Regime for the Conservation of Marine Biodiversity

The provisions in the UNCLOS – and its Implementing Agreements – relating to the protection and preservation of the marine environment and fisheries are complemented by a large number of global instruments and bodies aimed at the conservation of marine biodiversity in general, the conservation of specific marine species and habitats, and addressing specific threats to marine biodiversity.

The CBD and its Cartagena and Nagoya Protocols are the principal global instruments on the conservation of biodiversity in general. Article 22(2) of the CBD specifies that its Parties shall implement it with respect to the marine environment consistently with the rights and obligations of states under the law of the sea. Article 4 stipulates that the CBD is fully applicable to coastal state maritime zones, but beyond these zones only the CBD provisions on processes and activities carried out under the jurisdiction or control of states are applicable.

Conservation of biodiversity is one of the three objectives laid down in article 1 of the CBD, and is to be pursued in several ways, for instance by cooperation, identification and monitoring, *in-situ* and *ex-situ* conservation, and EIAs.⁷⁰ While article 5 on cooperation does not explicitly refer to the regional level, the 2010 Strategic Plan for

Available at <www.fao.org/fishery/code/en>. Noteworthy is Supplement 2 to the Technical Guidelines on 'Fisheries management', entitled 'The ecosystem approach to fisheries' (2003).

⁷⁰ Arts 5, 7-9 and 14 of the CBD.

Biodiversity 2011-2020 and the Aichi Biodiversity Targets – adopted by the CBD's COP in 2010⁷¹ and endorsed at Rio+20⁷² – repeatedly highlight the need for regional implementation, targets and strategies. The Cartagena Protocol seeks to protect biological diversity from the potential risks posed by living modified organisms (LMOs) resulting from modern biotechnology. The Nagoya Protocol aims to provide a legally-binding framework to implement the provisions of the CBD on access to genetic resources and the fair and equitable use of benefits arising thereof.

As a framework convention, the CBD requires implementation efforts to tailor it to concrete issues and to set priorities. For this purpose, the COP – assisted among others by its Subsidiary Body on Scientific, Technical and Technological Advice (SBSTTA) – has so far adopted seven Thematic Programmes as well as 19 Cross-Cutting Issues, ⁷³ which are integrated into the Thematic Programmes. Progress within these is consolidated by means of the Decisions adopted by COPs. One Thematic Programme – namely 'Marine and Coastal Biodiversity' – is of particular relevance for this paper and most, if not all, Cross-Cutting Issues as well. One of these is 'Protected Areas' and has, among other things, culminated in the CBD's work towards the identification of ecologically or biologically significant marine areas (EBSAs).

As regards the conservation of specific species and habitats, the main global instruments are the CITES,⁷⁴ the CMS, the Ramsar Convention⁷⁵ (wetlands) and the World Heritage Convention⁷⁶. International trade in species listed in the three Appendices to the CITES is subject to different restrictions. Parties to the CMS are required to conserve species listed in the two Appendices, and must take various measures for that purpose, including with respect to the species' habitats. Article IV of the CMS requires 'Range States' to conclude regional agreements for "migratory species which have an unfavourable conservation status" and are listed in Appendix II. The COPs of the CITES frequently highlight the need for regional cooperation and have also actively stimulated range states to cooperate on specific species, for instance sturgeons and paddlefish (*Acipenseriformes* spp.) and Queen conch (*Strombus gigas*). Both the Ramsar Convention and the World Heritage Convention impose obligations with respect to the conservation and use of designated areas.

⁷¹ COP Decision X/2 (2010).

⁷² 'The Future We Want', note 9 supra, at para. 198.

Tisted at <www.cbd.int>.

Convention on International Trade in Endangered Species of Wild Fauna and Flora, Washington, D.C., 3 March 1973. In force 1 July 1975, 993 *United Nations Treaty Series* 243; <www.cites.org>.

Convention on Wetlands of International Importance especially as Waterfowl Habitat, Ramsar, 2 February 1971. In force 21 December 1975, as amended. Consolidated text available at <www.ramsar.org>.

Convention concerning the Protection of the World Cultural and Natural Heritage, Paris, 16 November 1972. In force 17 December 1975; 11 International Legal Materials 1972; www.unesco.org.

See, *inter alia*, Objective 1.6 of the CITES Strategic Vision: 2008-2020 (adopted by Resolution Conf. 16.3 (2013)); Resolution 12.7 (Rev. COP16) on 'Conservation of and trade in sturgeons and

Finally, as regards specific threats to marine biodiversity, mention should be made of various global instruments relating to the intentional or accidental introduction of alien species. In addition to article 196(1) of the UNCLOS – briefly mentioned in subsection 2.3.2 – article 8(h) of the CBD requires parties to "prevent the introduction of, control or eradicate those alien species which threaten ecosystems, habitats or species". Invasive alien species is one of the Cross-Cutting Issues under the CBD and has culminated in a number of COP Decisions. Several sectoral efforts exist as well, such as FAO's Technical Guidelines on the 'Precautionary approach to capture fisheries and species introductions' (1996) and the International Council for the Exploration of the Sea (ICES) Code of Practice on the Introductions and Transfers of Marine Organisms (2005). As regards international shipping, the IMO's 2004 Ballast Water Management Convention (not yet in force) is aimed at minimizing the transfer of harmful aquatic organisms and pathogens by means of regulating the exchange or treatment of ballast water and sediments.

2.3.5. The Global Legal and Policy Regime for Ecosystem-Based Management

Neither the UNCLOS nor any other global instrument contains a legally binding obligation to pursue EBM. There are also no indications that such an obligation is currently part of customary international law. Non-legally binding commitments to pursue EBM have nevertheless been agreed by various global bodies and conferences, including the UNGA, the COP to the CBD, UNEP and Rio+20 (see section 1.3). In many instances, these commitments are complemented by specific guidance on implementation.

The institutional component relevant to EBM at the global level is currently very weak. While the substantive mandates of the UNGA and the COP to the CBD are sufficiently broad, they are not empowered to impose legally binding obligations on states.

paddlefish', whose predecessor triggered the establishment of the Commission on Aquatic Bioresources of the Caspian Sea in 1992; and COP Decisions 16.141-16.146 on Queen conch.

E.g. Decision VI/23 (2002), whose Annex contains the 'Guiding Principles for the Prevention, Introduction and Mitigation of Impacts of Alien Species that Threaten Ecosystems, Habitats or Species'.

International Convention for the Control and Management of Ships' Ballast Water and Sediments, London, 13 February 2004. Not in force, IMO Doc. BWM/CONF/36, of 16 February 2004.

3. Regional Oceans Governance Mechanisms

3.1. Introduction

The intention of this Chapter is to analyse relevant existing regional oceans governance mechanisms. This analysis is a synthesis that builds on the Annexes – which contain detailed information on these mechanisms – as well as on the case-studies in Chapter 4. The reference to 'bodies' in this Chapter is intended to comprise institutional and financial mechanisms or arrangements. Sections 3.2, 3.3 and 3.4 respectively provide detailed overviews of the Regional Seas programmes, the RFBs and the LME mechanisms. Section 3.5 investigates cooperation and coordination between all three regional oceans governance mechanisms. Section 3.6 provides an overarching and comparative analysis.

3.2. Regional Seas Instruments and Bodies

3.2.1. Introduction

Held in Stockholm in June 1972, the United Nations Conference on the Human Environment led to the creation of UNEP "to serve as a focal point for environmental action and coordination within the United Nations system". At its first session, UNEP made the oceans a priority action area. Its RSP was then initiated in 1974, as an action-oriented programme having concern not only for the consequences but also for the causes of environmental degradation and encompassing a comprehensive approach to combating environmental problems through the management of marine and coastal areas" (UNEP 1982). As of today, almost 150 states across 18 regions participate in the RSP.

3.2.2. Types of Regional Seas programmes

There are different types of the Regional Seas programmes (see Table 3.1 and Annex 1). Some are directly administered by UNEP which serves as a secretariat: that is the case in the East Asian Seas, Mediterranean, North-West Pacific, Western, Central and Southern Africa, Western Indian Ocean, and Wider Caribbean regions⁸³. Others were developed independently but are associated with the UNEP RSP. In one way or another, some of their regional activities are linked to the global RSP, which in turn

-

UNGA, Resolution 2997 (XXVII), of 15 December 1972.

UNEP, Report of the governing council on the work on its first session, 12-22 June 1973, United Nations, New York, 1973.

UNEP, Report of the governing council on the work on its second session, 11-22 March 1974, United Nations, New York, Decision 8(II).

UNEP, through its Regional Office for Europe, serves on an interim basis as the secretariat of the Framework Convention for the Protection of the Marine Environment of the Caspian Sea (Tehran Convention), following a formal request by the respective Conference of Parties.

acts as a platform for cooperation and coordination. The regions concerned include the Black Sea, North-East Pacific, Pacific, Red Sea and Gulf of Aden, ROPME⁸⁴ Sea, South Asian Seas and South-East Pacific regions. Last, the RSP network also includes independent programmes which have not been established under the auspices of UNEP but which are invited to participate in the global meetings of the RSP. The UNEP RSP is also invited to participate in the respective meetings of these Regional Seas programmes. It concerns the Antarctic, Arctic, Baltic Sea and North-East Atlantic regions.

Table 3.1: Regional Seas programmes

Type of Regional Seas programme	Main feature	Regions concerned
UNEP administered Regional Seas programme	Secretariat, administration of the Trust Fund and financial and administrative services provided by UNEP.	Caspian Sea ⁸⁵ East Asian Seas Mediterranean North-West Pacific Western, Central and Southern Africa Western Indian Ocean Wider Caribbean
Associated Regional Seas programme	Secretariat not provided by UNEP. Financial and budgetary services managed by the programme itself or hosting regional organisations. UNEP support / collaboration were or are provided.	Black Sea North-East Pacific Pacific Red Sea and Gulf of Aden ROPME Sea South Asian Seas South-East Pacific
Independent Regional Seas programme	Regional framework not established under the auspices of UNEP. Invited to participate in regional seas coordination activities of UNEP through the global meetings of the RSP. UNEP is also invited to participate in their respective meetings.	Antarctic Arctic Baltic Sea North-East Atlantic

The Regional Conference of Plenipotentiaries on the Protection and Development of the Marine Environment and the Coastal Areas of Bahrain, I.R. Iran, Iraq, Kuwait, Oman, Qatar, Saudi Arabia and the United Arab Emirates.

On an ad interim basis, at the request of the COP.

3.2.3. Substantive Mandates and Objectives

The Regional Seas programmes generally have an Action Plan which serves as the basis for regional cooperation. Moreover, 15 of them also have a framework convention complemented by issue-specific protocols. As a cornerstone for action, the convention typically provides general terms and conditions and an overall direction for states to follow. However important such principles may be, they usually remain insufficient and too imprecise to lead to decisive actions, and parties must therefore negotiate specific agreements in various domains.

The framework documents – i.e. the action plan and / or the framework convention – were mostly amended in the 1990s to integrate new principles of international law which emerged with the adoption of the CBD in 1992 and the entry into force of the UNCLOS in 1994. In the same way, the topics of regional protocols have expanded since the 1970s. In the first phase, legal instruments organising regional cooperation to combat pollution by oil and other harmful substances from ships (Mediterranean, 1976;⁸⁷ Western, Central and Southern Africa, 1981;⁸⁸ Red Sea & Gulf of Aden, 1982;⁸⁹ Caribbean, 1983;⁹⁰ Western Indian Ocean, 1985;⁹¹), as well as reducing pollution from land-based sources and activities (Mediterranean, 1980;⁹² Black Sea, 1982;⁹³ South-East Pacific, 1983;⁹⁴) were adopted. This dynamic gradually expanded to encompass biodiversity conservation, particularly through the creation of marine protected areas (Western Indian Ocean, 1985;⁹⁵ South-East Pacific, 1989;⁹⁶ Caribbean, 1990;⁹⁷). While some authors noted in 2002 that the regional approach had

There are no framework conventions and protocols in the East Asian Seas, North-West Pacific and South Asian Seas regions. In Arctic, although there is no regional sea convention as such, a binding agreement on cooperation on marine oil pollution preparedness and response was adopted in May 2013.

Protocol concerning cooperation in combating pollution of the Mediterranean sea by oil and other harmful substances in cases of emergency, 16 February 1976, replaced in 2002 by the Protocol concerning cooperation in preventing pollution from ships and, in cases of emergency, combating pollution of the Mediterranean sea.

Protocol concerning cooperation in combating pollution in cases of emergency, 23 March 1981.

Protocol concerning cooperation in combating pollution by oil and other harmful substances in cases of emergency, 23 April 1978.

⁹⁰ Protocol concerning cooperation in combating oil spills, 24 March 1983.

Protocol concerning cooperation in combating marine pollution in cases of emergency, 21 June 1985.

Protocol for the protection of the Mediterranean Sea against pollution from land-based sources, 17 May 1980.

Protocol on protection of the Black Sea marine environment against pollution from land-based sources, 21 April 1992.

Protocol for the protection of the South-East Pacific against pollution from land-based sources, 23 September 1986.

Protocol concerning protected areas and wild fauna and flora in the Eastern African Region, 21 June 1985.

Protocol for the conservation and management of protected marine and coastal areas of the South-East Pacific, 21 September 1989.

Protocol concerning specially protected areas and wildlife to the Convention for the protection and development of the marine environment of the Wider Caribbean Region.

"been marked by a lack of consistency of the legal framework with the prospect of operating sustainable management programmes" (Vallega, 2002), Regional Seas protocols have, more recently and in a still limited way, taken on goals beyond the conservation of the marine environment and biodiversity, including socio-economic development. The first step in this new direction came with the 2008 adoption of the Mediterranean Protocol on Integrated Coastal Zone Management (ICZM⁹⁸), and it is with a similar ambition that Western Indian Ocean states are currently negotiating an ICZM Protocol (Rochette and Billé, 2012b).

In terms of institutional structure, all Regional Seas programmes have at least a Secretariat – called RCU for UNEP administered the Regional Seas programmes – which play a mainly administrative and diplomatic role of coordination. In the case of the UNEP-administered Regional Seas programmes, there is a programmatic link. In its relationship with the regional seas conventions and action plans, UNEP promotes coherence of policies, enhance cooperation and coordination as well as increased efficiency. The integration of UNEP work with the regional seas conventions and action plans in turn increases the overall effectiveness of the global environmental policy while at the same time supports an efficient delivery at the regional level. The Regional Seas Programme is embedded in the UNEP structure and programme of work, provides the global overview and world context in which the regions are inserted. Such a global framework furnishes the coherence needed for the regions to more easily insert themselves in the global seas and oceans structure and agenda, and thus better respond to the global ocean mandates while maintaining their regional specificities. As such, the different regional seas conventions and action plans continue to be shaped according to the needs and priorities of specific regions – as identified and decided by the relevant participating governments – while being part of a global UNEP Programme, whose overall and world strategy is ultimately defined by the UNEP governing body.

Some programmes also counts on other institutional structures, which aim at providing states with assistance and support for the implementation of regional legal instruments, mainly the protocols to the framework conventions. In this regard, Regional Activity Centres (RACs) play a major role by carrying out three main tasks (Rochette and Billé 2012a):

- (a) Providing states with relevant data, through publications, white papers and reports, so that they can adopt science-based decisions;
- (b) Strengthening regional cooperation in a specific field, by organising conferences and workshops; and
- (c) Providing legal and technical assistance for the implementation of conventions, protocols and action plans.

Protocol on Integrated Coastal Zone Management (ICZM) in the Mediterranean, Madrid, 21 January 2008.

However, for both political and funding reasons, not all Regional Seas programmes have established RACs. The regions most advanced in their use of RACs are the Mediterranean and Black Sea, each with six RACs, as well as the Caribbean and the Northwest Pacific, each with four RACs. Other institutional arrangements include the establishment of Working / Advisory Groups / Specialised Committees, aimed at supporting the work of the Secretariat and assist governments in the implementation of the relevant regional instruments (e.g. in the Arctic, Baltic Sea, Black Sea, , West, Central and Southern Africa region, etc.).

The mandates of the Regional Seas programmes are quite similar, covering the protection and management of the regional marine environment in the broad sense, which includes the prevention and elimination of the pollution and the conservation of marine biodiversity. In some regions, the objective of achieving sustainable development within the region is also included, e.g. in the Arctic, East Asian Seas, Mediterranean and North-East Pacific.

The comprehensive study of the Regional Seas programmes brings to highlight the specificity of the Antarctic regional system. The Commission for the Conservation of Antarctic Marine Living Resources (CCAMLR) is indeed considered by UNEP as an independent Regional Seas programme. However, two of its features make it a special Regional Seas programme: its mandate first, which covers fisheries management; its Contracting Parties second, which may include "any State interested in research or harvesting activities in relation to the marine living resources to which this Convention applies" (Article XXIX). That is the reason why CCAMLR is sometimes also treated as a RFB (UNEP, 2001) and the recent developments within the Convention framework demonstrate that many states share this view. Indeed, during the Special Meeting of the Commission held in Bremerhaven, Germany, on 15 and 16 July 2013, discussions included the opportunity to establish time limits, or 'sunset clauses', for the two proposed MPAs in the Ross Sea and East Antarctic: these are tools often used by RFBs while the MPAs established within Regional Seas programmes never include this kind of provision. However, its linkages with the Antarctic Treaty System (ATS) and its objectives covering the wider conservation of marine living resources "set CCAMLR apart from the more traditional RFMOs with their emphasis on the harvesting of commercial target species". 99

3.2.4. Geographical Mandates

Most of the Regional Seas programmes have a geographical mandate restricted to areas within the jurisdiction of Contracting Parties. As of today, only four regional systems – namely the Antarctic, Mediterranean, North-East Atlantic and South Pacific – have the specific mandate to develop activities in ABNJ (Druel et al. 2012).

99 CCAMLR Performance Review Panel, Report, 1 September 2008, p. 7.

It is worth noting that the situation of the Mediterranean in this regard is particular since there is no point located at a distance of more than 200 nm from the closest land or island and therefore "any waters beyond the limits of national jurisdiction (high seas) would disappear if all the coastal States decided to establish their own exclusive economic zones" (Scovazzi 2011).

It is also worth noting that, in the South East Pacific; Member States of the Permanent Commission for the South Pacific (CPPS) met in Galapagos on 17 August 2012 and committed themselves to promote a coordinated action of Member States "regarding their interests on living and non-living resources in marine areas beyond national jurisdiction". ¹⁰¹ In the same way, Contracting Parties to the Abidjan Convention decided in 2014 to "to set up a working group to study all aspects of the conservation and sustainable use of marine biological diversity beyond areas of national jurisdiction within the framework of the Abidjan Convention". ¹⁰²

3.2.5. Participation

Participation in the Regional Seas programmes is so far restricted to the coastal states of the marine region and sometimes to regional economic groupings such as the European Union. As a 'quasi-RFMO', CCAMLR is however open to "any State interested in research or harvesting activities in relation to the marine living resources to which this Convention applies" (Article XXIX).

3.3. Regional Fishery Instruments and Bodies

3.3.1. Introduction

As noted in subsection 2.3.3, global fisheries instruments depend on implementation by states individually and collectively through (sub-) regional and bilateral cooperation. A large number of instruments and bodies have been created for that purpose. Table 3.2 below contains the bodies listed on FAO's webpages on RFBs on 2 July 2014¹⁰³ except inland waters-RFBs, ¹⁰⁴ the IWC and the Agreement on the Conservation of Albatrosses and Petrels (ACAP). ¹⁰⁵ This list contains a few more RFBs than those listed in Annex II to this paper. ¹⁰⁶

A few observations are offered here. First, there is no generally accepted formal definition of RFBs or RFMOs. Inclusion on FAO's RFBs-list can also not be regarded

Permanent Commission for the South Pacific, VIII Meeting of Ministers of Foreign Affairs, Puerto Ayora, Galápagos, Ecuador, 17 August 2012.

Decision CP. 11/10. Conservation and Sustainable use of the Marine Biodiversity of the Areas Located beyond National Jurisdictions, March 2014.

See the list at <www.fao.org/fishery/rfb/en>.

The Commission on Aquatic Bioresources of the Caspian Sea (see note 77 supra) is not listed on FAO's RFB website either.

Agreement on the Conservation of Albatrosses and Petrels, Canberra, 19 June 2001. In force 1 February 2004, 2588 *United Nations Treaty Series* 257 (2005); as amended, consolidated version at <www.acap.aq>. Consistent with the definition of RFB in subsection 1.2.2, the IWC has not been included because it is a global body and ACAP because it is not concerned with sustainable utilization of fish or marine mammals.

Namely: the Joint Technical Commission of the Maritime Front (CTMFM); the Joint Norwegian-Russian Fisheries Commission (Joint Commission); the North Pacific Fisheries Commission (NPFC); and the Regional Organization for the Conservation of the Environment of the Red Sea and Gulf of Aden (PERSGA). The first version of Annex II was submitted in October 2012.

as multilateral recognition of a body's status as an RFB or RFMO. States and entities may therefore have different positions as to whether or not a regional body is an RFB or RFMO.

Second, CCAMLR and PERSGA are included on the FAO's RFBs-list but are at the same time also regarded by UNEP as the Regional Seas programmes. The inclusion of PERSGA seems to be mainly motivated by the expectation that an MOU for Regional Cooperation in Management of Fisheries and Aquaculture in the Red Sea and Gulf of Aden is expected to be adopted within the framework of PERSGA (see also discussion further below). ¹⁰⁷

Third, FAO's RFBs-list includes NAMMCO but not the Convention for the Conservation of Antarctic Seals (CCAS)¹⁰⁸ – which is part of the ATS – and the stand-alone Polar Bear Agreement. This despite the fact that both regional marine mammal instruments pursue sustainable use as well as conservation, and both have culminated in Meetings of the Parties (MOPs), even though these were largely informal and have not occurred on a regular basis (Bankes 2013; Mossop 2013). The Arctic region also has several bilateral instruments and bodies that (also) deal with sustainable use and conservation of marine mammals, including the Joint Commission (Bankes 2013).

Finally, in recent years some RFBs have updated their constitutive instruments or replaced them with new ones (e.g. the Inter-American Tropical Tuna Commission (IATTC) and the Northwest Atlantic Fisheries Organization (NAFO)). This process is currently still on-going for some RFBs, for instance the Indian Ocean Tuna Commission (IOTC)¹¹⁰ and the ICCAT.¹¹¹

¹⁰⁷ Information kindly provided by A.S.M. Khalil (PERSGA) to E.J. Molenaar on 24 November 2013).

Convention for the Conservation of Antarctic Seals, London, 1 June 1972. In force 11 March 1978, 1080 *United Nations Treaty Series* 176 (1978); <www.ats.aq>.

Agreement on the Conservation of Polar Bears, Oslo, 15 November 1973. In force 26 May 1976; 13 *International Legal Materials* 13 pbsg.npolar.no>.

See, *inter alia*, the Report of the 2011 IOTC Meeting (available at <www.iotc.org>), at 35 and 105; and UNGA Res 67/79, of 11 December 2012, para. 114.

The ICCAT Working Group on Convention Amendment had its first meeting in July 2013 (information available at <www.iccat.int>).

*Table 3.2: RFBs*¹¹²

APFIC	Asia-Pacific Fisheries Commission	NAMMCO	North Atlantic Marine Mammal Commission
BOBP-IGO	Bay of Bengal Programme Inter- Governmental Organization	NASCO	North Atlantic Salmon Conservation Organization
CCAMLR	Commission on the Conservation of Antarctic Marine Living Resources	NEAFC	North-East Atlantic Fisheries Commission
CCBSP (COP)	Convention on the Conservation and Management of Pollock Resources in the Central Bering Sea	NPAFC	North Pacific Anadromous Fish Commission
CCSBT	Commission for the Conservation of Southern Bluefin Tuna	NPFC*	North Pacific Fisheries Commission
CECAF	Fishery Committee for the Eastern Central Atlantic	OLDEPESCA	Latin American Organization for Fisheries Development
COMHAFAT	Ministerial Conference on Fisheries Cooperation among African States Bordering the Atlantic Ocean	OSPESCA	Central America Fisheries and Aquaculture Organization
COREP	Regional Fisheries Committee for the Gulf of Guinea	PERSGA**	Regional Organization for the Conservation of the Environment of the Red Sea and Gulf of Aden
CPPS	Permanent Commission for the South Pacific	PICES	North Pacific Marine Science Organization
CRFM	Caribbean Regional Fisheries Mechanism	PSC	Pacific Salmon Commission
CTMFM	Joint Technical Commission of the Maritime Front	RECOFI	Regional Commission for Fisheries
FCWC	Fishery Committee of the West Central Gulf of Guinea	SEAFDEC	Southeast Asian Fisheries Development Center
FFA	Pacific Islands Forum Fisheries Agency	SEAFO	South East Atlantic Fisheries Organization
GFCM	General Fisheries Commission for the Mediterranean	SIOFA (MOP)	Southern Indian Ocean Fisheries Agreement
IATTC	Inter-American Tropical Tuna Commission	SPC	Secretariat of the Pacific Community
ICCAT	International Commission on the Conservation of Atlantic Tunas	SPRFMO	South Pacific Regional Fisheries Management Organization
ICES	International Council for the Exploration of the Sea	SRFC	Sub regional Fisheries Commission
IOTC	Indian Ocean Tuna Commission	SWIOFC	Southwest Indian Ocean Fisheries Commission
IPHC	International Pacific Halibut Commission	WCPFC	Western and Central Pacific Fisheries Commission
Joint Commission	Joint Norwegian-Russian Fisheries Commission	WECAFC	Western Central Atlantic Fishery Commission
NAFO	Northwest Atlantic Fisheries Organization		

To be established

For more information on these RFBs see - apart from CTMFM, Joint Commission, NPFC and PERSGA - Annex II.

** Once MOU for Regional Cooperation in Management of Fisheries and Aquaculture in the Red Sea and Gulf of Aden is adopted

3.3.2. Types of RFBs

An analysis of the characteristics of the RFBs included in Annex II to this paper reveals significant differences between RFBs, among other things depending on whether they:

- (a) establish a body with a management mandate that is empowered to impose legally binding management and conservation measures on its members (i.e. RFMOs such as WCPFC) or a body with an advisory mandate. Advisory bodies can either primarily provide scientific advice (e.g. ICES), primarily management advice, or both (e.g. CECAF). Some management advice can also relate to the development of fisheries (e.g. OLDEPESCA);
- (b) have competence over specific target species (e.g. tuna (e.g. IATTC)), all 'residual' target species within a specific geographical area (e.g. NEAFC), or specific target species within a loosely defined geographical area (e.g. CCSBT);
- (c) are established within the framework of FAO or outside. RFBs established within the framework of FAO can either be based on article VI of the FAO Constitution¹¹³ (e.g. CECAF) or article XIV (e.g. IOTC). The differences mainly relate to issues of finance, mandate and autonomy whereby article XIV-bodies are more autonomous than the article VI-bodies;¹¹⁴
- (d) establish an international organisation (e.g. CCAMLR) or another institutional body, for instance a COP or a MOP (e.g. CCBSP); and
- (e) relate to marine fisheries (e.g. SEAFO) or inland waters fisheries. This paper, however, devotes no attention to inland waters-RFBs.

The distinctions highlighted under (a) between RFMOs and advisory RFBs are reflected in Table 3.3, which lists RFMOs, and Table 3.4, which lists advisory RFBs. Table 3.3 lists the five tuna RFMOs separate from the 16 non-tuna RFMOs, in order to reflect the discussion under (b) above. In total there are currently 21 RFMOs; not counting inland waters-RFMOs. Table 3.4 lists the three scientific advisory RFBs separate from the 17 management advisory RFBs. Altogether there are therefore currently 20 advisory RFBs; not counting inland waters-advisory RFBs. This amounts to 41 RFBs in total.

Constitution of the Food and Agriculture Organization of the United Nations, Quebec City. Opened for signature and entered into force on 16 October 1945; <www.fao.org/Legal>.

Cited from <www.fao.org/fishery/topic/16918/en>.

Table 3.3: RFMOs

Tuna RFMOs		Non-Tuna RFMOs	
CCSBT	CCAMLR	NAFO	RECOFI
IATTC	CCBSP (COP)	NASCO	SEAFO
ICCAT	CTMFM	NEAFC	SIOFA (MOP)
IOTC	GFCM	NPAFC	SPRFMO
WCPFC	IPHC	NPFC*	
	Joint Commission	PSC	

^{*} To be established

Table 3.4: Advisory RFBs

Science	Management			
ICES	APFIC	CPPS	NAMMCO	SEAFDEC
PICES	BOBP-IGO	CRFM	OLDEPESCA	SRFC
SPC	CECAF	FCWC	OSPESCA	SWIOFC
	COMHAFAT COREP	FFA	PERSGA	WECAFC

Discussions as to whether or not a regional body classifies as an RFMO have, *inter alia*, come up within CCAMLR. While it has been argued that CCAMLR is not an RFMO but a component of the ATS, ¹¹⁵ there was broad agreement in 2002 that CCAMLR has "the attributes of an RFMO within the context of the UN and its subsidiary bodies". ¹¹⁶ Broad agreement also seems to exist among CCAMLR Members that CCAMLR's competence is in principle limited to fishing, associated activities (e.g. transhipment and bunkering), and research, but does not extend to any other human activity. ¹¹⁷ It seems that this understanding applies to other RFMOs as

Report of the 14th (1995) Annual CCAMLR Meeting, at p. 70 (para. 15.2).

Report of the 21st (2002) Annual CCAMLR Meeting, at p. 88 (para. 15.2). This notwithstanding, the Report of the 31st (2012) Annual CCAMLR Meeting, at p. 54 (para. 9.17) highlighted that "CCAMLR is a conservation organization and it is quite distinct from an RFMO".

Art. II (1) of the CAMLR Convention (Convention on the Conservation of Antarctic Marine Living Resources, Canberra, 20 May 1980. In force 7 April 1982, 1329 *United Nations Treaty Series* 47 (1983); <www.ccamlr.org>)) stipulates that its objective is "the conservation of Antarctic marine living resources", while Art. II (2) clarifies that "the term 'conservation' includes rational use". The Preamble and many provisions indicate that CCAMLR's competence is in principle limited to fishing, associated activities, and research (e.g. Arts II (3), V, VI, IX and XXIX (1)). Moreover, CCAMLR has taken measures to prevent impacts by fishing vessels and scientific research vessels on Antarctic marine living resources by adopting measures relating to maritime safety, vessel-source pollution and the introduction of alien species (see, e.g. CCAMLR Conservation Measures 26-01 (2009) and para. 6 of 91-04 (2011) and CCAMLR Resolutions 20/XXII (2003), 23/XXIII (2004), 28/XXVII (2008), 29/XXVIII (2009), 33/XXX (2011) and 34/XXXI (2012)). At the 2nd Special CCAMLR Meeting in July 2013, Bremerhaven, disagreement existed on CCAMLR's mandate with respect to MPAs (Preliminary Report, paras 3.18 and 3.60).

well, except for GFCM and NASCO, which also have competence to adopt legally binding conservation and management measures relating to aquaculture. 118

A similar type of argument could be made for other RFBs. For instance, one could argue that APFIC and RECOFI are 'more than RFBs' because they do not just deal with fisheries but also with aquaculture. Similarly, ICES is arguably 'more than a RFB' because its scientific advice can be commissioned by other than fisheries management authorities. Moreover, upon the adoption of the envisaged MOU for Regional Cooperation in Management of Fisheries and Aquaculture in the Red Sea and Gulf of Aden, PERSGA could be categorized as 'more than a RFB' but also as 'more than a Regional Seas programme'. While the former would not be incorrect, the latter would be more fitting because PERSGA was originally established to implement the Regional Seas programme for the Red Sea and Gulf of Aden. The CPPS can be used as a final example here. As its evolution is more complex than that of PERSGA, it is not evident that classifying it as 'more than a RFB' would be more fitting than 'more than a Regional Seas programme'.

3.3.3. Substantive Mandates and Objectives

The substantive mandates and objectives of RFBs depend first of all on the type they belong to, as discussed in the previous subsection. Especially relevant are the discussions under (a) and (b) relating to the advisory nature or not of an RFB, and the target species within its mandate. The previous subsection also concluded that the mandates of most RFMOs are limited to fishing, associated activities (e.g. transhipment and bunkering) and fisheries related research, but that some RFMOs and advisory RFBs also deal with aquaculture.

Significant differences exist between the objectives of some of the older and the newer RFBs. Whereas some of the older RFBs were exclusively aimed at the sustainable utilisation and conservation of target species; the objectives of the newest RFBs pursue an EAF. For example, the objectives of ICCAT are set out in the Preamble to the ICCAT Convention, 119 which reads:

The Governments whose duly authorized representatives have subscribed hereto, considering their mutual interest in the populations of tuna and tuna-like fishes found in the Atlantic Ocean, and desiring to co-operate in maintaining the populations of these fishes at levels which will permit the maximum sustainable catch for food and

So far, however, the GFCM has used this competence only incidentally (see Resolutions GFCM/36/2012/1 (containing 'Guidelines', therefore presumably non-legally binding) and GFCM/35/2011/6 (on reporting)). NASCO has adopted several extensive and detailed instruments - even though not legally binding - on the minimization of impacts from aquaculture, introductions and transfers, and transgenic (e.g. the 2003 Williamsburg Resolution (as amended; doc. CNL(06)48 (available at <www.nasco.int>)).

International Convention for the Conservation of Atlantic Tunas, Rio de Janeiro, 14 May 1966. In force 21 March 1969, 673 *United Nations Treaty Series* 63 (1969), as amended by Protocols adopted in 1984 and 1992, which both entered into force. Consolidated version at <www.iccat.int>.

other purposes, resolve to conclude a Convention for the conservation of the resources of tuna and tuna-like fishes of the Atlantic Ocean, and to that end agree as follows:

Other RFBs whose objectives are principally aimed at target species include IOTC.

An example of a new RFB that pursues an EAF is SPRFMO, whose objective is laid down in article 2 of the SPRFMO Convention, ¹²⁰ which reads

The objective of this Convention is, through the application of the precautionary approach and an ecosystem approach to fisheries management, to ensure the long-term conservation and sustainable use of fishery resources and, in so doing, to safeguard the marine ecosystems in which these resources occur.

Other RFBs whose constitutive instruments pursue an EAF include CCAMLR, NAFO, NEAFC, SEAFO and WCPFC.

3.3.4. Geographical Mandates

Considerable differences also exist in the geographical mandates of RFBs. To illustrate this in relation to RFMOs, three basic groups are distinguished below and, for each group, which RFMOs belong in it. The three basic groups are the following:

(a) Both high seas and coastal state maritime zones.

This group includes the five tuna RFMOs and some non-tuna RFMOs, namely CCAMLR, GFCM, IPHC, Joint Commission and NASCO. As regards CCAMLR, a special regime exists for the coastal state maritime zones off sub-Antarctic islands. Also, as regards WCPFC, several Members take the view that its mandate does not extend to marine internal waters, territorial seas and archipelagic waters; 122

(b) Only or mainly high seas.

Most non-tuna RFMOs belong to this group, namely CCBSP, NAFO, NEAFC, NPAFC, NPFC, SEAFO, SIOFA and SPRFMO. NAFO and NEAFC distinguish between a 'Convention Area' – which also includes coastal state maritime zones – and a Regulatory Area' – which lies beyond coastal state maritime zones. The mandates of NAFO and NEAFC relate first of all to their Regulatory Areas but can be extended over coastal state

Convention on the Conservation and Management of High Seas Fishery Resources in the South Pacific Ocean, Auckland, 14 November 2009. In force 24 August 2012; www.southpacificrfmo.org.

See the Chairman's Statement' made upon adoption of the CAMLR Convention; included in the Final Act of the 'Conference on the Conservation of Antarctic Marine Living Resources, Canberra, 7 - 20 May 1980'.

See paras 396-398 of, and Attachment J to, the Summary Report of WCPFC6; para. 174 of the Summary Report of WCPFC5; CMM 2008-01, para. 5 and CMM 2009-06, para. 3.

To be established.

maritime zones within their Convention Areas upon request by the relevant coastal state(s); 124

(c) Only coastal state maritime zones.
Of the RFMOs, only CTMFM, PSC and RECOFI belong to this group.

3.3.5. Participation

States or entities (i.e. EU and Chinese Taipei) generally participate in RFBs as a coastal state or as a high seas fishing state/distant water fishing state (extra-regional state). The entitlement to participate as a coastal state is based on the occurrence of the relevant transboundary fish stock in that coastal state's maritime zones. Entitlement to participate by non-coastal states can be based on the freedom of fishing on the high seas pursuant to article 116 of the UNCLOS or – with respect to straddling and highly migratory fish stocks – on a "real interest in the fisheries concerned" pursuant to article 8(3) of the Fish Stocks Agreement. As regards straddling and highly migratory fish stocks, coastal states can also fish for the relevant transboundary fish stock in the adjacent high seas and thereby act in a capacity of high seas fishing state. Furthermore, a coastal state that participates in a RFB that manages straddling or highly migratory fish stocks, may authorize distant water fishing states that also participate in that RFB, to fish in that coastal state's maritime zones.

All this means that participation in RFBs in groups (a) and (b) discussed in the previous subsection is usually – except for IPHC, Joint Commission, NASCO and NEAFC – a mix of coastal states and high seas fishing states. Conversely, participation in the RFBs in group (c) is limited to coastal states.

There are several other exceptions to these general rules. First, several RFBs have created a new participatory category that entitles states or entities to certain fishing opportunities and/or to engage in transhipment or bunkering, but not the right to participate in decision-making. This new participatory category is named cooperating non-member, cooperating non-contracting party or otherwise. Second, membership of CCAMLR is also open to states that have no desire to engage in fishing but are mainly interested in scientific research (and the conservation of Antarctic marine living resources). Third, in view of the lack of a definition of the concept of real interest laid down in article 8(3) of the Fish Stocks Agreement, a state could argue its case for membership of an RFB on the basis of, for instance, concerns on impacts of fisheries, associated activities and fisheries related research on target and non-target

Cf. Art. VI (8) and (10) of the 2007 Amendment (Lisbon, 28 September 2007. Not in force, NAFO/GC Doc. 07/4) to the NAFO Convention (Convention on Future Multilateral Cooperation in the Northwest Atlantic Fisheries, Ottawa, 24 October 1978. In force 1 January 1979, 1135 United Nations Treaty Series 369; <www.nafo.int>); arts 5 and 6 of the NEAFC Convention (Convention on Future Multilateral Cooperation in the North-East Atlantic Fisheries of 18 November 1980 (1285 United Nations Treaty Series 129).

¹²⁵ Cf. art. VII (2) (b) of the CAMLR Convention. Belgium, Germany, India, Italy and Sweden belong to this group.

species or the broader marine ecosystem. If membership of an RFB has ever been granted on that basis is unclear.

Finally, mention should be made here of the limited 'openness' of many RFBs with competence over straddling, highly migratory and discrete high seas fish stocks. For instance, applications for membership of several RFBs is subject to approval by all (e.g. WCPFC) or most (e.g. NEAFC) existing members, and several RFBs have indicated that new members cannot expect allocations of fishing opportunities for 'existing' fisheries (e.g. NAFO and NEAFC) (Serdy 2011; Lugten 2010; 26-27; Molenaar 2003).

3.3.6. Fisheries Conservation and Management Measures

As noted earlier, global fisheries instruments often have a framework-character and usually do not contain concrete fisheries conservation and management measures. Such measures are commonly laid down in (sub) regional or bilateral instruments or in the decisions adopted by their bodies. The most well-known types of measures are:

- (a) Restrictions on catch and effort, for instance by setting the TAC and allocating the TAC by means of national quotas;
- (b) Designated species for which targeted fishing is prohibited;
- (c) Minimum size limits for target species;
- (d) Maximum bycatch limits, for instance in terms of the number of individuals (e.g. in relation to marine turtles and marine mammals) or as a percentage of the target catch;
- (e) Gear specifications, for instance, minimum mesh sizes, bycatch mitigation techniques (e.g. turtle excluder devices, bird-scaring lines); and
- (f) Temporal/seasonal or spatial measures (e.g. closed areas) aimed at avoiding catch of target species (e.g. nursing and spawning areas) or non-target species (e.g. important feedings areas) or avoiding impact on sensitive habitat (e.g. cold water coral reefs).

These are often complemented by measures aimed at ensuring compliance, for instance boarding and inspection schemes and port state measures.

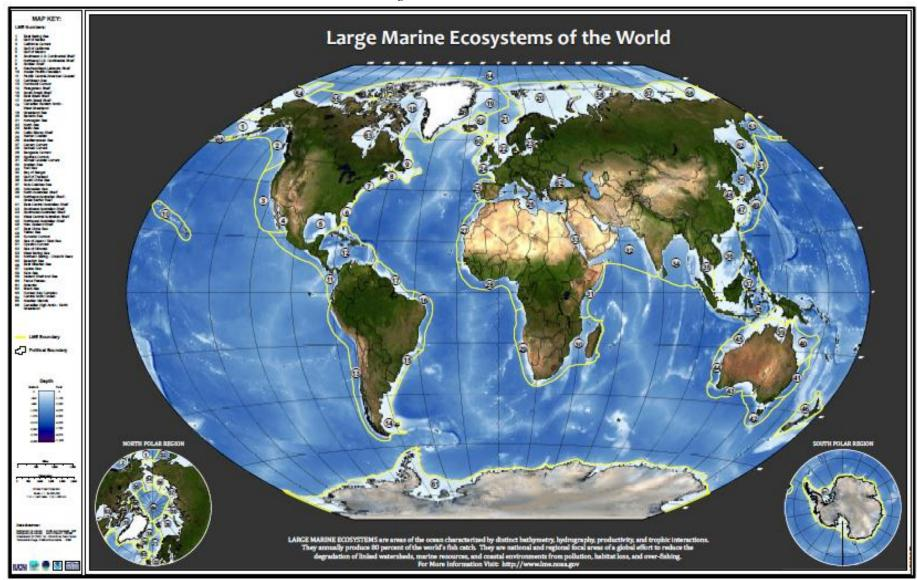
3.4. LME Mechanisms

3.4.1. Introduction

Based on a concept developed by the United States National Oceanic and Atmospheric Administration (NOAA), LME mechanisms aim at implementing the ecosystem approach to the marine and coastal environment, from knowledge to management. Besides some level of utilization by the US government itself for its 10 LMEs, since 1995 it is the GEF that has been instrumental in implementing the LME concept as a basis for its engagement in the marine and coastal sub-component of its

International Waters (IW) component. It is a *sui generis* approach, which makes it fundamentally different from the other GEF-funded activities where the GEF is the financial mechanism for the implementation of a global convention (Climate Change, Biodiversity, Desertification, Ozone, Chemicals). With regard to international waters, the GEF therefore decided to build its own vision and methodology making use of the LME concept and delimitation (see Figure 3.3). The total GEF funding for 21 LME projects in 110 countries amounts to USD 3.1 billion (Sherman 2013). 36 TDAs and 30 SAPs have already been completed as of 2013.

Figure 3.3: The 66 LMEs



3.4.2. Types of LME Mechanisms

LMEs are based on ecological delimitations in the marine environment, and intend to bring together science with the management of human activities (such as fisheries, logging, mining, oil and gas exploitation, urban sprawling) and their impacts (such as maritime and land-based sources of pollution). Since these are also addressed by a variety of regional and sectoral frameworks (such as Regional Seas programmes, RFBs, IMO...), each LME project has to build *ad hoc* partnerships for the preparation of TDAs, SAPs and other activities. Such partnerships usually take the form of regional steering committees which include governments, UN and donor agencies, as well as the Regional Seas programmes and, in some cases, RFBs; and of national interministerial committees to ensure cross-sectoral coordination at the domestic level.

Three types of approaches have been tested to govern LMEs beyond the project cycle:

- (a) Creation of a specific governance mechanism for the LME: this is the case of the Benguela Current LME bringing together Angola, Namibia and South Africa. The Benguela Current Convention, signed by these three countries in March 2013, establishes the Benguela Current Commission (BCC) in existence since 2007 as a permanent inter-governmental organisation. Its mandate covers marine waters under national jurisdiction and a large range of issues including pollution and fisheries. How it fits within the broader regional governance framework (especially the Abidjan Convention and relevant RFBs) remains to be defined. In the same vein the Partnerships in Environmental Management for the Seas of East Asia (PEMSEA), originally a GEF/UNDP/IMO project on marine pollution initiated in 1993, gained legal personality as an international organisation in 2009, with a geographical scope covering 5 LMEs;
- (b) **Establishment of an LME Commission in the framework of an existing body**: this is the case of the Guinea Current Commission¹²⁶ (GCC) which will be established by the adoption and entry into force of a dedicated protocol under the Abidjan Convention. This raises a particular challenge with respect to fisheries, which are not part of the Abidjan Convention mandate; and
- (c) Cooperative governance: a third case is found for instance in the Mediterranean, where existing international organisations (UNEP, the World Bank) are given the responsibility to implement the two SAPs (SAP-BIO and SAP-MED) in partnership with regional bodies (MAP, GFCM...). The proposed Western Indian Ocean Sustainable Ecosystem Alliance (WIOSEA) built in the context of the Agulhas and Somalia Current LME project (ASCLME) in cooperation with the South West Indian Ocean Fisheries Project (SWIOFP) is another innovative, cooperative governance approach, taking into account existing organisations and their mandates.

An interim GCC was set up under the GCLME project. Its Ministerial Committee then agreed through the Abidjan Declaration that the interim commission would become the GCC through a protocol to the Abidjan Convention.

3.4.3. Substantive Mandates and Objectives

An important feature of the LME approach "is the use of a 5-module strategy for measuring the changing states of the ecosystem and for taking remedial actions towards recovery of degraded conditions within the LMEs. The 5 modules are focused on the application of suites of indicators measuring LME (1) productivity, (2) fish and fisheries, (3) pollution and ecosystem health, (4) socio-economics, and (5) governance" (Sherman and Hempel 2008, see Figure 3.4), the latter 2 being sometimes qualified as "the human dimensions" of LMEs (Hennessy and Sutinen 2005). However, it is widely acknowledged that, as noted by Mahon et al. (2009), "some modules received more attention than others, with the socioeconomics and governance module being the less developed" (also confirmed by Bensted-Smith and Kirkman 2010).

The GEF Operational Strategy invites "nations sharing an LME [to] begin to address coastal and marine issues by jointly undertaking strategic processes for analysing science-based information on transboundary concerns, their root causes, and by setting priorities for action on transboundary concerns. This process is referred to as a Transboundary Diagnostic Analysis (TDA). (...) Countries then determine the national and regional policy, legal, and institutional reforms and investments needed to address the priorities, and based on the strategies prepare and initiate an LME wide Strategic Action Program (SAP). This allows sound science to assist policy making within a specific geographic location for an ecosystem-based approach to management that can be used to engage stakeholders" (Sherman and Hempel 2008). The SAP therefore is a document that describes objectives on which participating countries collectively agree, as well as necessary actions by the countries and various organisations to achieve these objectives. It also addresses financial and governance issues both at the regional and national level. Most LME projects have already produced a TDA and SAP. LME projects may also include concrete activities such as demonstration projects, and capacity building for science, monitoring and management. In concrete terms, LME mechanisms develop activities on the five modules mentioned above, with emphasis on region-specific priority topics.

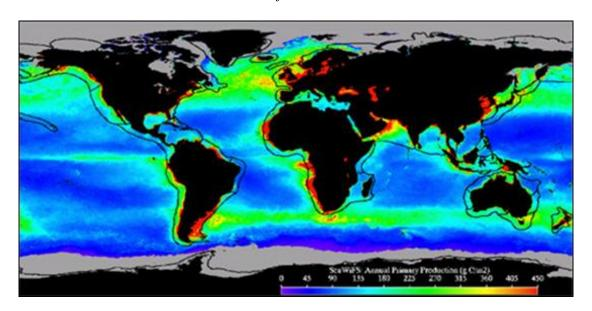
PRODUCTIVITY MODULE INDICATORS POLLUTION & ECOSYSTEM POLLUTION Photosynthetic activity **HEALTH MODULE INDICATORS** Eutrophication Zooplankton biodiversity ECOSYSTEM Biotoxins Oceanographic variability Pathology HEALTH Zooplankton biomass FISH Ichthyoplankton biodiversity **Emerging disease** Health indices PRODUCTIVITY Multiple marine ecological **FISHERIES** disturbances SOCIOECONOMICS GOVERNANCE FISH & FISHERIES MODULE SOCIOECONOMIC MODULE INDICATORS INDICATORS Biodiversity Integrated assessments Human forcing **Finfish** Sustainability of long-term Shellfish **Demersal species** socioeconomic benefits Pelagic species **GOVERNANCE MODULE INDICATORS** Stakeholder participation Adaptive management

Figure 3.4: The five-module approach

3.4.4. Geographical Mandates

LMEs are relatively vast areas of oceans of approximately 200,000 km² or greater, adjacent to the continents in coastal waters where primary productivity is generally higher than in open ocean areas (see Figure 3.5). The physical extent of an LME and its boundaries are based on four linked ecological, rather than political or economic, criteria: (i) Bathymetry, (ii) Hydrography, (iii) Productivity, and (iv) Trophic relationships. Based on these criteria, 64 distinct LMEs have been delineated around the coastal margins of the Atlantic, Arctic, Indian and Pacific oceans.

Figure 3.5: Global map of average primary productivity and the boundaries of the 64 LMEs of the world¹²⁷



3.4.5. Participation

Because LME mechanisms are usually projects rather than organisations or agencies, in general there is no formal membership or process to become a contracting party to an international instrument, contrary to the Regional Seas programmes and RFBs. LME projects bring together coastal states of the LMEs, international agencies and regional bodies. In cases where a formal organisation was established (e.g. PEMSEA), membership included all relevant coastal states.

3.5. Cooperation and Coordination between Regional Oceans Governance Mechanisms

3.5.1. Introduction

As this paper focuses on three types of regional oceans governance mechanisms – namely Regional Seas programmes, RFBs and LME mechanisms – cooperation and coordination can occur either among the same types of mechanisms or between different types of mechanisms. These different scenarios are listed below. In addition, some attention is devoted to cooperation and coordination between regional and global ocean governance mechanisms (discussed under subsection 3.5.8 below). For most of these seven scenarios, cooperation and coordination is often extensive and diverse. The information provided is therefore not intended to be comprehensive but attempts to identify the main types of cooperation and coordination and to illustrate these with some examples.

Available at www.lme.noaa.gov

3.5.2. Cooperation and Coordination among Regional Seas Programmes

There are several formal and informal mechanisms aimed at ensuring cooperation and coordination between the Regional Seas programmes. First, the RSP is a long-term programme of UNEP which provides a framework for coordination and institutional support to the Regional Seas programmes. Furthermore, it provides programmatic support and assistance in the implementation of the conventions and action plans of the UNEP-administered regional seas programmes. Moreover, global meetings of the Regional Seas programmes are regularly organised, giving the opportunity for the regions to share their experiences and adopt Global Strategic Directions 128. Some formal agreements have also been concluded between the Regional Seas programmes in order to collaborate on specific issues: that is the case, for instance, for the North-East Atlantic and West, Central and Southern African regions, and for the North-East Atlantic and the Baltic regions, which established MOUs. Coordination and cooperation can also focus on specific issues, for instance the joint action by the OSPAR Commission, Helsinki Commission and the parties to the Barcelona Convention on ballast water exchange 129. Last and more informally, experiences between the Regional Seas programmes are sometimes exchanged through the participation of staff members from one programme in meetings of another programme. For instance, a representative from UNEP PAP/RAC participated in 2011 in a meeting organised by the Nairobi Convention on coastal zone management, sharing the experience of the Barcelona Convention on the elaboration of an ICZM Protocol.

3.5.3. Cooperation and Coordination among RFBs

Coordination and cooperation among RFBs is stimulated and encouraged by FAO, for instance through the Regional Fishery Body Secretariats Network (RSN) that it has been hosting since 2007 and the Meetings of RFBs that it hosted between 1999 and 2005. Examples of regular meetings between RFBs are the so-called 'Kobe process' involving the five tuna RFMOs, and joint meetings of the North Atlantic RFMOs. The five tuna RFMOs continue to meet, even though on a less formal basis. It is also common for RFBs to formalize cooperation with other RFBs by

Information available at <www.fao.org/fishery/rfb/meetings/en>.

The global strategic directions for the Regional Seas programmes for 2013-2016 are listed at www.unep.org/regionalseas/about/strategy/default.asp.

Joint Notice to Shipping from the Contracting Parties of the Barcelona Convention, OSPAR and HELCOM on 'General Guidance on the Voluntary Interim Application of the D1 Ballast Water Exchange Standard by Vessels Operating between the Mediterranean Sea and the North-East Atlantic and/or the Baltic Sea' (Annex 17 to 2012 OSPAR Summary Record).

As indicated by G. Lugten (FAO) in comments dated 26 March 2014 on an earlier version of this paper. The third meeting of the tuna RFMOs in 2011 made no decision on the continuation of the Kobe process (Chair's Report of the Third Joint Meeting of the Tuna Regional Fisheries Management Organizations (Kobe III), La Jolla, California, USA, July 12-14, 2011 (available at <tuna-org.org>), p. 9. Also, while meetings of the North Atlantic RFMO group have occurred in the past (Lugten 2010; 25), none took place in recent years and none are currently also scheduled

means of MOUs, to have standing agenda-items on such cooperation, to accord each other observer status and to send designated representatives to each other's meetings. Finally, cooperation and coordination can also focus on specific issues, such as shared stocks and fisheries in areas where two convention/regulatory areas overlap.

3.5.4. Cooperation and Coordination between LME Mechanisms

Cooperation, exchange of information and dissemination of good practices among LMEs are processed through four types of mechanisms. First is the annual Consultative Meeting on LMEs jointly organised by IOC-UNESCO, IUCN and NOAA, which provides an opportunity to address issues of common interest for LME mechanisms. 15 such meetings already took place. Second are the bi-annual IW Conferences organised by the GEF Secretariat which are opportunities to present the state of implementation and results of GEF projects related to IW, including – but not limited to – LME projects. Third is the GEF IW: LEARN website¹³⁵, a platform which allows for exchanging, learning and providing resources between GEF IW projects, including LMEs. Fourth are ad hoc regional initiatives: in the North-East Atlantic, North Sea, Arctic and Baltic Sea, an ICES initiative on LME cooperation is carried out through the Working Group on Large Marine Ecosystems Best Practices (WGLMEBP) which operates under the Scientific Committee Steering Group on Regional Seas programmes (SSGRSP); in Africa the African LME caucus encourages collaboration and synergies between African LMEs and publishes a newsletter to exchange information and experiences.

3.5.5. Cooperation and Coordination between Regional Seas Programmes and RFBs

Cooperation and coordination between the Regional Seas programmes and the RFBs "reflects the growing nexus between fisheries and environmental management (...). Underpinning this relation are the concepts and obligations of (...) international instruments which apply to both" (UNEP 2001). It is stimulated and encouraged by UNEP and FAO, for instance by means of UNEP's Global Strategic Directions for Regional Seas programmes. ¹³⁶ It is an already longstanding concern as evidenced by its consideration at the 2000 UN Subcommittee on Ocean and Coastal Areas (SOCA)

⁽information kindly provided by Stefán Ásmundsson (NEAFC) to E.J. Molenaar by email on 18 July 2013).

Many examples of these are included in Annex III.

E.g. pelagic redfish (*Sebastes mentella*) between NAFO and NEAFC. These two RFMOs are currently also considering to establish a joint NEAFC/NAFO working group to deal with technical issues (information kindly provided by Stefán Ásmundsson (NEAFC) to E.J. Molenaar by email on 18 July 2013).

E.g. between CCAMLR and CCSBT in relation to fishing for southern Bluefin tuna in the CCAMLR Convention Area; between IATTC and WCPCF on tuna fisheries in the WCPFC/IATTC Overlap Area.

www.iwlearn.net

Listed under No. 3 at <www.unep.org/regionalseas/about/strategy/default.asp>.

and the 2001 joint UNEP-FAO initiative. The latter led to a substantial report which provides various options to enhance cooperation and coordination between the Regional Seas programmes and the RFBs (UNEP 2001, p. 25). This Report recalls that the First Inter-Regional Programme Consultation (The Hague, 24-26 June 1998) [...] recommended that "agreements should be reached to incorporate the implications and concerns of the fisheries sector in the programmes"; (ii) the Second Global Meeting on Regional Seas Conventions and Action Plans (The Hague, 5-8 July 1999), considered how to "address more effectively the issue of the sustainable management of fisheries" by "integrating environmental considerations into the fishery sector".

Several Regional Seas programmes and the RFBs have formalized their cooperation by means of MOUs (e.g. the Nairobi Convention and SWIOFC), have standing agenda-items on cooperation, accord each other observer status and send designated representatives to each other's meetings. Finally, reference can also be made to the on-going cooperation and coordination between the various components of the ATS, in particular the Antarctic Treaty Consultative Meetings (ATCMs), the Committee on Environmental Protection (CEP) and CCAMLR. Even though these are all part of the ATS, close cooperation and coordination is still crucial due to their different mandates. This has among other things become evident during the course of CCAMLR's efforts to establish a representative network of MPAs. 138

3.5.6. Cooperation and Coordination between Regional Seas Programmes and LME Mechanisms

Cooperation and coordination between Regional Seas programmes and LME mechanisms is stimulated and encouraged by UNEP, one of the GEF implementing agencies, for instance by means of its Global Strategic Directions for Regional Seas programmes. ¹³⁹

Since its establishment, the GEF has addressed the IW component differently from the way it proceeds with global conventions such as the UNFCCC, the CBD, and the United Nations Convention to Combat Desertification (UNCCD) or the POPs Convention. Formally, the GEF is not a financial instrument for the implementation of marine conventions. This is made very clear in the GEF fourth evaluation report: "Because the GEF does not follow guidance from conventions in IW, it has developed the focal area full strategy itself. In the other GEF focal areas, the main aim is to support countries in implementing the obligations of the conventions in national policies and strategies. [...] In IW, the important first steps in the overall strategy are the TDA and SAP to create a basis for international cooperation, hopefully leading to binding agreements among governments to deal with urgent problems in the transboundary water systems they share" (GEF 2010). It is worth noting that existing

Examples of relevant MOUs are those between NEAFC and OSPAR, and SPC and SPREP. See also the Decision by COP 10 of the Abidjan Convention on 'Cooperation with Regional Fisheries Bodies (RFBs)' (Decision-/CP.10/15).

See, *inter alia*, Scott 2013; 113-137 and the discussion on MPAs in note 117 supra.

³⁹ Listed under No. 3 at <www.unep.org/regionalseas/about/strategy/default.asp>.

binding agreements, especially the Regional Seas conventions and their protocols, are not mentioned here.

When it comes to SAP implementation, the GEF IW Strategy stipulates the following under Objective 1: "GEF will support further development and implementation of regional policies and measures identified in agreed SAPs, which through collaborative action would promote sustainable functioning of already existing joint legal and institutional frameworks or help establish new ones".

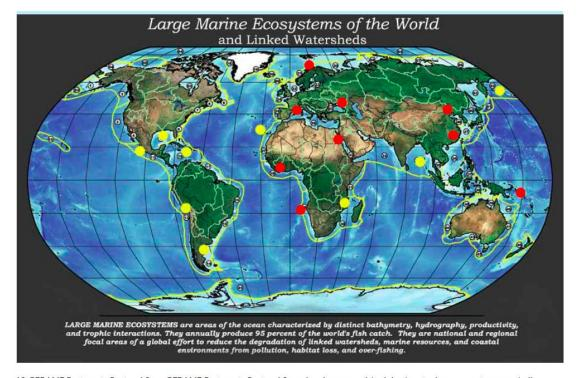


Figure 3.6: Map of GEF LME projects in Regional Seas (source: UNEP¹⁴⁰)

18 GEF-LME Projects in Regional Seas. GEF-LME Projects in Regional Seas already approved (red dots) or in the preparation stage (yellow dots), involve 121 countries of Africa, Asia, the Pacific, Latin America & the Caribbean, and Eastern Europe.

Sherman and Hempel (2008) mention the "partnership (...) that links the global Regional Seas Programme, coordinated by UNEP, with the Large Marine Ecosystem approach" (interestingly, without the "approach" being embodied by an organisation, which raises questions as to whom UNEP is actually in partnership with); "the joint initiative assists developing countries in using LMEs as operational units for translating the Regional Seas Programme into concrete actions". Therefore, in spite of some temptation at the beginning of the IW component implementation, *de facto*, there was no *tabula rasa* policy (see Figure 3.6). GEF-funded LME projects had to cope with the legal and political reality in countries involved which were as well Contracting Parties either to an existing regional marine convention (e.g. the Barcelona or Abidjan Convention), or to an action plan with no legally binding

http://www.unep.org/regionalseas/publications/brochures/pdfs/LMEs brochure.pdf

instrument (e.g. Coordinating Body of the Seas of East Asia – COBSEA). It took different forms, from an integrated approach in the Mediterranean case to a cooperative approach in the GCLME case where, in spite of the establishment of a separate secretariat, the GCLME project was instrumental in strengthening the Abidjan Convention through the adoption of an LBS Protocol and an Emergency Protocol to the Convention. Examples of more uncertain cooperation and coordination between Regional Seas programmes and LME mechanisms include the (permanent but autonomous) BCC, which is supposed to cooperate with relevant organisations including both Regional Seas programmes and RFBs. ¹⁴¹

3.5.7. Cooperation and Coordination between RFBs and LME Mechanisms

Interactions between RFBs and LME mechanisms are necessarily more limited than between the Regional Seas programmes and the LME mechanisms for at least two reasons:

- (a) Legal: LMEs as delimited under NOAA guidance mainly consist of coastal states maritime zones. On the other hand, while some RFBs have geographical mandates covering coastal waters, mandates of most non-tuna RFMOs cover only or mainly high seas;
- (b) Substantial: with most LME mechanisms being driven primarily by environmental concerns, RFBs and national fisheries authorities have not always been actively involved in LME discussions and decisions, despite fisheries often being the main issue at stake.

On the whole, LME mechanisms have mainly been oriented towards *sui generis* initiatives such as the BCC whose mandate covers fisheries.

Nevertheless there has been some limited but tangible cooperation between LME mechanisms and RFBs, such as:

- (a) Involving RFBs as partners in the coordinating process of LME projects: e.g. the Baltic Sea Fishery Commission (no longer operational) was involved in the Baltic Sea Regional Project and the GFCM in the GEF Mediterranean LME project;
- (b) Supporting RFBs' projects (Tanstad 2013): for instance, the GEF South China Sea LME Project was instrumental in the SEAFDEC decision to establish regional fisheries refugia for transboundary fisheries management. In the Pacific, after the WCPFC entered into force 142, the GEF funded the Pacific

.

¹⁴¹ Cf. Art. 18 of the Benguela Current Convention.

The establishment of the WCPFC is presented by GEF IW-Learn website as a result of the GEF IW programme ("GEF interventions are often associated with adopting regional conventions as a show of the government commitments to sustainability after the project ends. For example, the WCPFC resulted from GEF-IW waters"). In fact, the decision to launch the negotiation for the

Islands Oceanic Fisheries Management Project (OFMP) which aimed at strengthening the capacity of small islands to implement fisheries management rules, especially WCPFC decisions. This project fits exactly with GEF's role as the financial instrument of the Rio conventions: it helps developing countries to comply with their international obligations in terms of environmental protection and the sustainable use of living resources. The same applies e.g. to the West Pacific East Asia Fisheries Management Project (WPEAOFM).

In addition, FAO is currently (co)implementing two LME projects (Bay of Bengal and Canary Current) and is or has been involved in different capacities in other LME projects.

3.5.8. Cooperation and Coordination between Regional and Global Oceans Governance Mechanisms

In view of the primacy accorded by the UNCLOS and its Implementing Agreements to certain global bodies (e.g. IMO and ISA), regional oceans governance mechanisms that pursue EBM within their geographical areas are required to cooperate and coordinate with these global bodies in order to safeguard the latters' primacy. This has for instance led to the adoption of MOUs between the OSPAR Commission on the one hand and the IMO and ISA on the other hand. The need for such cooperation and coordination became among other things apparent due to the efforts of the OSPAR Commission to extend the OSPAR Network of MPAs into ABNJ in the North-East Atlantic. These efforts led to the 'Madeira process' and the adoption of a 'Collective arrangement between competent authorities on cooperation and coordination regarding the management of selected areas in Areas Beyond National Jurisdiction in the North East Atlantic'. 143 Another example of cooperation between regional and global bodies involves the Sargasso Sea Alliance, which stimulates individual states and competent regional and global international organisations to cooperate, among other things towards the establishment of one or more cross-sectoral MPAs in the Sargasso Sea. 144

establishment of the WCPFC was taken in 1994, before the adoption of the IW component by the GFF

The final version - adopted by NEAFC as well as the OSPAR Commission - is included in doc. OSPAR 14/103-Edoc. JL 13/5/1. The phrase "cooperation and coordination" was included in the title in order to clarify that there is no intention to engage in 'joint management'. The first meeting under the collective arrangement is scheduled for 2015.

For more information see <www.sargassoalliance.org>.

Overarching and Comparative Analysis

3.6.1. Comparative analysis of key features of regional oceans governance mechanisms

Table 3.5 provides a summary of key features of regional oceans mechanisms.

Geographical scope

3.6.

While there are frequent geographical overlaps between RFBs, overlaps in their species mandates are not so frequent and special arrangements are in such cases often made to ensure complementarity and avoid actual incompatibility or conflict. The geographical scopes of Regional Seas programmes and RFBs have been determined by a mix of scientific and political considerations and opportunities rather than by a systematic scheme to encompass all the oceanic regions of the world (Warner et al. 2013), contrary to LMEs which were designed through a natural sciences approach – which does not mean that their delimitations are the only one possible even from an ecological perspective.

Mandate

The substantive mandates of the Regional Seas programmes and the RFBs are largely complementary, which means cooperation and coordination is key if EBM is to be implemented. As noted by UNEP (2001), "none of the conventions deals with the management of fishery resources although a number of activities carried out in the framework of programmes associated with the conventions are directly or indirectly relevant, and may contribute to improved management of fishery". For instance, fighting against marine and land-based pollution can favour fish stocks replenishment.

Like for geographical scopes, the analysis cannot be limited to a theoretical view: pragmatism and *ad hoc* approaches are widespread to avoid overlaps and conflicts of mandates between regional ocean governance mechanisms. The Arctic Council is a useful example in this regard. Its spatial mandate extends to the undefined 'Arctic' and its substantive mandate is almost unlimited as it relates to "common Arctic issues, in particular issues of sustainable development and environmental protection". A very large number of overlaps relevant to the law of the sea between the Arctic Council and other regional and global instruments and bodies can therefore be identified. But even though these overlaps are real and result from the Council broad substantive and spatial competence, they have not led to actual incompatibility or

See note 134 supra. Another example concerns NEAFC and the Joint Commission, whose practices are largely complementary despite overlaps in their spatial and species mandates (for a discussion see Molenaar 2013; p. 256).

^{&#}x27;Declaration on the Establishment of the Arctic Council, Ottawa, 19 September 1996' (available at <www.arctic-council.org>), art. 1(a), which contains the following footnote "The Arctic Council should not deal with matters related to military security".

conflict with the output of other bodies with an Arctic mandate. In many instances, this was avoided because the Council simply did not exercise its competence. For example, while the Council has exercised its traditional monitoring and assessment role in relation to marine mammals and fish species, it has so far avoided becoming involved in Arctic fisheries management and conservation and management of marine mammals; among other things to avoid incompatibility or conflict with other instruments and bodies as well as the non-participation of key distant water fishing states and entities in the Arctic Council.

Table 3.5: Key Features of Regional Oceans Governance Mechanisms

	Regional Seas	RFBs	LME mechanisms
	programmes		
Geographical	Mostly coastal areas up to	Three groups: (1) both high	Some in high seas but most in
scope	the limits of EEZ (with	seas and coastal state	EEZ and territorial sea only
	CCAMLR, Barcelona,	maritime zones; (2) only or	
	OSPAR and SPREP	mainly the high seas; and (3)	
	conventions covering	only coastal state maritime	
	ABNJ)	zones	
Mandate	From pollution to	Advisory or not;	Multi-sectoral ecosystem-
	protection of marine	Specific (types of) species or	based assessment and
	biodiversity	'residual' within certain area;	management of LME goods
	No mandate on what is	Mostly only one human	and services.
	covered by sectoral	activity, namely fishing (and	
	organisations such as	associated activities);	
	IMO ¹⁴⁷ , ISA, FAO / RFBs	sometimes also aquaculture	
		and/or research;	
		Aimed at target species or	
		EAF;	
Participation	Only coastal states (with	Depending on spatial scope,	Only coastal states
	the exception of the ATS)	either exclusively coastal	
		states or both coastal states	
		and extra-regional states	
		(mostly distant water fishing	
		states)	
Institutional	Secretariat / RCU, COP /	Stand-alone bodies or FAO	Multi-agency partnership,
arrangements	inter-governmental	bodies;	under the leadership of an
	meeting.	International organizations	international organisation
	RACs in some	(with secretariat) or	Very few institutions
	Status depending on nature	COPs/MOPs (commonly	established (Benguela Current
	of relationship to UNEP	without secretariat)	Commission + Guinea soon)

The issue is more problematic when it comes to LME mechanisms. Given that their substantive coverage include, in principle at least, sectors and issues covered by the regulatory mandates of regional and / or global organisations and conventions, LMEs

_

However, many Regional Seas programmes have adopted Oil spills / Emergency protocols, which are also a topic in the framework of IMO's mandate. In some cases, RACs have been created to deal with this issue and are run or supported by IMO.

can only overlap with existing governance mechanisms, except in areas where a geographical gap exists (a marine area where there is no RFB nor Regional Seas programme). In some cases, there is a risk of ineffectiveness since they were not designed with a clear idea on the governance component.

Participation

In case of differences in participation of regional oceans governance mechanisms – which is often the case – decisions of one mechanism may not be applicable to all participants in other relevant mechanisms. For instance, the Russian Federation is a Member of NEAFC but not of the OSPAR Commission. Even though both bodies have essentially the same spatial mandate, decisions by the OSPAR Commission are not applicable to the Russian Federation.

Institutional arrangements

The variety of institutional arrangements is a key pattern of regional oceans governance mechanisms, usually designed to match specific contexts and objectives. This applies equally to the Regional Seas programmes, the RFBs and the LME mechanisms.

3.6.2. Successes and challenges of existing regional oceans governance mechanisms

Advantages of the regional approach in general

Because "not every international environmental problem needs to be dealt with on a global level" (Alheritiere 1982), the regionalisation of international environmental law has emerged as one of the most important legal trends in recent years. In terms of marine and coastal issues, it has mainly been taking place within the Regional Seas programmes, RFBs and more recently within LME mechanisms. Compared with the global approach of oceans management, the added value of regional oceans governance mechanisms can be summarised by the watchwords: "closer, further, faster". Indeed, they first take the uniqueness of a marine ecosystem or a fish stock into account, applying appropriate legal and management tools. They go beyond general principles to fight specific threats to nearby marine areas – whether these are, e.g., oil spills from ships or land-based wastewater pollution – and manage specific regional fisheries. Moreover, regional arrangements can surpass global protection requirements. Last and more generally, the regional approach often makes cooperation easier and faster than does a global one, where more diverse stakeholders with more contrasted interests make negotiations thornier.

Successes and challenges of the Regional Seas programmes

Since it was launched in 1974, the UNEP RSP has been proven to be attractive, as demonstrated by the almost 150 states participating across 18 regions, making it one

of the most comprehensive initiatives for the protection of the marine and coastal environment. Aimed at bringing together countries bordering a given ecosystem in concerted actions to protect the marine and coastal environment, the Regional Seas programmes are now well established in the oceans governance landscape. As noted in the Global Strategic Review of the Regional Seas Programme (Ehler 2006), "the RSP, its conventions and protocols, and action plans have provided a forum for equitable participation by Member States in management processes of major seas of the world. It has promoted the idea of a "shared sea," and has helped place marine and coastal management issues on the political agenda and supported the adoption of environmental laws and regulations. For some Member States in some regions, the RSP is the only entry point for environmental concerns. It has encouraged and provided assistance for capacity building for marine and coastal management". Table 3.6 provides an overview of what Regional Seas programmes consider their most significant accomplishments.

The review further remarks that "substantial progress has been made over the past 30 years in addressing the problems of the world's oceans through the Regional Seas Programme and other global agreements and activities. There is convincing evidence that better management in some areas has cleaned up beaches and bathing waters and made seafood safer to eat". It is however difficult to precisely attribute observed progress in environmental conditions to a particular endeavour such as the RSP.

"Many of the problems identified decades ago have not been resolved, and some are worsening. (...) Although many Regional Seas programmes have made a positive difference, many have failed to solve the problems they were designed to solve" (Ehler 2006). Several factors currently limit the effectiveness of the Regional Seas programmes in tackling marine and coastal challenges. Table 3.7 provides an overview of what Regional Seas programmes consider their main shortcomings. First, the implementation of regional agreements is far from systematic and comprehensive. The most glaring example is the disconnection between the number of regional agreements aimed at preventing land-based pollution and the persistence, and even worsening, of the problem. Many reasons, often cumulative, can explain this situation, including the lack of political will, political instability in some states or weak enforcement mechanisms. The First Inter-Regional Programme Consultation identified "the lack of necessary interaction with the fisheries sector and other socioeconomic sectors" as one of the "most fundamental problems hampering the implementation of the respective Regional Seas programmes" (UNEP, 2001).

¹⁴⁹ The Hague, 24-26 June 1998.

During the 1992 Earth Summit, States considered that land-based activities contributed to "70 per cent of marine pollution" (Agenda 21, Chapter 17, §17-18). It is now estimated that up to 80 per cent of marine pollution comes from land-based sources: United Nations General Assembly, Oceans and the law of the sea, Report of the Secretary-General, 11 April 2011, §154.

Table 3.6: Major accomplishments of the Regional Seas programmes according to a self-evaluation (Ehler 2006)

Accomplishments of RS programmes	No. of programmes
Developing Regional/National Plans of Action for Land- Based Sources of Marine Degradation	12
Developing Oil Spill Contingency Plans	8
Completing a Regional Plan of Action	5
Reporting on State of Marine Environment	5
Implementing Ballast Water Programme	5
Monitoring Contaminants	5
Integrated Coastal Management Training	4
Integrated Water Resources Management Training	3
Marine Protected Area Plan	3
Public Awareness Programme	3
Focal Point for Coral Reef Activities	2
Habitat Degradation Plan	2

Although it is hazardous to draw a general picture, many Regional Seas programmes are facing important financial shortfalls. In East Asian Seas for instance, COBSEA's "financial situation continues to be critical, the core expenditures of the Secretariat are larger than that of the annual income from countries contributions to the Trust Fund and UNEP, as an interim emergency measure, pays for the difference". ¹⁵⁰ In the Mediterranean, a "serious financial deficit (...) had accumulated over the years ¹⁵¹: the contribution of the regional Trust Fund to the RACs' budget already dropped around 20% (Rochette and Billé 2012a) and an extended functional review of the regional system, suggesting options to achieve financial sustainability, was discussed during

Twenty-first Meeting of the Coordinating Body on the Seas of East Asia (COBSEA), Report of the UNEP Executive Director on the implementation of the East Asian Seas Action Plan 2009 - 2012, Bangkok, Thailand, 26 March 2013, UNEP/DEPI/COBSEA IGM 21/3, §8: 8.

UNEP/MAP, Report of the 17th Ordinary Meeting of the Contracting Parties to the Convention for the Protection of the Marine Environment and the Coastal Region of the Mediterranean and its Protocols, Paris (France), 8-10 February 2012, UNEP(DEPI)/MED IG.20/8, 14 February 2012, §21.

the last COP to the Barcelona Convention in December 2013. In the same manner, 6 of the 10 Contracting Parties to the Nairobi Convention did not contribute to the Regional Trust Fund in 2012.¹⁵² In the Wider Caribbean, despite "a significant improvement in payment" in 2012, there is still a "continued accumulation of arrears" which "negatively impacts on the ability of the Secretariat to coordinate its activities". This lack of adequate funding often holds up the implementation of agreements and activities.

In particular, despite the adoption of several action plans and legal agreements, many Regional Seas programmes still have the same institutional framework as when they were created, with limited financial and human resources. Consequently, the necessary coordination, assistance and support to states in implementing the regional commitments and agreements are hardly provided by the secretariats, which are almost fully caught up in administrative issues (Ehler 2006). This hampers crucial, higher level strategic and political work as well as the provision of technical and legal assistance — one of the reason of the weak implementation of some regional agreements (Rochette and Billé 2013).

Table 3.7: Major shortcomings of the Regional Seas programmes according to a selfevaluation (Ehler 2006)

Shortcomings of RS programmes	No. of programmes
Lack of Human/Financial Resources	8
Delays in Ratifying/Implementing Conventions and Action Plans	4
Lack of National Implementation	2
Inability to Deal with Fisheries-Environment Conflicts	2
Inadequate Enforcement and Compliance	2
Lack of Information Exchange and Coordination	2

UNEP, Seventh Meeting of Contracting Parties to the Convention for the Protection, Management and Development of the Marine and Coastal Environment of the Western Indian Ocean (Nairobi Convention), Financial Report and Budget, Maputo, Mozambique, 10-14 December 2012, 27 November 2012.

UNEP/CEP, Report of the Executive Director on the implementation of the 2010-2012 work plan and budget of the Caribbean Environment Programme, Fifteenth Intergovernmental Meeting of the Action Plan for the Caribbean Environment Programme and Twelfth Meeting of the Contracting Parties to the Convention for the Protection and Development of the Marine Environment of the Wider Caribbean Region, Punta Cana, Dominican Republic, 25-27 October 2012, UNEP (DEPI)/CAR IG.33/INF.4, 4 October 2012.

Besides, whatever the level of support that may be provided by the regional frameworks, implementation is largely in the hands of states. However a number of them, especially in the developing world, still face structural difficulties. In many cases public administrations, be they national or local; do not have the capacity or the means to design and implement strong environmental policies, which clearly hampers the effectiveness of regional governance. Where states and administrations are relatively stronger, lack of coordination and even conflicting policies between sectoral policies are common obstacles to MEA implementation. Last, national capacities have not always been fully utilised by regional bodies.

Successes and challenges of RFBs

RFBs have become the primary vehicle for the conservation and management of transboundary and discrete high seas fish stocks. As regards straddling and highly migratory fish stocks, this was confirmed by article 8(1) of the Fish Stocks Agreement. Acknowledgement of the key role of RFBs is among other things reflected in the efforts of the international community since the entry into force of the Fish Stocks Agreement to establish new RFMOs towards ensuring full coverage of the high seas with RFMOs. The most recent negotiations to establish RFMOs related to the South Pacific - which led to establishment of the SPRFMO - and the North Pacific - which is expected to lead to the establishment of the NPFC in the near future. Also, at the time of writing, the Arctic Ocean coastal states were preparing for the signature of a declaration on central Arctic Ocean fisheries as well as the commencement of a broader process with the involvement of non-Arctic states and entities, aimed at the adoption of an instrument on central Arctic Ocean fisheries. 154 Gaps in full high seas coverage with RFMOs nevertheless remain, among other things in the Central and South-West Atlantic. Some regions also lack RFBs - whether RFMOs or advisory RFBs – with a mandate over joint stocks, ¹⁵⁵ for instance in the Red Sea and the Gulf of Aden. 156

Other successes of RFBs are the pro-active efforts of many RFBs to address the impacts of bottom-fisheries on the marine environment and to more broadly consider impacts of fisheries on ecosystems as a whole – rather than just target species – and to also formally embrace the EAF by adjusting their institutive instruments.

RFBs face a considerable number of challenges, which are listed below.¹⁵⁷ So-called 'root challenges' are listed separate from other challenges. Some of these are more generic problems that other international bodies are often confronted with as well. As the performance of RFBs has suffered and continues to suffer from all these

See the Chairman's Statement on the 'Meeting on Arctic Fisheries' held at Nuuk, Greenland, 24-26 February 2014, available at <naalakkersuisut.gl/en/Naalakkersuisut/Press-Statements/2014/02/Arktisk-hoejsoefiskeri>.

See Table 2.1 in subsection 2.3.3.

See note 107 above.

See; *inter alia*, UNGA Res 67/79, of 11 December 2012; 'The Future We Want', note 9 above, paras 168-173; and Lugten 2010; 7.

challenges, various processes – including RFB performance assessments and revisions of the constitutive instruments of RFBs – have been and are undertaken to address these challenges. ¹⁵⁸

Challenges

- (a) Over-exploitation of target species and implementing a precautionary approach to fisheries management, among other things due to overcapacity and subsidies:
- (b) Allocating fishing opportunities and the so-called 'conservation burden' (Hanich and Ota 2013);
- (c) Illegal, unreported and unregulated (IUU) fishing, including dealing with new entrants, monitoring, control and surveillance (MCS) and ensuring compliance;
- (d) Scientific research, data gathering and data sharing on target species and on what is necessary to pursue EAF;
- (e) Implementing EAF, among other things in relation to by-catch of non-target species (fish and non-fish; e.g. large-scale pelagic drift-nets); discarding of target and non-target species; impacts on benthic habitats; other unsustainable fishing practices (e.g. dynamite and cyanide fishing); and lost and discarded fishing gear and packaging material (ghostfishing);
- (f) Cooperation and coordination with other RFBs;
- (g) Limited budgets of RFB secretariats, where relevant; and
- (h) Mandates of RFBs are inherently limited and do not allow them to deal with other human activities impacting on fisheries (e.g. coastal zone development, marine pollution (including marine debris) and global climate change) or even with some fisheries issues (e.g. subsidies).

Root challenges and problems

.

(a) Fish stocks are common resources that move around freely, unhindered by maritime boundaries:

(b) Similar to other transboundary issues, the conservation and management of transboundary fish stocks – and discrete high seas fish stocks – is constrained by the consensual nature of international law; meaning that states cannot be bound against their will. States are commonly reluctant to transfer powers to international bodies - in particular in the compliance domain – as these powers can also be used against them. This allows 'free rider' states to benefit from weak international law and institutions. RFBs are no exception in this regard and are only as strong as their members allow them to be; and

158

RFBs that have undertaken such performance assessments have commonly made the reports available on their websites. See 'The Future We Want', note 9 above, at para. 172; and "Performance Reviews by Regional Fishery Bodies: Introduction, Summaries, Synthesis and Best Practices. Volume I: CCAMLR, CCSBT, ICCAT, IOTC, NAFO, NASCO, NEAFC" (FAO Fisheries and Aquaculture Circular No. 1072 (2012)).

(c) In particular developing states do not have sufficient resources (financial and otherwise) to discharge their international obligations and commitments.

Successes and challenges of LME mechanisms

As Mahon *et al.* (2009) note, "the LME concept (...) has had a global impact on how projects to address (...) problems are developed and funded. (...) The LME concept has provided a rallying point for countries to cooperate in dealing with problems relating to the utilization of transboundary resources".

LME mechanisms have been instrumental in strengthening regional ocean governance in several ways. First, they have generated significant advances in the scientific knowledge of the marine environment and a wealth of useable scientific information (Bensted-Smith and Kirkman, 2010). This has been the basis for the development of robust, comprehensive and accessible assessments through the TDAs.

Second, they have invested a lot of resources in capacity building, which is badly needed. For instance, no less than 80 capacity building workshops were organized within the framework of the Guinea Current Large Marine Ecosystem (GCLME) project (Susan and Honey 2013).

Third, although sometimes competing with other regional bodies to find their 'ecological niche', LME mechanisms also stimulated regional cooperation to some extent, bringing together regional stakeholders for various meetings and occasioning discussions that would otherwise not have taken place. This may include RFBs and Regional Seas programmes, but also non-governmental actors. In that sense, LME mechanisms have served as regional platforms for exchange of views and experiences.

Last, although it is difficult to evaluate precisely, it seems that LME mechanisms may have played a catalytic role in some cases, especially by pushing the Regional Seas programmes towards more strategic and action-oriented processes, and by inciting RFBs to more explicitly and effectively take biodiversity into account and implement an EAF. For example SAP-Med and SAP-Bio in the Mediterranean led to internalization of these actions in the MAP and to a wider partnership of actors implementing these strategic action programmes. The CCLME project also supported action by the SRFC and CECAF.

On the other hand, LME mechanisms today face a number of crucial challenges. The modules approach generates a first range of problems. We concur with Mahon et al. (2009), noting that:

(a) There remains a "lack of clarity as to exactly what is contained in the modules. They appear to be mixed and have fuzzy boundaries";

- (b) "The compartmentalization in the LME approach implies that the science activities, especially the productivity module, stand-alone from governance, rather than in support of it"; and
- (c) "It perpetrates the perception that governance cannot take place without first carrying out a great deal of scientific research".

As noted by Bensted-Smith and Kirkman (2010), "most GEF LME projects invest predominantly in applied research, feasibility assessments, plans and management recommendations, and in training". Funding for more concrete, game-changing activities leading to changes in actual practices has been scarcer, which is a limit especially in least developed countries where governance is weak and domestic sources of funding meagre. As of today multiple phases of GEF funding are usually needed.

Second, while LME 'champions' (especially the GEF Secretariat and NOAA) claim that "the projects are country driven" (Sherman and Hempel 2008), they are still being criticized for a top-down approach in which neither states nor regional bodies really have a say. Their scientific basis and hence the design of their boundaries have been developed by NOAA's scientists, while the progressive funding of LME projects by the GEF under its International Waters focal area follows a somewhat mechanical approach: the formal and procedural requirements and procedures, such as official endorsement by recipient countries, do not guarantee that national demand and ownership receive the attention and weight they deserve. For instance, the terminal evaluation of the GCLME project notes that "despite strong political support for the GCLME project and creation of the GCC, the evaluation has identified country cravenness and ownership as a weakness in this project, associated with lack of empowerment of national structures, and low visibility of the project in countries without a demonstration project or RAC" (Humphrey and Gordon 2012). Further, even when states are adequately involved, "the very large geographic scale and association with GEF lead LME programmes to concentrate on the national and regional levels of governance, without necessarily connecting to sub-national and local levels. Thus, while there have been successes in institutionalising transboundary cooperation, impact on the ground may be constrained by deficiencies in the rest of the multi-level, multi-sectoral governance system in each country, which LME projects rarely analyse or strengthen adequately" (Bensted-Smith and Kirkman, 2010).

Third, LMEs have so far materialized mainly through GEF projects. The issue of financial sustainability of the LME approach therefore needs to be raised. Duda and Sherman (2002) promote the periodic updating of TDAs and SAPs, and Sherman and Hempel (2008) affirm that "from year 1, the GEF supported projects move toward the goal of self-financing of the ecosystem assessment and management process by year 10". So what happens in practice once an LME project ends? While there is a tendency to follow up with second phases, what is the future of the LME approach in regions where two consecutive GEF projects (lasting for 10 years) have already been funded? Given the very nature of the GEF, successive funding phases cannot be a general answer to the sustainability issue, neither in space nor in time: the risk of

TDAs becoming obsolete after the completion of the GEF project is hence real. The necessary updating process of knowledge and analysis cannot be ensured in a systematic way if no governance mechanism is clearly in charge. The issue of sustainability and effective implementation is even more serious in the case of SAPs, where the responsibility to implement each action identified is usually not allocated to a particular agency or stakeholder.

A fourth challenge is therefore to identify who may take over once the TDA and SAP have been produced and the project terminated. Some issues addressed by TDAs and SAPs are handled by existing regional bodies whose mandates are fragmented and whose geographical scopes do not necessarily fit with LMEs delimitations (with some exceptions such as in the Mediterranean). Therefore, there may be a temptation to create new regional bodies ex nihilo, with an integrated mandate which makes them able to implement the ecosystem approach. But setting up new bodies through international political and legal processes is complex and may take many years, which is not necessarily compatible with the GEF project approach. The creation of the BCC shows that it is nevertheless possible. Its planned funding by members will need to be scrutinized. The appropriation of the TDA by the Mediterranean Regional Seas programme is another interesting option.

The governance issue is fundamental because of the progressive shift from an essentially scientific approach primarily oriented towards the own needs of NOAA, towards what is nowadays closer to an investment guide for a variety of international and national agencies (Bensted-Smith and Kirkman, 2010). The situation is therefore radically different from that of the Regional Seas programmes, where implementation of agreed action plans and work programmes is coordinated and monitored by an existing, designated secretariat or coordinating unit.

On the whole, the LME mechanisms offer a robust scientific basis for action but face a critical governance and implementation challenge – the very challenge already faced by the Regional Seas programmes and the RFBs. The LME concept was developed and put forward by scientists (mainly oceanographers) who do not seem to have fully anticipated governance and policy issues: hence the strong scientific component but also the root cause of today's difficulties. And the needed focus over the next few years.

Conclusions

It should first be highlighted that regional oceans mechanisms are sectoral by construction. This is clearly the case for RFBs, but also for Regional Seas programmes which, however multi-sectoral in principle, are not competent over key economic sectors such as fisheries, mining and maritime transport for which they need to coordinate with other competent international organisations such as FAO and RFBs, ISA and IMO. While LME mechanisms aim to be cross-sectoral, in the reality of action it is hardly the case either because they are not yet operational from a governance point of view, or due to competing existing international bodies at the

global or regional level. In this context the implementation of EBM is challenging and in particular cumulative impacts are usually not taken into account. The objectives of each mechanism can therefore be undermined by other sectors/human activities. Cooperation and coordination are hence crucial if integrated governance based on sectoral mechanisms is to be achieved. The Madeira process initiated by the OSPAR Commission provides an example of how it may work.

Second, effectiveness of some regional oceans governance mechanisms is compromised by insufficient universal support, a consequence of the pacta tertiis principle. RFBs are an exception because the Fish Stocks Agreement recognizes them as the key vehicle for regional fisheries management.

Third, there are high inter-regional discrepancies, with some regions covered by much more powerful governance mechanisms than others. There are hence competitive (dis)advantages between regions, with no level playing field at the global level, and a frequent inability to effectively protect transboundary species and ecosystems or deal with transboundary impacts from bordering regions with less stringent regulations. Obviously strong efforts in just a few regions will still not prevent loss of marine biodiversity at the global level. One of the key patterns of such a discrepancy lies in funding.

3.6.3. Successes and challenges in cooperation and coordination between regional oceans governance mechanisms

It should first be underlined that despite the absence of a general framework and obligation to cooperate, in many cases cooperation and coordination between regional oceans governance mechanisms work quite well, which shows that it, is at least possible. Moreover, in spite of the absence of an explicit strategy on that sensitive issue, LME mechanisms have entered this rather over-crowded governance arena without disturbing on-going efforts. Some of the Regional Seas programmes and the RFBs have even managed to strengthen their activities making use of GEF LME projects. However, the issue will have to be addressed much more explicitly by the GEF in the near future if synergies are to be fully exploited.

More generally, it is clear that the main challenge of cooperation and coordination lies in the fact that the three layers of governance investigated in this paper have been conceived and designed successively and independently from one another, not as a bundle of complementary tools – which they should eventually be. And as rightly identified by UNEP (2001), "another potential constraint is the lack of any existing coordination and cooperation within countries between national sectors (ministries) dealing with fisheries and environmental protection. In some cases they jealously guard their "mandates" and they even act as adversaries rather than partners".

In practice, Ehler (2006) sarcastically notes that "from a management perspective, fish do not appear to live in the same sea as pollutants". Complementarity indeed does not mean that interests and logics necessarily converge at all times on all matters. For

instance RFBs may be more likely to optimise economic interests; or the Regional Seas programmes may be most interested in protection of non-target species and benthic habitats; or RFBs may complain about the lack of attention and action from the Regional Seas programmes on land-based sources of pollution, which negatively affect fisheries. The painful negotiations around the so-called Collaborative arrangement between OSPAR and NEAFC show that in practice such organisations often promote conflicting interests (Freestone et al., 2014). Here the absence of an obligation to cooperate and a clear framework to do so (beyond MOUs) is particularly problematic.

Last, it should be kept in mind that when considering RFBs and the Regional Seas programmes, we often talk about coordinating individually weak mechanism: they are short of resources to effectively implement their mandate, and states remain the key actors when it comes to concrete implementation of measures agreed at the regional level. Therefore, while cooperation and coordination are major issues, they should never overshadow the basic need to strengthen each mechanism in itself in the first place. As an illustration, even if the mandate to lead SAPs implementation was to be given to an increasing number of the Regional Seas programmes, some would hardly have the means and capacity to do so effectively.

4. Case-Studies

4.1. East Asia Region

4.1.1. East Asian regional oceans governance mechanisms

East Asian Regional Seas programmes

Coordinating Body of the Seas of East Asia (COBSEA)

COBSEA is the coordinating body of the Action Plan for the Protection and Development of the Marine and Coastal Areas of the East Asian Region (the East Asian Seas Action Plan), adopted in 1981. A UNEP-administered Regional Seas programme, it is however not established by an international convention. Its secretariat is based in Bangkok. Member countries¹⁵⁹ are Cambodia, People's Republic of China, Indonesia, Republic of Korea, Malaysia, Philippines, Singapore, Thailand and Viet Nam.

COBSEA adopted in 2007 a New Strategic Direction for 2008-2012. During these five years, it focused on the thematic areas of marine and land-based pollution, coastal and marine habitat conservation and management and response to coastal disasters. COBSEA addressed these areas through four inter-linked strategies: information management; national capacity building; strategic and emerging issues; and regional cooperation. The work of the COBSEA Secretariat includes:

- (a) Facilitation of the development and coordination of activities under the East Asian Seas Action Plan at national, sub-regional, regional and international levels in concert with other regional and international organisations;
- (b) Acting as a supervisory body in the implementation and assessment of projects and activities carried out under the purview of the COBSEA; and
- (c) Serving as a focus for collection and dissemination of information amongst member countries and between the EAS region and other regional seas and relevant international organizations.

Besides some limited activities supported by UNEP and the Swedish International Development Cooperation Agency (SIDA), and a small secretariat established thanks to member countries contributions, COBSEA has helped raising funds for a number of regional projects, but appears to be one of the weakest Regional Seas programmes, to the point that Bensted and Kirkman (2010) qualify its very existence as "tenuous". Its website 160 has not been updated for many years.

Northwest Pacific Action Plan (NOWPAP)

www.cobsea.org

⁵⁹ Australia joined in 1994 and later withdrew.

The Action Plan for the Protection, Management and Development of the Marine and Coastal Environment of the Northwest Pacific Region (the Northwest Pacific Action Plan, NOWPAP) was adopted in 1994 by four states, namely the People's Republic of China, Japan, the Republic of Korea and the Russian Federation, as a UNEP-administered Regional Seas programme. Its overall goal is "the wise use, development and management of the coastal and marine environment so as to obtain the utmost long-term benefits for the human populations of the region, while protecting human health, ecological integrity and the region's sustainability for future generations". The implementation of NOWPAP is financed mainly by contributions from the Members, which are all developed or emerging countries or countries with economies in transition.

The Intergovernmental Meeting (IGM), convened annually, is the high-level governing body of NOWPAP that provides policy guidance and makes decisions. At the Sixth Intergovernmental Meeting, the NOWPAP Members agreed in principle to establish a co-hosted NOWPAP Regional Coordinating Unit (RCU) in Toyama, Japan, and in Busan, Republic of Korea. Then, the NOWPAP Members reached an agreement regarding responsibilities for both the Toyama and Busan Offices at the Seventh Intergovernmental Meeting. The RCU Toyama and Busan Offices were established in November 2004.

The RCU is the nerve centre directing and promoting the NOWPAP activities. It has overall responsibility for the implementation of the NOWPAP Members' decisions regarding the operation of the Action Plan. The RCU maintains close contacts with and supports the work of the Regional Activity Centres (RACs). Establishing cooperative relationships with other international organisations is also an important mission of the RCU.

The geographical scope of NOWPAP covers the marine environment and coastal zones from about 121 degree E to 143 degree E longitude, and from approximately 33 degree N to 52 degree N latitude.

NOWPAP member countries established four Regional Activity Centres (RACs) in 2000-2002:

- (a) The Special Monitoring and Coastal Environment Assessment RAC (CEARAC, Toyama, Japan);
- (b) The Data and Information Network RAC (DINRAC, Beijing, People's Republic of China);
- (c) The Marine Environmental Emergency Preparedness and Response RAC (MERRAC, Daejeon, Republic of Korea); and
- (d) The Pollution Monitoring RAC (POMRAC, Vladivostok, Russian Federation).

The NOWPAP Regional Oil Spill Contingency Plan was adopted in 2003. The Memorandum of Understanding on Regional Cooperation regarding Preparedness and

Response to Oil Spills in the Marine Environment of the Northwest Pacific Region was signed in 2004/2005. NOWPAP Regional Action Plan on Marine Litter was adopted in 2007.

East Asian RFBs

Southeast Asian Fisheries Development Center (SEAFDEC)

SEAFDEC is an autonomous inter-governmental body established in 1967 by the Agreement Establishing the Southeast Asian Fisheries Development Center. The Agreement was amended in 1968 and 1994. The mandate of SEAFDEC as endorsed by the 41st Meeting of the SEAFDEC Council is "to develop and manage the fisheries potential of the region by rational utilization of the resources for providing food security and safety to the people and alleviating poverty through transfer of new technologies, research and information dissemination activities". It covers all fishery resources in the high seas, national waters and inland waters of member countries in Southeast Asia and contiguous high sea areas. The search area of the season of t

SEAFDEC comprises 11 Member Countries: Brunei Darussalam, Cambodia, Indonesia, Japan, Lao PDR, Malaysia, Myanmar, Philippines, Singapore, Thailand, and Vietnam.

The Center operates through the Secretariat located in Bangkok, Thailand, mandated to coordinate and oversee the general policy and planning of the Center, and acting as the focal point for channelling and implementing the decisions and resolutions of the SEAFDEC Council of Directors. The Council of Directors is the decision-making body of SEAFDEC and meets annually. Each member country is represented on the Council by one Director. The Secretariat also organises regular SEAFDEC meetings to obtain directives and guidance from the Member Countries on the operation of the organization, as well as regional technical consultations and meetings on issues as recommended by the Member Countries. SEAFDEC activities are guided by its Program Framework, adopted in April 2009, ¹⁶³ and it's Plan of Action on Sustainable Fisheries for Food Security for the Asian Region towards 2020, adopted in 2011. ¹⁶⁴

The Secretariat has four Technical Departments: Training; Marine Fisheries Research; Aquaculture; Marine Fishery Resources Development and Management.

-

¹⁶¹ Se

http://www.fao.org/fishery/rfb/seafdec/en

http://www.fao.org/fishery/rfb/seafdec/en

http://www.seafdec.org/index.php/publications/finish/47-outputs-from-the-asean-seafdec-conference/176-resolution-and-plan-of-action-on-sustainable-fisheries-for-food-security-for-the-asean-region-towards-2020

Asia-Pacific Fishery Commission (APFIC)

The Asia-Pacific Fishery Commission (APFIC) is an FAO Article XIV, advisory body. Its purpose is to promote the full and sustainable use of living aquatic resources through economically viable and environmentally sustainable policies, practices and operations and finding solutions to emerging regional fisheries issues that affect the member countries. This is done through awareness raising, policy formulation and advice, promoting sustainable fisheries management tools, preparing studies on the status and trends of the fish resources, implementing projects and training and building partnerships. The mandate includes marine, fresh and brackish water species, including coastal and high seas stocks.

The FAO regional Office for Asia and the Pacific (RAP) based in Bangkok, Thailand hosts the Secretariat for the APFIC and the FAO Senior Fisheries Officer based in RAP is the Secretary of the Commission. The Commission's biennial session is complimented with the Regional Consultative Forum Meeting (RCFM) which is attended by government officials of the member countries, projects staff, regional and intergovernmental fisheries bodies, and other UN organizations. The deliberations and recommendations of the RCFM feed into the decision-making and prioritization processes of the APFIC session.

APFIC's area of competence is the Asia-Pacific area, including the Bay of Bengal. It has 21 contracting governments: Australia, Bangladesh, Cambodia, China, France, India, Indonesia, Japan, Malaysia, Myanmar, Nepal, New Zealand, Pakistan, Philippines, Republic of Korea, Sri Lanka, Timor Leste, Thailand, United Kingdom, United States, and Vietnam. ¹⁶⁵

LME mechanisms

The East Asia region is home to 5 LMEs¹⁶⁶: South China Sea, Sulu Celebes Sea, Indonesia Sea, East China Sea, and Yellow Sea.

Yellow Sea Large Marine Ecosystem (YSLME)

The first phase of the GEF YSLME project, entitled "Reducing Environmental Stress in the yellow Sea Large Marine Ecosystem", was approved in 2002 and implemented by UNDP. It focused on transboundary issues and aimed at achieving ecosystem-based, environmentally sustainable management and use of the YSLME and its watershed by reducing development stress and promoting sustainable exploitation of

http://www.apfic.org/modules/tinycontent/index.php?id=27

The region is however at the crossroads of 14 LMEs: LME #34: Bay of Bengal, LME #36: South China Sea, LME #37: Sulu-Celebes Sea, LME #38: Indonesian Sea, LME #39: North Australian Shelf, LME #40: Northeast Australian Shelf/Great Barrier Reef, LME #41: East-Central Australian Shelf, LME #42: Vietnam Shelf, LME #43: Southw est Australian Shelf, LME #44: West-Central Australian Shelf, LME #45: Northw est Australian Shelf, LME #47: East China Sea, LME #48: Yellow Sea, LME #49: Kuroshio Current.

the ecosystem. The areas of activity included making fishing more sustainable, curbing pollution, protecting biodiversity and building capacity for ecosystem-based management. Involving China, the Republic of Korea and Japan, it delivered a TDA and SAP. A distinctive characteristic is the coordination mechanism which was established, known as the Yellow Sea Partnership, gathering UNDP and 12 other organisations, including NGOs and international bodies.

The 2nd phase of YSLME project was approved by the GEF Council in November 2012. The Project Framework Document submitted by UNDP was entitled "Reducing Pollution and Rebuilding Degraded Marine Resources in the East Asian Seas through Implementation of Intergovernmental Agreements and Catalysed Investments". It will receive a GEF project grant of USD 20 million among which the YSLME project will share USD 8.2 million.

South China Sea and Gulf of Thailand

The UNEP/GEF LME project entitled "Reversing Environmental Degradation Trends in the South China Sea and Gulf of Thailand" (SCSLME project) involved 7 coastal states bordering the South China Sea (Cambodia, China, Indonesia, Malaysia, Philippines, Thailand, and Vietnam). Planning commenced in 1996, the project became fully operational in February 2002 and ended in 2009. A consensus on the TDA and SAP was reached in 2002 but three more years were spent further developing the SAP by forming national committees responsible for the four components of the project: loss and degradation of coastal habitats; over-exploitation of fisheries; land-based pollution; and inadequate regional coordination.

Sulu-Celebes Sea

The UNDP/GEF "Sulu-Celebes Sea Regional Fisheries Management" project involves Indonesia, Malaysia and Philippines. It aims to improve the condition of fisheries and their habitats in the Sulu-Celebes Sea (Sulu-Sulawesi Marine Ecoregion) through an integrated, collaborative and participatory management at the local, national and tri-national levels. The goal of the project is to have economically and ecologically sustainable marine fisheries in the region for the benefit of communities who are dependent on these resources for livelihood and for the global community who benefit in the conservation of highly diverse marine ecosystems and its ecosystems services. The five expected outcomes of the project are:

- (a) Achievement of a regional consensus on transboundary priorities and their immediate and root causes by updating an earlier Transboundary Diagnostic Analysis (TDA) for the region and focusing on unsustainable exploitation of fisheries;
- (b) Agreement on regional and national legal, policy and institutional reforms for improved fisheries management through the formulation of a Strategic Action Program (SAP), which will build on the existing Conservation Plan for the Sulu-Sulawesi Marine Ecoregion;

- (c) Strengthening of institutions and introduction of reforms to catalyse implementation of policies on reducing overfishing and improving fisheries management. The primary target for institutional strengthening is the Sulu-Sulawesi Marine Ecoregion Tri-National Committee and its Sub-Committees, in particular the Sub-Committee on Sustainable Fisheries;
- (d) Increased fish stocks of small pelagic through the implementation of best fisheries management practices in demonstration sites; and
- (e) Capture, application and dissemination of knowledge, lessons and best practices within the region and other LMEs.

The project began in June 2010 with the Project Management Office located at the National Fisheries Research and Development Institute-Bureau of Fisheries and Aquatic Resources, Quezon City, Philippines.

East China Sea

The East China Sea LME has not yet been the subject of a GEF LME project therefore does not have a TDA or SAP.

Indonesia Sea

The Indonesia Sea LME has not yet been the subject of a GEF LME project, therefore does not have a TDA or SAP.

Partnerships in Environmental Management for the Seas of East Asia (PEMSEA)

PEMSEA is a partnership arrangement involving various stakeholders of the Seas of East Asia, including national and local governments, civil society, the private sector, research and education institutions, communities, international agencies, regional programmes, financial institutions and donors. It is the regional coordinating mechanism for the implementation of the Sustainable Development Strategy for the Seas of East Asia.

Originally a GEF/UNDP/IMO project on marine pollution prevention initiated in 1993 (hence not an LME project *per se*), later supported by consecutive phases of GEF funding, PEMSEA eventually gained legal personality as an international organisation in 2009. This formally solves the sustainability issue related to the original project approach, but does not provide means for PEMSEA's financial sustainability beyond the third phase of GEF support.

The objectives of PEMSEA are:

(a) To strengthen consensus among partners on approaches and strategies for addressing the identified threats to the environment and sustainable development of the Seas of East Asia;

- (b) To build confidence among partners through collaborative projects and programmes;
- (c) To achieve synergies and linkages in implementing the SDS-SEA among partners; and
- (d) To reduce in-country and regional disparities in capacities for sustainable coastal and ocean development and management.

PEMSEA's geographic coverage includes the LMEs of the East Asian region: the yellow Sea, East China Sea, South China Sea, Sulu Sea, Celebes Sea and Indonesian Seas. They are semi-enclosed with a total sea area of 7 million km², a coastline of 234,000 km and a total watershed area of about 8.6 million km².

Table 4.1: Main features of the regional oceans governance mechanisms in the East Asian Region

	Name	Contracting Parties / Participating Countries	Status	Mandate	Geographical coverage
	COBSEA	Australia, Cambodia, People's Republic of China, Indonesia, Republic of Korea, Malaysia, Philippines, Singapore, Thailand, Viet Nam	UNEP-administered Regional Seas programme	East Asian Seas Action Plan Strategic Direction for 2008- 2012: marine- and land-based pollution, coastal and marine habitat conservation and management and response to coastal disasters	East Asia Seas Region
Regional Seas Programmes	NOWPAP	People's Republic of China, Japan, Republic of Korea, Russian Federation	UNEP-administered Regional Seas programme	Northwest Pacific Action Plan Overall goal: "the wise use, development and management of the coastal and marine environment so as to obtain the utmost long-term benefits for the human populations of the region, while protecting human health, ecological integrity and the region's sustainability for future generations" Regional Oil Spill Contingency Plan Memorandum of Understanding on Regional Cooperation regarding Preparedness and Response to Oil Spills in the Marine Environment of the Northwest Pacific Region	Marine environment and coastal zones from about 121 degree E to 143 degree E longitude, and from approximately 33 degree N to 52 degree N latitude

				Regional Action Plan on Marine Litter Develop and manage the	
odies	SEAFDEC	Brunei Darussalam, Cambodia, Indonesia, Japan, Lao PDR, Malaysia, Myanmar, Philippines, Singapore, Thailand, and Vietnam	Autonomous intergovernmental body	fisheries potential of the region by rational utilization of the resources for providing food security and safety to the people and alleviating poverty through transfer of new technologies, research and information dissemination activities	All fishery resources in the high seas, national waters and inland waters of member countries in Southeast Asia and contiguous high sea areas
Regional Fishery Bodies	APFIC	Australia, Bangladesh, Cambodia, China, France, India, Indonesia, Japan, Malaysia, Myanmar, Nepal, New Zealand, Pakistan, Philippines, Republic of Korea, Sri Lanka, Timor Leste, Thailand, United Kingdom, United States, Vietnam	FAO Article XIV advisory body	Promote the full and sustainable utilization of living aquatic resources through economically viable and environmentally sustainable policies, practices and operations and finding solutions to emerging regional fisheries issues that affect the member countries	Asia-Pacific area, including the Bay of Bengal

	YSLME	People's Republic of China, Republic of Korea, Japan	UNDP / GEF project 2002-2007 2 nd phase about to start	Achieving ecosystem-based, environmentally sustainable management and use of the YSLME and its watershed by reducing development stress and promoting sustainable exploitation of the ecosystem	Marine and coastal areas of the People's Republic of China, Republic of Korea, Japan
Large Marine Ecosystem mechanisms	South China Sea and Gulf of Thailand LME	Cambodia, China, Indonesia, Malaysia, Philippines, Thailand, and Vietnam	UNEP/GEF LME project 2002-2009	Reversing Environmental Degradation Trends in the South China Sea and Gulf of Thailand	Coastal and marine areas of Cambodia, China, Indonesia, Malaysia, Philippines, Thailand, and Vietnam
	Sulu-Celebes Sea LME	Malaysia, Philippines, Indonesia	UNDP / GEF LME project 2010- ?	Improve the condition of fisheries and their habitats in the Sulu-Celebes Sea (Sulu-Sulawesi Marine Ecoregion) through an integrated, collaborative and participatory management at the local, national and tri-national levels	Coastal and marine areas of Malaysia, Philippines, Indonesia
	PEMSEA	Brunei Darussalam, Cambodia, PR China, DPR Korea, Indonesia, Japan, Lao PDR, Malaysia, Myanmar, Philippines, RO Korea, Singapore, Taiwan, Thailand, Timor-Leste and Vietnam	International organisation since 2009	Regional coordinating mechanism for the implementation of the Sustainable Development Strategy for the Seas of East Asia	The LMEs of the East Asian region: the yellow Sea, East China Sea, South China Sea, Sulu Sea, Celebes Sea and Indonesian Seas

4.1.2. Cooperation and coordination between East Asian regional oceans governance mechanisms

Cooperation and coordination between East Asian Regional Seas programmes and RFBs

While little information is available on this issue, it is worth noting that NOWPAP members have explicitly asked NOWPAP RCU not to get involved in fisheries related issues, which is no incentive for NOWPAP to work more closely with SEAFDEC and APFIC.

Cooperation and coordination between East Asian Regional Seas programmes and LME mechanisms

The institutional complexity in the region translates into a cooperation and coordination deficit between the two Regional Seas programmes and the LME mechanisms. For instance PEMSEA's geographical definition of the Seas of East Asia is different from that of COBSEA. In addition, despite NOWPAP and YSLME having worked in collaboration, the envisaged creation of a Yellow Sea Commission gathering the Republic of Korea, People's Republic of China and Japan is a challenge to NOWPAP who will have to find and negotiate a role in it.

In the case of the GEF South China Sea LME project, COBSEA played a key role in securing the USD 32 million grants but was hardly involved substantially at the beginning, although cooperation seems to have increased as the project was implemented. Nevertheless, as noted by Bensted and Kirkman (2010), the final report of the SCSLME project mentioned that COBSEA may take responsibility for oversight of the implementation of the SAP, but nothing was planned for this to happen.

Cooperation and coordination between East Asian RFBs and LME mechanisms

An example of good cooperation is the concept of "fisheries refugia" developed and promoted by the SCSLME project, in partnership with FAO and SEAFDEC, culminating in the publication of regional guidelines for their establishment as part of the ASEAN/SEAFDEC regional guidelines for implementing FAO's CCRF.

Lessons learned and conclusion

The East Asian region is a telling example of organisational complexity with regard to regional ocean governance. The two Regional Seas programmes and two RFBs are complemented with a high density of LMEs, some of them still being purely ecological concepts while others have been the subject of a GEF LME project producing a TDA and SAP. To make it more complex, some GEF projects covered two LMEs with one not being part of the region in the PEMSEA sense (like the South China Sea and Gulf of Thailand LME project), while PEMSEA was originally a GEF costal management project and not an LME project, and eventually became an additional international organisation. The potential Yellow Sea Commission, emerging from the YSLME project with NOWPAP and RFBs pre-existing, is an additional example of questionable addition of layers of institutions.

The East Asian region also shows what happens with TDAs and SAPs when there is no 2nd phase for a GEF LME project: not much. The South China Sea and Gulf of Thailand LME

project based its sustainability strategy on the assumption that once information would be available and an action plan ready, implementation would follow. This did not materialize, especially not within the framework of a weak Regional Seas programme such as COBSEA.

4.2. West, Central and South Africa Region

4.2.1. West, Central and South Africa regional oceans governance mechanisms

The Regional Seas programme for Western, Central and Southern Africa

The Convention for cooperation in the protection and development of the marine and coastal environment of the West and Central African Region was adopted in 1981, amended in 2008 to rename it Convention for Cooperation in the Protection, Management and Development of the Marine and Coastal Environment of the Atlantic Coast of the West, Central and Southern Africa Region (the Abidjan Convention) and to include South Africa. A Protocol concerning cooperation in combating pollution in cases of emergency was adopted in 1981, and entered into force in 1984, and a Protocol concerning the Cooperation in the Protection and Development of the Marine and Coastal Environment from Land-Based Sources and Activities (LBSA) in the Western, Central and Southern Africa Region was adopted in June 2012.

The region went through a period during which implementation of the Convention and the protocol were held up by a number of factors, most of them related to a lack of adequate funding and political commitment. The regional system is now revitalized and several activities are currently undertaken, including a project to elaborate a new protocol dedicated to the prevention of the pollution from offshore oil and gas activities.

The Abidjan Convention applies to the waters within jurisdiction¹⁶⁷ of regional states, from Mauritania to South Africa. 16 countries have ratified the Convention so far: Benin, Cameroon, Côte d'Ivoire, Gabon, Gambia (The), Ghana, Guinea, Guinea-Bissau, Liberia, Mauritania, Nigeria, Senegal, Sierra Leone, Republic of Congo, South Africa and Togo.

RFBs

Fisheries Committee for the Eastern Central Atlantic (CECAF)

The Fishery Committee for the Eastern Central Atlantic (CECAF) was established in 1967, by Resolution 1/48 adopted by the FAO Council. As a body created under Article VI (2), of the FAO constitution, CECAF has an advisory nature. In spite of this, CECAF has, throughout its history, not only studied the fisheries and the fished stocks in its area of competence, but it has, as well, formulated and recommended specific management measures to be implemented by its members. The Secretariat is provided by the FAO Regional Office for Africa, based in Accra, Ghana.

CECAF is composed of a Committee and a scientific sub-committee (SSC) that should meet alternately every two years. The SSC is supported by several *ad-hoc* working groups, supported through extra budgetary funding. Although technical working groups have continued to meet in recent years, the Committee and SSC have not met since 2011 due to

_

Article 1.

budgetary and institutional constraints. Despite its current institutional problems, throughout history CECAF has played an important role in regional cooperation and capacity development for fisheries management in the West African region, providing catch statistics though FAO, advice on the state of stocks and fisheries, harmonized management measures etc.

The Convention applies to the Eastern Central Atlantic between Cape Spartel and the Congo River, covering both waters under national jurisdiction and high seas.

CECAF has 34 members, including 22 coastal states – Angola, Benin, Cameroon, Cape Verde, Congo, Congo Democratic Republic, Côte d'Ivoire, Equatorial Guinea, Gabon, Gambia, Ghana, Guinea, Guinea Bissau, Liberia, Mauritania, Morocco, Nigeria, Sao Tome and Principe, Senegal, Sierra Leone, Spain and Togo – 11 non-coastal states – Cuba, France, Greece, Italy, Japan, Korea Republic, Netherlands, Norway, Poland, Romania and the United States – and the EU.

The Sub Regional Fisheries Commission (SRFC)

The Convention establishing the Sub Regional Fisheries Commission (SRFC) as an advisory body was adopted in 1985 to harmonize the long-term policies of Member States in the preservation, conservation and exploitation of the fisheries resources for the benefit of the respective populations and to strengthen cooperation among members. The Permanent Secretariat, based in Dakar, Senegal, is the executive body in charge of the implementation of the decisions taken by the Conference of Ministers.

SRFC has developed legally binding agreements to which the members have individually become signatory parties, e.g. in relation to minimum standards for access agreements, which contains also binding measures in relation to fisheries management in general.

The Convention applies to the marine waters under national jurisdiction of the 8 Contracting Parties: Cape Verde, Gambia, Guinea, Guinea-Bissau, Mauritania, Senegal, and Sierra Leone. 169

Fishery Committee for the West Central Gulf of Guinea (FCWC)

The Fishery Committee for West Central Gulf of Guinea (FCWC) was established in July 2006. The Convention for the Establishment of the Fishery Committee was then adopted in 2007 and a Secretariat, based in Tema, Ghana, was established in 2008.

The Convention applies to the marine waters under national jurisdiction of the 6 Contracting Parties – Liberia, Togo, Nigeria, Ghana, Côte d'Ivoire, and Benin¹⁷⁰ – and to all living marine resources, without prejudice to the management responsibilities and authorities of other competent fisheries management organizations or arrangements in the area.¹⁷¹

Regional Fisheries Committee for the Gulf of Guinea (COREP)

http://www.fao.org/fishery/rfb/srfc/en

http://www.fao.org/fishery/rfb/srfc/en

http://www.fcwc-

¹⁶

fish.org/index.php?option=com_content&view=category&layout=blog&id=104&Itemid=483

http://www.fao.org/fishery/rfb/fcwc/en

Established by the Convention concerning the regional development of fisheries in the Gulf of Guinea adopted in June 1984, the Regional Fisheries Committee for the Gulf of Guinea (COREP) aims at collecting scientific data and harmonizing fisheries policy and legal frameworks of parties.

The Convention applies to the national waters and inland waters of the 7 Contracting Parties: Angola, Cameroun, Congo, Democratic Republic of Congo, Equatorial Guinea, Gabon, Sao Tomé and Principe. 172

Ministerial Conference on Fisheries Cooperation among African States Bordering the Atlantic (ATLAFCO)

The Atlantic Regional Convention for Fisheries Cooperation establishing the Ministerial Conference on Fisheries Cooperation among African States Bordering the Atlantic (ATLAFCO) was adopted in July 1991 in order to promote and strengthen the regional cooperation on fisheries development and the coordination and harmonisation of efforts and capacities of stakeholders for the conservation and exploitation of fisheries resources. Since the establishment of ATLAFCO the Secretariat was hosted by the Ministry of Agriculture and Marine Fisheries of Morocco. Since March 2012 a new building is available to host the Secretariat in Rabat, Morocco.

The Convention applies both to high seas and waters under national jurisdiction. Contracting Parties are Angola, Benin, Cameroon, Cape Verde, Congo, Côte d'Ivoire, Democratic Republic of the Congo, Equatorial Guinea, Gabon, Gambia, Ghana, Guinea, Guinea-Bissau, Liberia, Morocco, Mauritania, Namibia, Nigeria, Sao Tome and Principe, Senegal, Sierra Leone and Togo. 173

Other RFBs

Beyond the abovementioned RFBs, there are also organisations which have a specific mandate in areas of high seas bordering national waters of West, Central and Southern African countries – including the SEAFO, the WECAFC, and the ICCAT.

LME mechanisms

Guinea Current Large Marine Ecosystem (GCLME)

Launched following a pilot phase ended in 1999, the GCLME project was funded by the GEF and implemented by UNEP and UNDP from 2003 to June 2012. The Aimed at combating living resources depletion and coastal area degradation in the region covering Angola, Benin, Cameroon, Republic of Congo, Côte d'Ivoire, Democratic Republic of Congo, Equatorial Guinea, Gabon, Ghana, Guinea, Guinea Bissau, Liberia, Nigeria, Sao Tome and Principe, Sierra Leone and Togo, the project had 5 components:

_

http://www.fao.org/fishery/rfb/corep/en

http://www.comhafat.org/def.asp?codelangue=23&info=1062&his=1

[&]quot;The project was intended to be implemented over five years. It was extended four times, with the final extension to June 2012 leading to an operational phase of seven and a half years. The project was suspended between 2007 and 2008 as a result of irregularities" (Humphrey and Gordon 2012).

- (a) Finalizing the SAP and developing sustainable financing mechanism for its implementation;
- (b) Recovery and sustainability of depleted fisheries and living marine resources including mariculture;
- (c) Planning for biodiversity conservation, restoration of degraded habitats and developing strategies for reducing coastal erosion;
- (d) Reducing land and sea-based pollution and improve water quality; and
- (e) Regional coordination and institutional sustainability.

The LME covered the EEZ of the participating countries. 175

An Interim Commission of the Guinea Current Large Marine Ecosystem (ICGCLME) was established in 2006 and a Regional Coordinating Unit created to serve as a Secretariat. 6 Regional Activity Centres (RACs), addressing marine productivity, fisheries, environmental information management, pollution, risk, and oil spill contingency and emergency response, were also created. However, the final evaluation of the LME project highlighted "the weak performance of RACs" and, more broadly, identified "country drivenness and ownership as a weakness in this project, associated with lack of empowerment of national structures, and low visibility of the project in countries without a demonstration project or RAC" (Humphrey and Gordon 2012).

In order to continue the efforts made during the project, the Ministerial Committee of the ICGCLME decided in May 2012 to establish the Guinea Current Commission (GCC) by a protocol to the Abidjan Convention. In this context, Contracting Parties to the Abidjan Convention adopted in 2012 Decision CP/10.14, urging the Secretariat of the Convention, , in collaboration with UNEP, FAO, UNDP, UNIDO and any interested Parties, to begin preparations, and with the support of the eventual GCLME SAP Implementation Project, and develop a draft protocol establishing the GCC.

Canary Current Large Marine Ecosystem (CCLME)

Funded by the GEF and implemented by FAO and UNEP, the CCLME project is operational for five years (2007-2016) in seven participating countries: Cape Verde, Guinea, Guinea Bissau, Mauritania, Morocco, Senegal and The Gambia. The project has 3 components:

- (a) "Multi-country process and frameworks for understanding and addressing priority transboundary concerns", which will lead to the elaboration of a TDA;
- (b) "Strengthened policies and management, based on improved knowledge and demonstration actions, to address priority transboundary concerns on declining marine living resources of the CCLME", which mainly deals with fisheries management (shared small pelagic stocks in North West Africa; shrimp trawling; migratory coastal species of importance to artisanal fisheries); and
- (c) "Strengthened knowledge, capacity and policy base for transboundary assessment and management of habitat, biodiversity and water quality critical to fisheries", includes demonstration projects on MPAs and mangrove restoration actions. ¹⁷⁶

_

GCLME, Transboundary Diagnostic Analysis, February 2006.

http://www.canarycurrent.org/about/proj-components

The CCLME extends from the Atlantic coast of Morocco to the Bijagos Archipelago of Guinea Bissau and westwards to the Canary Islands (Spain), corresponding approximately with the EEZs of the coastal states.¹⁷⁷

A Regional Coordinating Unit based in Dakar, Senegal, is responsible for the coordination of the project and the implementation of the work plan, both at regional and national levels.

Benguela Current Large Marine Ecosystem (BCLME)

Funded by the GEF and implemented by UNDP and UNOPS, the project "Integrated Management of Benguela Current Large Marine Ecosystem (BCLME)" was implemented from 2000 to 2007 in Angola, Namibia and South Africa. The global objectives of the project were:

- (a) Recovering and sustaining depleted fisheries;
- (b) Restoring degraded habitats; and
- (c) Reducing land and ship-based pollution by establishing a regional management framework for sustainable use of living and non-living resources in the region.

Specific activities included an assessment of mining and drilling impacts, the development of mariculture, the protection of vulnerable species and habitats, the improvement of water quality, ¹⁷⁸ and fisheries – through mortalities assessment caused by long line fishing gear on non-target species, in particular – which were a major focus of the project. ¹⁷⁹

This project led to the creation of the Benguela Current Commission (BCC) in 2007, with the mandate to promote the integrated management, sustainable development and protection of the regional ecosystem. The BCC institutional arrangement includes: (i) a Ministerial Conference, which is the decision-making body; (ii) a Management Board, consisting of national delegations from Angola, Namibia and South Africa which coordinates and advances the common interests of the three countries; (iii) a Secretariat, based in Swakopmund, Namibia; and (iv) an Ecosystem Advisory Committee, which provides the best available scientific, management, legal and other information.

Adopted on 18 March 2013, the Benguela Current Convention established the BCC as a permanent intergovernmental organisation, the first to be based on a LME concept. The Convention comprises the waters within sovereignty and jurisdiction of the three Contracting Parties. The mandate of the BCC is very broad, covering all human activities, aircrafts and ships likely to have adverse impacts on the environment.

As highlighted in Table 4.2 below, there are 3 LMEs, 1 Regional Seas programme and 5 RFBs in the Western, Central and Southern African Region. The respective mandates of the Regional Seas Programme and the RFBs are clearly identified and separated: RFBs deal with

Canary Current Large Marine Ecosystem (CCLME), Project Document. Available at: <a href="http://www.google.fr/url?sa=t&rct=j&q=&esrc=s&source=web&cd=1&ved=0CC8QFjAA&url=http%3A%2F%2Fiwlearn.net%2Fiw-projects%2F1909%2Fproject_docw2Fclme-project-document%2Fat_download%2Ffile&ei=1JKoUsWEJ8uU7QahoYHICg&usg=AFQjCNEzvD88b_zzOufNfpRxA0DTamFS0A&sig2=oB0oxHby382tCSkSyogpzA&bvm=bv.57799294,d.ZGU

http://www.ao.undp.org/BCLME%20Project.htm

http://www.benguelacc.org/index.php/en/about/the-history-of-the-bcc/the-bclme-programme

¹⁸⁰ Article 3-1.

¹⁸¹ Article 3-2.

fisheries and the Abidjan Convention with environmental issues. LME mechanisms have a wider scope, addressing both environmental protection and fisheries issues. In some cases, they even have ambitions similar to those of an RFB; for instance, the IGCC had the objective to "promote the harmonisation of policies and the legal framework for fisheries legislation and fisheries management plans", ¹⁸² which is typical of an RFB mandate.

.

GCLME, Strategic Action Programme, September 2008.

Table 4.2: Main features of the regional oceans governance mechanisms in the Western, Central and Southern African Region

Regional Seas programme	Abidjan Convention	The Convention applies from Mauritania to South Africa. Contracting Parties are: Benin, Cameroon, Côte d'Ivoire, Gabon, Gambia (The), Ghana, Guinea, Guinea-Bissau, Liberia, Mauritania, Nigeria, Senegal, Sierra Leone, Republic of Congo, South Africa and Togo.	UNEP administered Regional Sea programme	A Protocol on combating pollution in cases of emergency A Protocol Concerning Pollution from Land-Based Sources and Activities A project to develop a Protocol on offshore oil and gas activities Several activities in various areas, including biodiversity preservation, adaptation to climate change, capacity building, etc.	Waters within national jurisdiction of Contracting Parties
Regional Fishery Bodies	CECAF	22 coastal states – Angola, Benin, Cameroon, Cape Verde, Republic of the Congo, Congo Democratic Republic, Côte d'Ivoire, Equatorial Guinea, Gabon, Gambia, Ghana, Guinea, Guinea Bissau, Liberia, Mauritania, Morocco, Nigeria, Sao Tome e Principe, Senegal, Sierra Leone, Spain and Togo – 11 non-coastal states – Cuba, France, Greece, Italy, Japan, Korea	An advisory body	All living marine resources	High seas and waters within national jurisdiction

		Republic, Netherlands, Norway, Poland, Romania and the United States – and the EU			
	SRFC	Cape Verde, Gambia, Guinea, Guinea-Bissau, Mauritania, Senegal, Sierra Leone	A management body.	Marine fisheries resources.	Waters within national jurisdiction of Contracting Parties
	FCWC	Liberia, Togo, Nigeria, Ghana, Côte d'Ivoire, Benin	A management body	All living marine resources	Waters within national jurisdiction of Contracting Parties
	COREP	Angola, Cameroun, Republic of the Congo, Democratic Republic of Congo, Equatorial Guinea, Gabon, Sao Tomé and Principe	A management body	All living marine resources	Waters within national jurisdiction of Contracting Parties
	ATLAFCO	Angola, Benin, Cameroon, Cape Verde, Republic of the Congo, Côte d'Ivoire, Democratic Republic of the Congo, Equatorial Guinea, Gabon, Gambia, Ghana, Guinea, Guinea-Bissau, Liberia, Morocco, Mauritania, Namibia, Nigeria, Sao Tome et Principe, Senegal, Sierra Leone and Togo	A management body	All living marine resources	High seas and waters within national jurisdiction
Large Marine Ecosystems	GCLME	Angola, Benin, Cameroon, Republic of the Congo, Côte d'Ivoire, Democratic Republic of Congo, Equatorial Guinea, Gabon, Ghana,	A project funded by the GEF and implemented by UNEP and UNDP from 2003 to June 2012 Proposal to establish the Guinea Current	Wide range of activities, from biodiversity preservation, habitats restoration and sustainable use of fisheries.	Waters within national jurisdiction of participating countries

	Guinea, Guinea Bissau, Liberia, Nigeria, Sao Tome and Principe, Sierra Leone and Togo	Commission (GCC) by a protocol to the Abidjan Convention		
CCLME	Cape Verde, Guinea, Guinea Bissau, Mauritania, Morocco, Senegal, The Gambia	A project funded by the GEF and implemented by UNEP and FAO (2007-2015)	Diverse components, embracing various environmental issues including biodiversity conservation and fisheries management	Waters within national jurisdiction of participating countries
BCLME	Angola, Namibia, South Africa	A project supported by the GEF from 2000 to 2007 A intergovernmental organisation – the BCC – established by a Convention adopted in 2013	All human activities likely to have adverse environmental impacts	Waters within national jurisdiction of Contracting Parties

4.2.2. Cooperation and coordination between regional oceans governance mechanisms

Cooperation and coordination between the Abidjan Convention and RFBs

The Abidjan Convention has established formal and informal relations with RFBs and seeks to strengthen the collaboration with these organisations. During its 2012 COP, Contracting Parties to the Abidjan Convention decided:

- 1. "To give a priority role to the Regional Fisheries Bodies (RFBs) to work together with the Secretariat of the Abidjan Convention, in the elaboration and implementation of sustainable fisheries management policies, programmes and projects;
- 2. To strengthen coordination and cooperation with the RFBs whose competence areas overlap with or are adjacent to that of the Abidjan Convention to achieve common goals in relation to ecosystems supporting sustainable use of natural resources, by:
 - participating in the meetings of RFBs and facilitating participation of RFBs in relevant meetings of the Abidjan Convention;
 - Exploring fields of cooperation (e.g. environmental policies and legislation; ecosystem approach; data collection and information sharing and exchange; capacity building; marine protected areas; illegal, unreported and unregulated fishing etc.);
 - Concluding MoUs with the different RFBs". 183

Cooperation and coordination between LME mechanisms and the Abidjan Convention

First of all, it is worth noting that the 3 LMEs cover the whole geographical area of the Abidjan Convention. Since 2 of them - GCLME and BCLME - were initiated in a period during which the Abidjan Convention was not very active due to the constraints explained above, the African states bordering the Atlantic Ocean supported LME projects as tools for the revitalization and the successful implementation of the Regional Seas programme. 184 This particular situation explains that many relations have been built between the LME mechanisms and the Abidjan Convention.

In particular:

- (a) One of the key objectives of the GCLME project was to encourage effective implementation of the Abidjan Convention and its Protocol concerning cooperation in combating pollution, in cases of emergency; the IGCC provided regional communication to coordinate efforts to control marine pollution, minimize impacts and promote cost-effective solutions. 185 Furthermore, the participating countries wish to establish the Guinea Current Commission by a protocol to the Abidian Convention, which demonstrates the ambition to build strong synergies between the two bodies.
- (b) The Abidjan Convention is an executing agency of the CCLME project; the Abidjan Convention Secretariat therefore supported the project preparation. Moreover, a key component of the CCLME project is to "develop a sustainable legal framework based on the combined foundation of SRFC and the Abidjan Convention, thus bringing together the fisheries and environmental sectors of the coastal states of the CCLME". 186 To that purpose, the activities are implemented in close collaboration

¹⁸³ Decision CP.10/15.

¹⁸⁴ GCLME, Strategic Action Programme, September 2008.

GCLME, Strategic Action Programme, September 2008.

FAO/GEF Project Document, Protection of the Canary Current Large Marine Ecosystem (CCLME)

- with the SRFC (component 1 and 2 of the project) and the Abidjan Convention Secretariat (component 3). 187
- (c) In the BCLME, the project supported "the funding of a number of projects within the BCLME Region" (Currie et al. 2007) and promoted the implementation "of the convention by the BCLME countries" (Cooke 2008). Furthermore, the newly created Benguela Current Commission has the ambition "to develop cooperative relationships and may enter into agreements with organisations that can contribute to its work". 188

Cooperation and coordination between LME mechanisms and RFBs

LME projects have developed cooperation and coordination with some RFBs present in the region. In particular:

- (a) The terminal evaluation of the GCLME project highlighted that the project "has played a contributing role in developing regional fishery agreements (Output 2.4) including assisting in negotiations, endorsement and ratification for sustainable use of fisheries resources. A series of Memoranda of Understanding (MOU) have been signed with regional fisheries organisations (2011) such as Regional Fisheries Committee for the Gulf of Guinea (COREP) and Fishery Committee for the West Central Gulf of Guinea (FCWC)" (Humphrey and Gordon 2012);
- (b) In the CCLME, components 1 and 2 of the project are implemented "in close collaboration with the SRFC" and CECAF; ¹⁸⁹ and
- (c) The final evaluation of the BCLME project noted that the relationship between the project and "SEAFO appears to have been maintained (...). SEAFO is a young organisation and BCLME has been helpful in providing information and the basis for extension of the large marine ecosystem approach into the SEAFO area. SEAFO expects to collaborate actively with the BCC in the future" (Cooke 2008).

Collaboration between LME mechanisms and CECAF is / was more difficult. A 2011 Performance Review of CECAF indeed recommended "a more structured coordination between CECAF and the other RFBs as well as the major on-going field projects (GCLME, CCLME) in order (...) to avoid duplication of efforts (...) undesirable competition and to prevent the waste of resources". ¹⁹⁰

Lessons learned and conclusions

As highlighted by the 2012 CECAF performance review, the lack of cooperation and coordination between RFBs remains a matter of concern in the Western, Central and Southern African Region: strengthening the cooperation between fisheries bodies, whatever their status, should therefore be considered as a regional priority.

The cooperation between RFBs and the Abidjan Convention seems to be on track, as demonstrated by the 2012 Decision of the Abidjan Convention Contracting Parties to work together with these organisations and develop fields of cooperation: competent organisations must now make this cooperation effective through formal mechanisms and joint activities, especially by creating linkages between fisheries management and biodiversity conservation.

_

http://www.canarycurrent.org/about/copy_of_project-structure-1

Article 18 of the Benguela Current Convention.

http://www.canarycurrent.org/about/copy_of_project-structure-1

Fishery Committee for the Eastern Central Atlantic, Twentieth Session, CECAF performance review, 2012, 33p.

The ecosystem approach, as promoted by LME mechanisms, is widely recognised and taken into account by RFBs and the Abidjan Convention. The GCLME has proven useful in the process of revitalising the Abidjan Convention, especially in the field of oil spill, land-based pollution and mangroves conservation. The CCLME currently implemented has also established collaborations both with the Abidjan Convention and SRFC. The decision to create the GCC within the Abidjan Convention framework through a protocol to the convention is a positive approach in terms of governance and will certainly facilitate the creation of synergies between both mechanisms. Last, modalities of cooperation between the Abidjan Convention and the BCC, created as an independent intergovernmental organisation, remain to be worked out.

4.3. Mediterranean Region

4.3.1. Introduction

The development of regional governance for the protection of the environment and its biodiversity is unquestionably a cornerstone of international environmental law and policy. With regard to marine and coastal issues, regional oceans governance has mainly been taking place through: (i) Regional Seas programmes, many of them supported or coordinated by the United Nations Environment Programme (UNEP); (ii) Regional Fishery Bodies (RFBs), some established under the framework of the United Nations Food and Agriculture Organisation (FAO); and (iii) Large Marine Ecosystem (LME) mechanisms, including projects supported by the Global Environment Facility (GEF). Although based on a similar geographical approach, these regional mechanisms raise concerns relating to their coordination and efficiency, and possibly overlap in what they aim to achieve.

A UNEP White Paper entitled "Regional Oceans Governance – Making Regional Seas Programmes, Regional Fishery Bodies and Large Marine Ecosystem Mechanisms Work Better Together" was elaborated in 2014. It analyses the main features of these mechanisms, highlights their successes and challenges and identifies options for strengthening existing mechanisms and the cooperation between them.

In order to complement this report, UNEP requested the elaboration of a case-study on the Mediterranean Sea, where a number of regional oceans governance mechanisms exist.

In this context, this report first describes and analyses the main regional oceans governance mechanisms in the Mediterranean Sea, namely (i) the Regional Seas programme, i.e. the Mediterranean Action Plan (MAP), (ii) the RFBs competent in this region, i.e. the General Fisheries Commission for the Mediterranean (GFCM) and the International Commission for the Conservation of Atlantic Tunas (ICCAT), (iii) the Strategic Partnership for the Mediterranean Sea Large Marine Ecosystem (the so-called 'MedPartnership'), and (iv) the Union for the Mediterranean (UfM). It then highlights the cooperation and coordination established between these mechanisms and concludes by presenting the main successes and challenges of regional oceans governance in the Mediterranean Sea.

4.3.2. Regional Oceans Governance mechanisms in the Mediterranean

4.3.2.1. The Regional Seas programme: the Mediterranean Action Plan

Establishment

The first United Nations Conference on the Human Environment, held in Stockholm in 1972, led to the creation of UNEP, through Resolution No. 2997 of the United Nations General Assembly (UNGA). During its first sessions, UNEP made the oceans a priority action area and advocated the adoption of a regional approach, specifically mentioning the Mediterranean Sea. ¹⁹¹ It is in this context that the Mediterranean Action Plan (MAP) was drawn up in 1975 and the Convention for the protection of the Mediterranean Sea against pollution adopted on 16 February 1976 in Barcelona, Spain (hereafter 'the Barcelona Convention'). The Convention was ratified by 16 states ¹⁹² and entered into force on 12 February 1978.

From the mid-1990s, changes in the international policy framework further to the United Nations Conference on Environment and Development held in Rio de Janeiro, Brazil, in 1992, and to the entry into force of the United Nations Convention on the Law of the Sea (UNCLOS) in 1994, led the Mediterranean states to consider adjusting the cooperation system (Scovazzi, 1996). In 1995, the Action plan for the protection of the marine environment and the sustainable development of the coastal areas of the Mediterranean (MAP Phase II) was then adopted to replace the Mediterranean Action Plan of 1975. The same year, the Convention was also amended and renamed Convention for the protection of the marine environment and the coastal region of the Mediterranean. Contracting Parties currently include the European Union (EU) and all the Mediterranean coastal states 194.

Geographical coverage and participation

According to its Article 1(1), the geographical coverage of the amended Convention includes "maritime waters of the Mediterranean Sea proper, including its gulfs and seas, bounded to the west by the meridian passing through Cape Spartel lighthouse, at the entrance of the Straits of Gibraltar, and to the east by the southern limits of the Straits of the Dardanelles between Mehmetcik and Kumkale lighthouses". Article 1(2) precises that "the application of the Convention may be extended to coastal areas as defined by each Contracting Party within its own territory" and Article 1-3 that "any Protocol to this Convention may extend the geographical coverage to which that particular Protocol applies". These articles therefore make possible the development of regional actions from coastal zones to areas beyond national jurisdiction (ABNJ). ¹⁹⁵

_

¹⁹¹ UNEP, Governing Council Decision 8 (II), 11-22 March 1974.

¹⁹² Cyprus, Egypt, France, Greece, Israel, Italy, Lebanon, Libya, Malta, Monaco, Morocco, Spain, Syria, Tunisia, Turkey and Yugoslavia.

¹⁹³ Following Decision IG.21/16 Assessment of the Mediterranean Action Plan, adopted during COP 18 held in Istanbul, Turkey, a process has been launched to assess MAP Phase II.

Albania, Algeria, Bosnia and Herzegovina, Croatia, Cyprus, Egypt, France, Greece, Israel, Italy, Lebanon, Libya, Malta, Monaco, Morocco, Montenegro, Slovenia, Spain, Syria, Tunisia and Turkey.

The situation of the Mediterranean Sea is particular in that there is no point located at a distance of more than 200 nautical miles from the closest land or island. Therefore, "any waters beyond the limits of national jurisdiction (high seas) would disappear if all the coastal States decided to establish their own exclusive economic zones (EEZ)" (Scovazzi, 2011). Despite an increasing phenomenon of jurisdictionalisation, this is not the case so far: there is still ABNJ in the Mediterranean Sea.

Legal framework

The Convention reflects the signatory states' acknowledgement that the Mediterranean Sea is a "common heritage¹⁹⁶" and that specific rules must be adopted to protect it. As a framework Convention, it provides general obligations and an overall direction for countries to follow; for instance, it binds Contracting Parties to "individually or jointly take all appropriate measures (...) to prevent, abate, combat and to the fullest possible extent eliminate pollution of the Mediterranean Sea Area and to protect and enhance the marine environment". 19

However important such general obligations are, they remain insufficient and too general to lead to decisive actions. This is why the Parties are required to negotiate and adopt "protocols, prescribing agreed measures, procedures and standards for the implementation of this Convention". 198 Today, seven sectoral protocols translate the principles set out in the Convention in various strategic fields (Table 1):

- Dumping;
- Prevention and emergency;
- Land-based sources and activities (LBSA);
- Specially protected areas and biodiversity;
- Offshore activities;
- Hazardous wastes: and
- Integrated Coastal Zone Management (ICZM).

¹⁹⁶ Preamble.

¹⁹⁷ Article 4-1.
198 Article 4-5.

Table 1 The Mediterranean legal framework

	Convention for the protection of the Mediterranean Sea against pollution, adopted in 1976, entered		
Framework Convention	into force in 1978, amended in 1995 and renamed Convention for the protection of the marine		
	environment and the coastal region of the Mediterranean.		
	Protocol for the prevention of pollution in the Mediterranean Sea by dumping from ships and		
Dumning Protocol	aircraft, adopted in 1976, entered into force in 1978, amended in 1995 and recorded as the Protocol		
Dumping Protocol	for the prevention and elimination of pollution in the Mediterranean Sea by dumping from ships and		
	aircraft or incineration at sea (not yet in force).		
	Protocol concerning cooperation in combating pollution of the Mediterranean Sea by oil and other		
Provention and amanganay	harmful substances in cases of emergency, adopted in 1976, entered into force in 1978 and replaced		
Prevention and emergency	in 2002 by the Protocol concerning cooperation in preventing pollution from ships and, in cases of		
	emergency, combating pollution of the Mediterranean Sea (entered into force in 2004).		
	Protocol for the protection of the Mediterranean Sea against pollution from land-based sources,		
Land-based sources and activities	adopted in 1980, entered into force in 1983, amended in 1996 and recorded as the amended and		
(LBSA)	recorded as the Protocol for the protection of the Mediterranean Sea against pollution from land-		
	based sources and activities (entered into force in 2008).		
Specially protected areas and	Protocol concerning Mediterranean specially protected areas, adopted in 1982, entered into force in		
Specially protected areas and biodiversity	1986 and replaced in 1995 by the Protocol concerning specially protected areas and biological		
Diodiversity	diversity in the Mediterranean (entered into force in 1999).		
	Protocol for the protection of the Mediterranean Sea against pollution resulting from exploration and		
Offshore activities	exploitation of the continental shelf and the seabed and its subsoil, adopted in 1994 and entered into		
	force in 2011.		
Hazardous Wastes	Protocol on the prevention of pollution of the Mediterranean Sea by transboundary movements of		
nazaruous yvastes	hazardous wastes and their disposal, adopted in 1996 and entered into force in 2008.		
ICZM	Protocol on integrated coastal zone management in the Mediterranean, adopted in 2008 and entered		
ICZIVI	into force in 2011.		

Institutional structure

The Conference of the Parties (COP), held every two years, is the decision-making body of the MAP. During the COPs, Contracting Parties particularly review the implementation of the Convention and the protocols.

The daily-work of the Mediterranean system is coordinated by a Secretariat, known as the MAP Coordinating Unit (MEDU). Since 1982, when a Host Country Agreement was signed between Greece and UNEP, the Secretariat is located in Athens. It performs diplomatic, political and communication roles, organises major meetings, coordinates programmes and supervises the Regional Activity Centres (RACs).

The Mediterranean is the most advanced region in the use of RACs, with 6 RACs instituted to date:

- The Regional Marine Pollution Emergency Response Centre for the Mediterranean Sea (REMPEC), created in 1976 and based in Valletta, Malta;
- The Priority Action Programme Regional Activity Centre (PAP/RAC), created in 1977 and based in Split, Croatia;
- The Blue Plan Regional Activity Centre (BP/RAC), created in 1979 and based in Nice, France;
- The Specially Protected Areas Regional Activity Centre (SPA/RAC), created in 1985 and located in Tunis, Tunisia;
- The Sustainable Consumption and Production Regional Activity Centre (SCP/RAC), created in 1996 and based in Barcelona, Spain; and
- The Information and Communication Regional Activity Centre (INFO/RAC) created in 2005 and based in Rome, Italy.

The creation of a RAC is formalised by an agreement or Memorandum of Understanding (MoU) between UNEP and the host national government. The procedure of developing a work programme and budget approval involves the MEDU, national focal points (NFP) and the COP. All RACs share a common objective, namely helping Contracting Parties in implementing the Convention and protocols. Beyond this common mission, RACs are strongly diverse in terms of legal status, financial and human resources (Table 2).

Beyond the MEDU and RACs, the Mediterranean Sea institutional framework also includes an advisory body: the Mediterranean Commission on Sustainable Development (MCSD). Composed of representatives of the 22 Contracting Parties as well as 15 rotating representatives from local authorities, business community and non-governmental organisations (NGOs), the MCSD is a think-tank for promoting sustainable development in the Mediterranean basin. It coordinated the preparation of the Mediterranean Strategy on Sustainable Development (MSSD), which was adopted by the Contracting Parties in 2005. Following a decision adopted at COP 18, held in December 2013 in Istanbul, Turkey, the MSSD is currently under revision.

A Compliance Committee was created in 2008 during COP 15, held in Madrid, Spain. ²⁰⁰ It is an official subsidiary body of the Convention and its protocols; aimed at providing advice and

-

¹⁹⁹ Decision IG.21/11 Review of the Mediterranean Strategy on Sustainable Development (MSSD), proposed by the MCSD Steering Committee.

²⁰⁰ Decision IG 17/2: Procedures and mechanisms on compliance under the Barcelona Convention and its Protocols.

assistance to Contracting Parties on compliance with their obligations under the Convention and its protocols and to generally facilitate, promote, monitor and secure such compliance.

Last, the Programme MEDPOL is responsible for the follow up work related to the implementation of the LBSA, Dumping and Hazardous Wastes protocols. It particularly assists Mediterranean countries in the formulation and implementation of pollution monitoring programmes, including pollution control measures and the drafting of action plans aiming to eliminate pollution from land-based sources.

Funding

MAP's activities are primarily financed by the Contracting Parties through their contributions to the Mediterranean Trust Fund (MTF). Other sources of funding to support specific projects and activities include voluntary contributions from the EU, UN agencies, and the Global Environment Facility (GEF). A study conducted in 2012 (Rochette and Billé, 2012) identified the various sources of funding for the RACs functioning and activities. These include allocation from the MTF, in-kind contributions from the hosting government (premises, operational costs, etc.) and resources from multilateral and bilateral partners.

MAP's core funding for the biennium 2014-2015 amounts to 12,891,880 Euros: 11,081,142 Euros come from the MTF, 1,197,138 from an EU voluntary contributions and 613,600 Euros from a Greek host government contribution²⁰¹. Beyond this amount, the other external funding which was secured in December 2013 for the programme of work amounts to 5,268,379 Euros. ²⁰²

 $^{^{201}}$ By comparison, the budget was 12,839,880 Euros for the biennium 2012-2013.

²⁰² UNEP MAP, Report of the 18th Ordinary Meeting of the Contracting Parties to the Convention for the Protection of the Marine Environment and the Coastal Region of the Mediterranean and its Protocols Istanbul (Turkey), 3-6 December 2013, Annex III: MAP Programme of Work and Budget for the 2014-2015 biennium.

Table 2 Main features of the Mediterranean Regional Activity Centres²⁰³

Name	Date of creation	Location	Working Area	Legal status	Annual budget (2012)	Staff (2012)
REMPEC	1976	Valletta, Malta	Marine pollution	International organization	1,300,000 USD	12, seconded staff included
PAP/RAC	1977	Split, Croatia	ICZM	Non-profit, public institution with legal personality	1,800,000 USD	9
BP/RAC	1979	Nice, France	Foresight	Non-profit, non- governmental association	3,400,000 USD	25, seconded staff included
SPA/RAC	1985	Tunis, Tunisia	Coastal and marine protected areas	Non-profit, public institution with legal personality	1,300,000 USD	12, seconded staff included
SCP/RAC	1996	Barcelona, Spain	Cleaner production	Hosted by the Catalan Waste Agency, an entity of public law	2,800,000 USD	11
INFO/RAC	2005	Rome, Italy	Information, communication, awareness raising	Not available	Not available	Not available

²⁰³ Source: Rochette and Billé, 2013.

Successes and challenges

On the eve of the 40th anniversary, the MAP has established itself as one of the most dynamic Regional Seas programmes. The overall legal framework is among the most comprehensive in the Regional Seas family. It is also one of the few which makes the creation of high seas marine protected areas (MPAs) possible (Rochette et al., 2014) and establishes common rules and principles for the management of coastal zones (Rochette et al., 2012). Moreover, while many Regional Seas programmes still have the same institutional framework they had when they were created, the Mediterranean institutional structure expanded over the last decades. RACs, in particular, have proven their colossal added-value, particularly by (i) providing states with relevant data, through publications, white papers and reports, so they can adopt science-based decisions; (ii) strengthening regional cooperation in a specific field, by organising conferences and workshops; and (iii) providing legal and technical assistance for the implementation of conventions and protocols, acting as 'lungs' to keep the regional legal agreements alive (Rochette and Billé, 2013).

The MAP, however, faces important challenges. First, diplomatic tensions between Mediterranean states regularly freeze regional cooperation. Second, the implementation of the Convention and its protocols is far from comprehensive and systematic. Many reasons, often cumulative, can explain this situation, including the lack of political will, funding issues, political instability in some states, lack of capacity and weak enforcement mechanisms – all weaknesses in the enabling conditions for an effective implementation of legal instruments. Last, the regional system is experiencing a financial crisis, due to a "serious deficit that had accumulated over the years". "Austerity measures 206" were taken in recent years, such as the drop of 20% in the MTF contribution to RACs activities (Rochette and Billé, 2012), as well as the adoption of a Resource mobilisation strategy. Even though the situation is getting better, the MTF currently "remains in a vulnerable position". During COP 18, it was decided to create a "working capital reserve" within the MTF, aimed at ensuring "continuity of operations in the event of a temporary shortfall of cash as well as to provide for potential losses on exchange".

²⁰⁴ During COP 18 for instance, the Compliance Committee expressed its concern related to the failure of many Contracting Parties to submit national reports on their implementation of the Convention and its protocols: UNEP MAP, 18th Ordinary Meeting of the Contracting Parties to the Convention for the Protection of the Marine Environment and the Coastal Region of the Mediterranean and its Protocols Istanbul (Turkey), 3-6 December 2013, Activity report of the Compliance Committee (2012-2013 biennium), UNEP(DEPI)/MED IG.21/8.

²⁰⁵ Report of the 17th Ordinary Meeting of the Contracting Parties to the Convention for the Protection of the Marine Environment and the Coastal Region of the Mediterranean and its Protocols Paris (France), 8-10 February 2012, UNEP(DEPI)/MED IG.20/8.

²⁰⁶ Report of the 17th Ordinary Meeting of the Contracting Parties to the Convention for the Protection of the Marine Environment and the Coastal Region of the Mediterranean and its Protocols Paris (France), 8-10 February 2012, UNEP(DEPI)/MED IG.20/8.

²⁰⁷ Decision IG.20/13 Governance, Annex III.

²⁰⁸ Decision IG.21/17MAP Programme of Work and Budget for the 2014-2015 biennium.

²⁰⁹ Decision IG.21/15 Financial Regulations and Rules and Procedures for the Contracting Parties, its subsidiary bodies and the Secretariat of the Convention for the Protection of the Marine Environment and the Coastal Region of the Mediterranean – Annex Financial Rules and Procedures for the funds of the Barcelona Convention.

4.3.2.2.Regional fishery bodies

Two regional fishery bodies (RFBs) have competence in the Mediterranean Sea: the General Fisheries Commission for the Mediterranean (GFCM) and the International Commission for the Conservation of Atlantic Tunas (ICCAT).

4.3.2.2.1. **GFCM**

Establishment

The constitutive instrument of the GFCM was adopted in 1949²¹⁰ but has been amended several times.²¹¹ The 38th Session of the GFMC in 2014 adopted an amended GFCM Agreement (further: 2014 GFCM Agreement), which reflects the progressive development of international fisheries law.²¹² The GFCM was established pursuant to Article XIV of the FAO Constitution and is therefore one of the FAO-RFBs. The GFCM is among the group of 21 regional fisheries management organizations (RFMOs) in existence today (Billé et al, 2014). As an RFMO, the GFCM is empowered to impose legally binding conservation and management measures on its Members.

Mandate

In terms of target species, the GFCM has competence over all "living marine resources", ²¹³ but as regards tuna and tuna-like species occurring within the GFCM's regulatory area and the fisheries that target these, it has so far deferred to ICCAT by endorsing the latter's decisions. ²¹⁴ In addition to fish target species, it has also exercised competence over non-fish target species such as coral. ²¹⁵ The GFCM's efforts aimed at the conservation of non-target fish species (e.g. sharks and rays), marine mammals, seabirds, sea turtles and deep sea benthic habitats - by regulating fishing activities - clearly show that it pursues a precautionary and a *de facto* ecosystem approach to fisheries. This is also reflected in the Preamble as well as Article 5 of the 2014 GFCM Agreement, entitled 'General Principles'. Finally, the GFCM is one of the few RFMOs with competence to adopt legally binding conservation and management measures relating to the sustainable development of aquaculture. ²¹⁶

²¹⁰ Agreement for the establishment of a General Fisheries Council for the Mediterranean (Rome, 24 September 1949. In force 20 February 1952, 126 *United Nations Treaty Series* 239).

Agreement for the Establishment of the General Fisheries Commission for the Mediterranean, as amended last in 1997 and in force on 29 April 2004 for those states that have accepted the amendments. Consolidated version available at <www.gfcm.org>.

²¹² The 2014 GFCM Agreement is included in GFCM Report No. 38, at Appendix E. It was not yet in force at the time of writing.

²¹³ Art. 2(2) of the 2014 GFCM Agreement.

²¹⁴ See the *Compendium of GFCM Decisions* (doc. COC:VII/2013/Inf.6), section 1.4 'ICCAT Recommendations relevant to the Mediterranean'.

²¹⁵ Ibid., e.g. Rec. CM-GFCM/36/2012/1 'On further measures for the exploitation of red coral in the GFCM Competence Area'.

Art. 2(2) of the 2014 GFCM Agreement. See also the Compendium of GFCM Decisions, note 214 supra.

Geographical coverage and participation

The geographical competence of the GFCM extends to all marine waters of the Mediterranean Sea and the Black Sea, ²¹⁷ thus comprising both high seas and coastal state maritime zones. This is unlike most non-tuna RFMOs, whose spatial competence is commonly limited to the high seas. There are currently 24 Members of the GFCM, including the EU. ²¹⁸ Among these, Japan is the only non-coastal state. Three Mediterranean Sea coastal states or entities are not Members: Bosnia and Herzegovina, Palestine and the United Kingdom. Three Black Sea coastal states are not Members either: Georgia, the Russian Federation and Ukraine. In view of the exclusive competence of the EU in the domain of the conservation and management of marine capture fisheries, EU Member States can in principle not be Members of an RFMO alongside the EU. The GFCM is one of the exceptions in this regard (Molenaar 2002, 159-161). Finally, similar to many other RFMOs, the GFCM has created the status of 'cooperating non-Contracting Party'. ²¹⁹

4.3.2.2.2. **ICCAT**

Establishment

The ICCAT was established pursuant to the 1966 ICCAT Convention. ²²⁰ In 2013, the ICCAT Working Group on Convention Amendment began its task of ensuring that the progressive development of international fisheries law would be incorporated in the ICCAT Convention by means of amendments. Its second meeting was held in 2014. Just like the GFCM, ICCAT is one of the 21 currently existing RFMOs; but unlike the GFCM, the ICCAT is a 'standalone' RFB that has not been established under the framework of the FAO.

Mandate

In terms of target species, the competence of ICCAT is limited to tuna and tuna-like species. As one of the five tuna-RFMOs, the ICCAT has exercised competence over around 30 tuna and tuna-like species occurring in the ICCAT Convention area. In view of the exclusive competence of the Commission for the Conservation of Southern Bluefin Tunas (CCSBT) over southern Bluefin tuna throughout their migratory range, the ICCAT defers to this body with respect to southern Bluefin tuna and fisheries targeting these in the ICCAT Convention area. As noted above, the GFCM defers to the ICCAT as regards tuna and tuna-like species occurring within the GFCM's regulatory area and the fisheries that target these there. Even though the Preamble to the ICCAT Convention still embraces a target-species mandate, during recent years the ICCAT has been gradually taking more and more ecosystem

²¹⁷ Art. 3(1) of the 2014 GFCM Agreement. The existing GFCM Agreement refers to "the Mediterranean and Black Sea and connecting waters" in the Preamble.

²¹⁸ Albania, Algeria, Bulgaria, Croatia, Cyprus, Egypt, EU, France, Greece, Israel, Italy, Japan, Lebanon, Libya, Malta, Monaco, Montenegro, Morocco, Romania, Slovenia, Spain, Syria, Tunisia and Turkey.

²¹⁹ See REC.MCS-GFCM/30/2006/5 'Criteria for obtaining the status of cooperating non-contracting party in GFCM area' included in the Compendium of GFCM Decisions, note 214 supra. While this status does not seem to have been granted explicitly to any state so far, the three Black Sea coastal states are regarded as having this status (based on email by N. Ferri (FAO) to E.J. Molenaar on 16 September 2014).

²²⁰ International Convention for the Conservation of Atlantic Tunas, Rio de Janeiro, 14 May 1966. In force 21 March 1969, 673 *United Nations Treaty Series* 63 (1969), as amended by Protocols adopted in 1984 and 1992, which both entered into force. Consolidated version at <www.iccat.int>.

considerations into account; for instance on sharks, seabirds and sea turtles.²²¹ It seems therefore likely that the newly amended ICCAT Convention will contain a precautionary and a (*de facto*) ecosystem approach to fisheries.

Geographical coverage and participation

The geographical competence of the ICCAT extends to the Convention area which comprises "all waters of the Atlantic Ocean, including the adjacent Seas". 222 Both the Caribbean Sea and the Mediterranean Sea are generally accepted to be included in the ICCAT Convention area. Also, as a reference to maritime zones is not included, both high seas and coastal state maritime zones are covered. There are currently 49 Members of the ICCAT, including the EU. 223 A considerable number of these are non-coastal states; both developing and developed. As noted above, EU Member States can in principle not be Members of RFMOs alongside the EU but a general exception for all RFMOs allows them nevertheless to become Members in respect of their territories that are not subject to the EU's Common Fisheries Policy (Molenaar, 2002). 224 In view of the enormous geographical extent of the ICCAT Convention area, a considerable number of coastal states are not yet Members. Two of these - El Salvador and Suriname - currently have the status of Non-Contracting Party, Entity or Fishing Entity with the ICCAT. Bolivia and Chinese Taipei (Taiwan) currently have this status as well.

²²¹ See the Compendium. Management Recommendations and Resolutions Adopted by ICCAT for the Conservation of Atlantic Tunas and Tuna-Like Species, (2014 version; available at <www.iccat.int>), under BYC.

²²² Article 1 of the ICCAT Convention.

²²³ Albania, Algeria, Angola, Barbados, Belize, Brazil, Canada, Cape Verde, China, Curaçao (Netherlands on behalf of), Côte d'Ivoire, Egypt, Equatorial Guinea, EU, France (St. Pierre et Miquelon), Gabon, Ghana, Guatemala, Guinea, Honduras, Iceland, Japan, Korea (South), Liberia, Libya, Mauritania, Mexico, Morocco, Namibia, Nicaragua, Nigeria, Norway, Panama, Philippines, Russian Federation, St. Vincent & the Grenadines, Sao Tome and Principe, Senegal, Sierra Leone, South Africa, Syria, Trinidad and Tobago, Tunisia, Turkey, United Kingdom (Overseas Territories), United States, Uruguay, Vanuatu and Venezuela.

France and the United Kingdom have become Members on this basis. Curiously, Curação is also listed as a Member in its own right even though it is part of the Kingdom of the Netherlands. This suggests that the Netherlands should have become a Member in respect of Curação.

4.3.3. The Strategic Partnership for the Mediterranean Sea Large Marine Ecosystem (MedPartnership)

Establishment

The MedPartnership is a continuation of and builds upon a previous GEF project run by UNEP/MAP from 1997 to 2005, which led to the Transboundary Diagnostic Analysis for the Mediterranean (TDA-MED) adopted in 1997 and updated in 2005²²⁵, and to the elaboration of two Strategic Action Programs (SAPs): (i) a SAP to address pollution from land-based activities (SAP-MED), adopted in 1997²²⁶; and (ii) a SAP for the conservation of Mediterranean marine and coastal biological diversity²²⁷ (SAP-BIO), adopted in 2003.

Launched in August 2009²²⁸, the 6-year MedPartnership project aims at ensuring a coordinated and strategic approach to catalyse the policy, legal and institutional reforms, and the investments necessary to reverse the degradation trends affecting the Mediterranean Large Marine Ecosystem (LME), including its coastal habitats and biodiversity.²²⁹ More specifically, the MedPartnership has the objectives to:

- Assist countries in the implementation of the SAPs and National Action Plans (NAPs)
 to reduce pollution from land-based sources, and preserve the biodiversity and
 ecosystems of the Mediterranean from degradation;
- Support countries in the implementation of the ICZM Protocol;
- Leverage long-term financing; and
- Ensure through the Barcelona Convention and MAP systems the sustainability of activities initiated within the project beyond its specific lifetime. ²³⁰

Geographical coverage and participation

The Project is being carried out in the following GEF eligible countries and entities: Albania, Algeria, Bosnia and Herzegovina, Croatia, Egypt, Lebanon, Libya, Morocco, Montenegro, Palestine, Syria, Tunisia and Turkey.

Components and activities

The MedPartnership works through two lines of actions: technical and policy support led by UNEP/MAP (known as the 'Regional Project') and project financing led by the World Bank (the so-called 'Investment Fund Project').

The Regional Project, which includes 134 activities and 78 demonstrating projects in the 13 participating countries (Galbiati, 2014), is composed of four components:

²²⁹ Source: http://www.unepmap.org/index.php?module=content2&catid=001026

²²⁵ GEF, MAP, Transboundary Diagnostic Analysis for the Mediterranean Sea, 2005.

UNEP, MAP, Strategic Action Programme to address pollution from land-based activities, MAP Technical Reports Series No 119, Athens, 1998.

²²⁷ UNEP MAP, RAC/SPA, Strategic Action Programme for the Conservation of biological diversity in the Mediterranean Region, Tunis, 2003.

²²⁸ The project started 15 months after approval by the GEF CEO.

Source: http://www.themedpartnership.org/med/pfpublish/p/doc/11cc8045a0127468effc426640f9e259

- Component 1: Integrated approaches for the implementation of the SAPs and NAPs: ICZM, Integrated Water Resources Management (IWRM) and management of coastal aquifer;
- Component 2: Pollution from land based activities, including Persistent Organic Pollutants: Implementation of SAP-MED;
- Component 3: Conservation of biological diversity: Implementation of SAP BIO and related NAPs; and
- Component 4: Project coordination, NGO Involvement, replication and communication strategies, management.²³¹

The Investment Fund Project, led by the World Bank and co-financed by the GEF, aims to accelerate transboundary pollution reduction, improve water resources management, and biodiversity conservation measures in priority hotspots (locations with high pollution or degradation levels) around the Mediterranean Sea. Established in 2007, it first funded three projects²³². In 2009, the Investment Fund evolved into a larger-scale program, the Environmental Mediterranean Sustainable Development Programme (Sustainable MED) that aims at including environmental management into the economic development agenda of Southern and Eastern Mediterranean countries. Sustainable MED helps attract additional investments to address priority hot spots in the Mediterranean, as well as facilitate future interventions in other areas, such as solid and hazardous waste management, land degradation, biodiversity or climate change.

Institutional frameworks

The MedPartnership's institutional structure is composed of several organisations and structures (Figure 1).

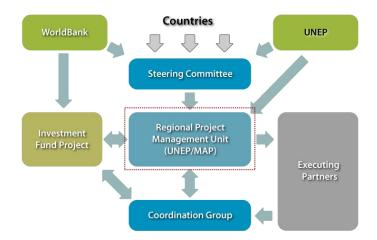


Figure 1 The MedPartnership's institutional structure

²³¹ UNEP, GEF Project document, Project identification.

²³² See: http://www.themedpartnership.org/med/pfpublish/p/doc/9de104b33ac991a38e7c5ee41758b231

The Project Management Unit (PMU) is located in UNEP/MAP, Athens, Greece.

The Regional Project is led by UNEP/MAP and executed by 11 organisations, namely:

- FAO:
- Global Water Partnership Mediterranean (GWP-Med);
- Mediterranean Information Office for Environment, Culture and Sustainable Development (MIO-ECSDE);
- PAP/RAC;
- SCP/RAC:
- INFO/RAC:
- SPA/RAC;
- MEDPOL;
- UNESCO International Hydrological Programme (UNESCO/IHP);
- United Nations Industrial Development Organization (UNIDO); and
- WWF Mediterranean Programme Office (WWF MedPO).

The Strategic Partnership Steering Committee (SPSC) acts as the main policy body overseeing the execution of the project. It meets annually and is composed of the MedPartnership NFPs from all GEF-eligible countries, representatives of the implementing agencies (UNEP and the World Bank) and the executing agency (UNEP/MAP), the GEF Secretariat, the co-executing agencies and the EU, the Project Manager, the President of the Bureau of Contracting Parties to the Barcelona Convention, major donors and one NGO representing a network of NGOs in the Mediterranean. The SPSC is co-chaired by the President of the Bureau of the Barcelona Convention and the Coordinator of UNEP/MAP.

The Strategic Partnership Coordination Group (SPCG) is responsible for the overall coordination of the MedPartnership, in particular ensuring effective exchanges and synergy between the Regional Project and the Investment Fund Project. It comprises the MAP Coordinator; representatives of the GEF Secretariat; the Project Manager of the Regional Project; representatives of FAO, UNIDO, INFO/RAC and UNEP/GEF Coordination Office; World Bank-GEF Regional Coordinators and World Bank Task Managers.

Funding

The total cost of the project amounts to 47,488,700 USD, including 12,591,000 USD from the GEF and 35,597,700 USD of co-financing from various sources (MTF, EU, MAVA Foundation, FFEM, participating countries, etc.).

Successes and challenges

Beyond its cooperation and coordination with MAP activities (see 3.2), one of the main success of the MedPartnership is certainly the wide range of issues this LME project aims at addressing, e.g. climate variability and change, ICZM, MPAs, Polychlorinated Biphenyls (PCBs) disposal, etc. According to the MedPartnership Project Manager, "major results have been achieved already, in developing ICZM strategies, and joint River Basin and groundwater management plans, in the industries that have successfully reduced their resource uses (energy and water) and pollution loads, in the inventories of PCBs now established, in a number of new MPAs created and increased capacity of existing MPAs, in terms of management plans and tools" (Galbiati, 2014).

An evaluation conducted in July 2013, however, highlighted the "weaknesses in project design and preparedness, (...) important challenges faced by the PMU and project partners during implementation of the project, (...) delays and interruption of activities as a result of insecurity associated with the Arab Spring, (...) the shortfall in funding for the Strategic Partnership Investment Fund which created some disappointment among partners, (...) the lack of coordination at country level with little progress on the establishment of country support programmes and interministerial committees" (Table 3).

Table 3 Summary of ratings based on performance criteria²³⁴

Criterion	Rating
A. Attainment of project objectives and results	Moderately Satisfactory
1. Effectiveness (See A3)	Moderately Satisfactory
2. Relevance (See A2)	Satisfactory
3. Efficiency (See A4)	Moderately Satisfactory
B. Sustainability of project outcomes (See B1)	Moderately Likely
1. Socio-political	Moderately Likely
2. Financial	Moderately Likely
Institutional framework	Likely
4. Environmental	Likely
C. Catalytic role	Satisfactory
(See B2)	
D. Stakeholder involvement (See C3)	Moderately Satisfactory
E. Country ownership / drivenness (See C4)	Moderately Unsatisfactory
F. Achievement of outputs and activities (See A1)	Moderately Satisfactory
G. Preparation and readiness (See C1)	Moderately Satisfactory
H. Implementation approach	Moderately Satisfactory
(See C2)	
I. Financial planning and management (See C5)	Moderately Satisfactory
J. Monitoring and Evaluation	Moderately Satisfactory
(See C7)	
1. M&E Design	Moderately Satisfactory
2. M&E Plan Implementation	Moderately Satisfactory
Budgeting and funding for M&E activities	Moderately Satisfactory
K. UNEP & UNIDO Supervision and backstopping	Moderately Satisfactory
(See C6)	

²³³ Mid Term Evaluation of the UNEP GEF Project: Strategic Partnership for the Mediterranean Large Marine Ecosystem – Regional Component: Implementation of Agreed Actions for the Protection of the Environmental Resources of the Mediterranean Sea and its Coastal Areas ("MedPartnership"), July 2013.

²³⁴ Source: Mid Term Evaluation of the UNEP GEF Project: Strategic Partnership for the Mediterranean Large Marine Ecosystem – Regional Component: Implementation of Agreed Actions for the Protection of the Environmental Resources of the Mediterranean Sea and its Coastal Areas ("MedPartnership"), July 2013.

4.3.4. The Union for the Mediterranean

Establishment

The Union for the Mediterranean (UfM) was launched on 13 July 2008 at the Paris Summit²³⁵, as a continuation of the Euro-Mediterranean Partnership (Euro-Med) also known as the Barcelona Process, established in 1995. The UfM is a multilateral partnership aiming at increasing the potential for regional integration and cohesion among Euro-Mediterranean countries. In this sense, it constitutes a framework for political, economic and social relations between the EU and the Southern and Eastern Mediterranean countries. It is inspired by the goals set out in the 1995 Barcelona Declaration, namely working towards the creation of an area of peace, stability, security and shared economic prosperity, as well as full respect of democratic principles, human rights and fundamental freedoms and promotion of understanding between cultures and civilisations in the Euro-Mediterranean region.

Geographical coverage and participation

The UfM comprises the 28 EU Member States, the European Commission and 15 other Mediterranean countries.

The 43 members states are: Albania, Algeria, Austria, Belgium, Bosnia and Herzegovina, Bulgaria, Croatia, Cyprus, Denmark, Egypt, Estonia, Finland, France, Germany, Greece, Hungary, Ireland, Israel, Italy, Jordan, Latvia, Lebanon, Lithuania, Luxemburg, Malta, Mauritania, Monaco, Montenegro, Morocco, Palestine, Poland, Portugal, Romania, Slovakia, Slovenia, Spain, Sweden, Syria, The Czech Republic, The Netherlands, The United Kingdom, Tunisia and Turkey. The League of Arab States also participates in all UfM meetings.

Activities

The mandate and mission of the UfM Secretariat were defined in the 2008 Paris and Marseille Declarations²³⁶ as well as in the statutes adopted on 3 March 2010. The mandate of the UfM Secretariat focuses on identifying, processing, promoting and coordinating regional projects, which are in line with the principles and rules of international law, and that enhances and strengthens cooperation and positively impacts the lives of citizens. The Paris Declaration identifies 6 priority areas. 2 of them deals with marine and coastal issues: (i) De-pollution of the Mediterranean; (ii) Maritime and land highways, (iii) civil protection initiatives to combat natural and man-made disasters.²³⁷

A number of projects are currently developed under the component 'Water and environment' of the FM. They specifically aim at protecting the marine environment and implementing the Horizon 2020 initiative to depollute the Mediterranean.²³⁸

²³⁵ Joint Declaration of the Paris Summit for the Mediterranean, Paris, 13 July 2008.

²³⁶ Final Statement, Marseille, 3-4 November 2008.

²³⁷ The other priority areas identified by the Paris Declaration are alternative energies, higher education and research, business Initiative.

²³⁸ See: http://ufmsecretariat.org/environment-water/

Institutional structure

The members of the UfM meet on a regular basis at the level of Senior Officials from the Ministries of Foreign Affairs of the 43 countries, EU institutions and the League of Arab States. The Senior Officials Meetings (SOMs) oversee and coordinate the UfM work. They approve the budget and the work programme of the Secretariat. They also discuss the project proposals submitted by the Secretariat for approval and endorsement. Senior Officials take decisions by consensus.

The meetings of the UfM are chaired by a co-presidency, one from the EU side and the other from the Mediterranean side. The co-presidency applies to all levels: summits, ministerial meetings, and officials' level meetings. The EU assumed the northern co-presidency of the UfM after the decision of the Council of EU Ministers of Foreign Affairs on 27th February 2012. Jordan assumes the southern co-presidency since June 2012.

The UfM Secretariat was created by the Paris Declaration adopted on 13 July 2008. A headquarters agreement was signed between the UfM and the Government of Spain on 4th May 2010, granting the Secretariat the privileges and immunities of an international organisation under Spanish law. Located in Barcelona, the Secretariat receives the project proposals and ensures that every project strive to contribute to the stability and peace in the whole Euro-Mediterranean region, maintains the legitimate interests of any member of the UfM, takes into account the principle of variable geometry and respect the decision of member countries involved in an ongoing project when it is subject to further development. The Secretariat is currently composed of approximately 60 staff members.

Since the Secretariat is not a financial institution and thus does not grant loans or finance projects directly, its added-value lies in the support it extends to promoters in developing financing plans to secure funds, in establishing a solid network of partners among donors, financial institutions and private sponsors and in approaching, together with promoters, potential partners. Some of UfM financial partners include: the Arab Gulf States, the European Commission, the European Investment Bank, the Government of France, the Government of Norway, the Intesa SanPaolo Spa, the Spanish Agency for International Development Cooperation, the Swedish International Development Agency, and the UniCredit Spa.²³⁹

Funding

The UfM Secretariat's operational budget amounts to around 6 million Euros. It is financed up to 50% by the European Commission and, for the other half, by contributions from its member states.

Successes and challenges

The UfM has the great ambition of building bridges between the EU and the Southern and Eastern Mediterranean, and consolidating the cooperation between the 43 participating countries. The 2008 Paris Declaration also has the merit of integrating the degradation of the environment among the common challenges facing the Euro-Mediterranean region.

²³⁹ Source : http://ufmsecretariat.org/partners/

It is however important to note that, despite the labelling of several projects, including the flagship "De-pollution of the Mediterranean Sea Initiative", the UfM cannot be considered as an organization specifically focusing on environment, but as an institution whose wider mandate includes environmental issues.

4.3.5. Synthesis

Table 4 Main features of the regional oceans governance mechanisms in the Mediterranean Sea

	Name	Contracting Parties / Participating Countries	Status	Mandate	Geographical coverage
Regional Seas programmes	MAP	Albania, Algeria, Bosnia and Herzegovina, Croatia, Cyprus, Egypt, France, Greece, Israel, Italy, Lebanon, Libya, Malta, Monaco, Morocco, Montenegro, Slovenia, Spain, Syria, Tunisia and Turkey, and the European Union	UNEP-administered Regional Seas programme	Protection of the marine environment and the sustainable development of the coastal areas of the Mediterranean	From coastal zones to areas beyond national jurisdiction

Regional Fishery Bodies	GFCM	Albania, Algeria, Bulgaria, Croatia, Cyprus, Egypt, EU, France, Greece, Israel, Italy, Japan, Lebanon, Libya, Malta, Monaco, Montenegro, Morocco, Romania, Slovenia, Spain, Syria, Tunisia and Turkey	Non-tuna RFMO established under Article XIV of the FAO Constitution	To ensure the conservation and sustainable use, at biological, social, economic and environmental level, of living marine resources, as well as the sustainable development of aquaculture in the Area of Application (Art. 2 of the 2014 GFCM Agreement)	All marine waters of the Mediterranean Sea and the Black Sea (Art. 3(1) of the 2014 GFCM Agreement); thus comprising both high seas and coastal state maritime zones
-------------------------	------	---	--	---	---

ICCAT	Albania, Algeria, Angola, Barbados, Belize, Brazil, Canada, Cape Verde, China, Curaçao (Netherlands on behalf of), Côte d'Ivoire, Egypt, Equatorial Guinea, EU, France (St. Pierre et Miquelon), Gabon, Ghana, Guatemala, Guinea, Honduras, Iceland, Japan, Korea (South), Liberia, Libya, Mauritania, Mexico, Morocco, Namibia, Nicaragua, Nigeria, Norway, Panama, Philippines, Russian Federation, St. Vincent & the Grenadines, Sao Tome and Principe, Senegal, Sierra Leone, South Africa, Syria, Trinidad and Tobago, Tunisia, Turkey, United Kingdom (Overseas Territories), United States, Uruguay, Vanuatu and Venezuela.	Stand-alone tuna RFMO	Conservation of the resources of tuna and tuna-like fishes (Preamble to the 1966 ICCAT Convention)	All waters of the Atlantic Ocean, including the adjacent seas; including Caribbean Sea and Mediterranean Sea and comprising both high seas and coastal state maritime zones
-------	--	--------------------------	--	---

LME mechanism	MedPartnership	Albania, Algeria, Bosnia and Herzegovina, Croatia, Egypt, Lebanon, Libya, Morocco, Montenegro, Palestine, Syria, Tunisia and Turkey	GEF Project 2009 – 2015	Reverse the degradation trends affecting the Mediterranean Large Marine Ecosystem, including its coastal habitats and biodiversity	Marine and coastal environment of the 16 participating countries
---------------	----------------	---	----------------------------	--	---

4.3.6. Cooperation and coordination between the Regional Oceans Governance mechanisms in the Mediterranean

4.3.6.1.Cooperation and coordination between the Mediterranean Action Plan and relevant RFBs

Cooperation and coordination between MAP and GFCM

The longstanding and successful cooperation and coordination that has existed between UNEP-MAP and the GFCM was formalized in 2012 by means of a MoU. This MoU complements an earlier MoU between the GFCM and UNEP/RAC-SPA. Key meetings of these bodies are also attended by representatives of the other bodies. A recent and specific example of successful cooperation and coordination is the multi-year process on area-based management which culminated in 2013 in the adoption of a GFCM Resolution on area-based fisheries management. ²⁴⁰

Cooperation and coordination between MAP and ICCAT

In contrast with the extensive cooperation and coordination between the MAP and the GFCM, the authors could not find documentation that indicates ongoing cooperation and coordination between the MAP and the ICCAT.

4.3.6.2. Cooperation and coordination between the Mediterranean Action Plan and the Strategic Partnership for the Mediterranean Sea Large Marine Ecosystem (MedPartnership)

The 2014 UNEP White Paper on regional oceans governance gives examples of disconnection between activities conducted within the Regional Seas programmes and the LME mechanisms.

In the Mediterranean, however, LME mechanisms have been instrumental in strengthening regional oceans governance and supporting MAP activities. For instance, previous LME projects led to the elaboration of SAPs which were adopted by Contracting Parties to the Barcelona Convention. Today, the MAP Regional Coordinating Unit is the executive agency of the MedPartnership project, whose activities are therefore highly connected with MAP's. In particular, the MedPartnership supports the implementation of the LBSA, ICZM, Specially protected areas and biodiversity protocols.

Cooperation and coordination between the Regional Seas programme and the LME project in the Mediterranean can therefore serve as a model for these two types of regional oceans governance mechanisms.

²⁴⁰ Resolution GFCM/37/2013/1 'on area based management of fisheries, including through the establishment of Fisheries Restricted Areas (FRAs) in the GFCM convention area and coordination with the UNEP-MAP initiatives on the establishment of SPAMIs'.

4.3.6.3.Cooperation and coordination between relevant RFBs and the Strategic Partnership for the Mediterranean Sea Large Marine Ecosystem (MedPartnership)

The authors could not find documentation that indicates ongoing cooperation and coordination between the relevant RFBs and the MedPartnership and also did not receive a response to a request for information on this issue from the MedPartnership Project Manager.

4.3.6.4.Cooperation and coordination between the Union for the Mediterranean and the other regional organisations

Through its component 'Water and environment' and its 'De-pollution of the Mediterranean Sea initiative', the UfM has strong and natural links with activities conducted by the MAP. Acknowledging this link, these two organisations signed in 2013 a MoU aiming to provide a framework of cooperation on pollution prevention and control of Mediterranean coastal and marine waters, as well as on sustainable development.²⁴¹ The May 2014 UfM Ministerial Meeting on Environment and Climate Change, held in Athens, Greece, recalls the importance to strengthen the cooperation and synergies with the MAP.

The UfM and the MedPartnership also have connected activities and relations. In particular, the UfM Secretariat is member of the MedPartnership Steering Committee.

At the moment, the UfM and GFCM do not have a specific agreement but the UfM Secretariat is currently looking at opportunities to cooperate. ²⁴²

²⁴¹ Decision IG.21/14 Cooperation Agreements.

Personal communication from the UfM Secretariat.

4.3.7. Conclusion

The Mediterranean Sea is a semi-enclosed sea that is connected to the Atlantic Ocean in the west by means of the Strait of Gibraltar, to the Indian Ocean and its adjacent seas in the southeast by means of the Suez Canal, and to the Black Sea and its adjacent waters in the north-east by means of the so-called 'Turkish Straits'. These connections make the Mediterranean Sea a crucial crossroads for international navigation; thus involving not only vessels flying the flag of Mediterranean states but of a large number of non-regional states as well. The need to take due regard of the rights and interest of non-regional states (e.g. the right to fish on the high seas) also ensues from the fact that the Mediterranean Sea still has high seas pockets, even though coastal states could remove these through establishing 200 nm maritime zones.

As the Mediterranean Sea is categorized as a semi-enclosed sea, Article 123 of the UNCLOS imposes on Mediterranean coastal states that are parties to the UNCLOS a commitment ("should") and several qualified obligations ("shall endeavour") to cooperate. Even without these, however, regional cooperation is common sense. Pollution originating from rivers ending up in the Mediterranean Sea or from incidents at sea will often have transboundary impacts. Moreover, many - if not most - of the fish stocks occurring in the Mediterranean Sea are transboundary. In view of these and other characteristics, semi-enclosed seas like the Mediterranean Sea have been identified as separate LMEs early on and are obvious candidates for ecosystem-based management.

The Mediterranean Sea has a longstanding, comprehensive and sophisticated framework for regional marine cooperation. The MAP (and its associated Barcelona Convention and protocols) is among the oldest and most advanced of the UNEP Regional Seas programmes and acted as a pioneer in many issues. The two relevant RFBs - the GFCM and the ICCAT - both apply to the entire Mediterranean Sea and together they cover all fish species (non-tuna and tuna). The mandates of the MAP and the relevant RFBs have gradually become wider. The former has moved from the protection and preservation of the marine environment against pollution towards ecosystem-based management across most sectors and the latter from target fisheries management towards an ecosystem approaches to fisheries management. Moreover, the activities conducted within the MedPartnership project aim to support and complement those developed within the MAP, and the UfM also seeks to synergise with Mediterranean and European initiatives. As a result, the cooperation and coordination between these regional oceans governance mechanisms is both deeply ingrained and extensive.

Despite all these advances and other accomplishments, the Achilles-heel remains the performance of these bodies and their participants in ensuring implementation and compliance. A range of problems contribute to this situation, including the current economic crisis in many states, the lack of a level playing-field caused by fact that the northern Mediterranean coastal states are more developed than the southern Mediterranean coastal states and last, but certainly not least, the various Mediterranean coastal states that have become increasingly unstable in recent years due to armed conflict. Resolving these critical problems is likely to bring more and larger sector- and issue-specific gains - even though perhaps relatively localized - than advances in ecosystem-based management. This is nevertheless no excuse to continue efforts to achieve these latter advances.

5. Options for Regional Oceans Governance Mechanisms

5.1. Preliminary Remarks

The aim of this concluding Chapter is to provide recommendations and options towards applying EBM to regional oceans governance. This means making the existing system more coherent, effective and efficient, including by a better use of scarce available resources (human, financial, logistical, etc.). This may be done through:

- (a) Strengthening existing regional oceans governance mechanisms;
- (b) Creating new regional oceans governance mechanisms (including to replace existing ones) as necessary; and
- (c) Enhancing cooperation and coordination between existing as well as new mechanisms.

In doing so, the following considerations are taken into account:

- (a) Inter-sectoral conflicts at the local, national and regional levels remain sharp despite calls to coherence and synergy;
- (b) Regional oceans governance is made of highly heterogeneous arrangements, which makes it difficult to read and embrace globally. It even challenges the very idea of attempting to provide useful general recommendations;
- (c) This variety is inherent to the governance system and the way it was built over time, to the specificities of contexts and the multiplicity of concerns and objectives addressed;
- (d) It also reflects the fragmentation of competences at the national level. Therefore, in order to improve coherence, the ball is not only and maybe not mainly in the camp of regional oceans governance mechanisms themselves, but in that of national governments;
- (e) Neither inter-sectoral conflicts nor institutional complexity are transitory problems to eliminate on the road to integrated governance. They are key patterns of the context in which recommendations are to be made and action is to be taken; nevertheless
- (f) Additional fragmentation, duplication and overlaps should be avoided as much as possible; raising awareness and building stronger and wider constituencies are essential; and the ecosystem approach should be the driver of all efforts to rationalise the system.

We first draw the attention on three strategic dead-ends that we believe should be avoided in the future, before coming to positive recommendations.

5.2. What should be Avoided in the Future

1. Bypassing existing regional oceans governance mechanisms in cases where they are deemed weak or at least unable to deliver change should be avoided. While it can be considered a pragmatic approach in terms of output delivery, experience already demonstrates that this does not lead to strong outcomes. The last fifty years of international development cooperation show that bypassing inefficient administrations has been a constant temptation of a wide range of donors (see e.g. Olivier de Sardan 1995). Not only does it fail to strengthen governance mechanisms: it actually weakens those which are not supported, making them more difficult partners to work with;

- 2. Developing action plans without seriously considering future implementation issues, means, resources and actors should be avoided. This is true of all governance mechanisms including Regional Seas programmes and LME mechanisms, which have sometimes adopted action plans without enough consideration for implementation requirements and governance coherence; and
- 3. Passively or actively maintaining weak regional oceans governance mechanisms while claiming the importance of the regional approach to ocean governance should be avoided. Independently from, or rather in conjunction with, coordination efforts to avoid duplication and competition for scarce resources, existing mechanisms need to be strengthened in their capacity to execute their mandate and deliver change.

5.3. The Way Forward

Revise the Mandates of Key Players

There is a need to progressively revise the mandates of various regional oceans governance mechanisms so as to improve synergies, complementarities and coherence in the international oceans governance regime as a whole. Depending on specific cases this will require:

- 1. Promoting residual mandates in case no other competent international body exists, along the lines of the OSPAR Commission, which would allow to address new and emerging issues;
- 2. Broadening mandates of RFBs to facilitate EAF;
- 3. Broadening mandates of Regional Seas programmes to ensure EBM, while taking account of the mandates of existing international bodies (including RFBs and relevant global bodies such as IMO and ISA);
- 4. Filling gaps, e.g. in the coverage of ABNJ;

Strengthen the Functioning of Individual Mechanisms

- 5. The shortcomings of regional oceans governance mechanisms are no reason to further weaken them, but to strengthen them;
- 6. Broadening or simply revising the mandates of existing mechanisms may actually be useful only if these mechanisms are strengthened at the same time. For instance, expanding the mandate of an underfunded and understaffed Regional Seas programme to ABNJ is pointless.

Promote Informal Cooperation and Coordination Arrangements

As noted above, the complexity of regional oceans governance is grounded in history and regional contexts, and reflects the diversity of views, concerns and stakeholders in a pluralistic manner. It may thus only be simplified at its margins: the dream of having a simple governance system with single regional bodies managing the marine environment, its resources and its biodiversity within boundaries that fit those of ecosystems may be a seductive utopian horizon but will not come true in a foreseeable future. Therefore, the recommendations of this report to improve coherence and efficiency of the system are to:

- 7. Develop informal mechanisms rather than strive for formal reorganisations:
 - For instance merging the Regional Seas programmes and the RFBs into so-called the Regional Oceans Management Organisations (ROMOs) cannot be a generally

- applicable pathway. While it may be the way forward in a few very specific cases, (i) geographical scopes and participation are too heterogeneous; (ii) national administrations in charge are often separate with different constituencies and diverging logics (usually environmental protection and fisheries development); (iv) inter-sectoral conflicts which are currently visible between fisheries management and environmental protection mechanisms would become less visible but would not necessarily be solved;
- The case of the BCC established in 2007, is interesting but should not be taken as a model: it matches a specific context (with e.g. a very large Regional Seas programme). Its generalisation when regional mechanisms already exist would contribute to the proliferation syndrome. In any case it should be kept in mind that besides the three types of regional oceans governance mechanisms that are examined in this report, there are plenty other mechanisms, some including non-state actors, ranging from regional programmes such as the *Programme Régional Côtier et Marin* (PRCM) in West Africa, regional initiatives such as the Coral Triangle Initiative, regional environmental projects funded by a variety of donors besides the GEF, regional fisheries projects such as SWIOFP in the Indian Ocean, sub-regional agreements such as the Pelagos Sanctuary in the Mediterranean, etc. Trying to fully integrate the governance system formally rather than functionally is therefore a pipe dream.

Box 1 below provides UNEP's 2001 recommendations for improved coordination between RFBs and Regional Seas Conventions which are very much along those lines and remain valid today.

What to do with LME mechanisms?

What to do with LME mechanisms requires specific attention. Many LMEs are only materialised by a GEF project. This raises concerns as to their sustainability, even when second or third phases are planned or underway. At the same time, an increasing number of originally GEF-supported LME projects give birth to formal and perennial organisations such as the would-be GCC, the BCC or the PEMSEA. While this answers the sustainability issue, it raises other concerns about the 'niche' they may occupy in the future. As Christie et al. (2009) put it: "starting the boundary designation from a natural science perspective is questionable from a program feasibility perspective unless governance institutions are to be redesigned along ecological principles - an unlikely outcome". Given that there is no significant sectoral gap in mandates of existing, more formal mechanisms, any governance responsibility that may be given to, or claimed by LME mechanisms, risks leading to more overlaps and inefficiencies. We agree with Bensted-Smith and Kirkman (2010) that "notwithstanding the early success of BCC and the fact that geographic boundaries are not identical, one could ask whether the GEF LME projects should invest in strengthening existing the Regional Seas secretariats and building links between relevant institutions, rather than creating new inter-governmental commissions".

Whereas the added value of LME mechanisms with regard to TDAs and SAPs is widely acknowledged, there is also a widespread expert diagnosis that the governance dimension of LME mechanisms needs further consideration. The GEF, and probably NOAA as well given its key role, should develop and adopt an explicit and comprehensive strategy with regard to LME governance, in cooperation with important partners such as UNEP, UNDP, and FAO

etc. While outlining this strategy goes beyond the objectives of this report, some guiding principles are worth considering:

- 1. Governance, and its knowledge needs, should be first and drive scientific assessments in an iterative process, rather than being perceived as a logical end-product of the assessment process. As Mahon et al. (2009) put it: "if successful informed intervention is the ultimate test of the usefulness of the approach, then the investigation must be designed and integrated to feed into the intervention";
- 2. LME mechanisms may form a platform for scientific assessments, capacity building and on-the-ground interventions, but these should be operated under existing regional oceans governance frameworks wherever possible (e.g. Mediterranean);
- 3. When a new international organisation is deemed necessary to implement the LME approach in a sub-geographic area of a Regional Seas programme, it may be established under this framework as it will be the case for the GCC under the Abidjan Convention;
- 4. Although considered a flagship governance outcome of the LME approach, replication of the BCC scenario should be based on a detailed and context-specific governance gap analysis rather than being considered a generally applicable pathway. In any case such commissions need to build working-relationships with other regional oceans governance mechanisms;
- 5. LME mechanisms should be used primarily as catalysers of much needed changes in existing regional oceans governance mechanisms, as has been the case in the Western, Central and Southern Africa region;
- 6. To allow a clearer governance strategy to be developed, terms and concepts should be clarified promptly. A certain level of confusion has been noticed on organisational matters in the LME literature, which is grounded in the governance weaknesses of the LME approach. For instance, Sherman and Hempel (2008) mention the "partnership between UNEP and the LME approach", but how can an international organisation partner with an approach? Another example is that cooperation and coordination between the Regional Seas programmes, the RFBs and the LME mechanisms is reviewed here, but in parallel the IOC of UNESCO is investigating the complementarity of LMEs, ICM and MPAs within the framework of a GEF project. How can LMEs be ecosystems (by definition), organisations (comparable with the Regional Seas programmes and the RFBs), approaches (according to Sherman and Hempel), management instruments (comparable to MPAs) and GEF projects at the same time? This adds some confusion to an already complex governance system. And this is not by accident but rather because the very nature of what LMEs are, what they are made for and how they relate to formal bodies and mechanisms, have remained unclear over the last 20 years.

Box 1: UNEP's 2001 recommendations for improved coordination between RFBs and Regional Seas Conventions (UNEP 2001, p. 25)

- "The following concrete suggestions are made for options that may lead to an enhanced cooperation on ecosystem-based fishery management:
- Formalise the observer status of the Regional Seas programmes at the meetings of the governing bodies of the RFBs and their technical subsidiary organs, and *vice versa*.
- Exchange data and information available at the level of RFBs and RSCs that may be of mutual interest.
- Establish joint advisory panels and organise joint technical meetings on subjects of mutual interest, as is presently the case between Helsinki and Ospar Commissions and ICES.
- Create formal agreements (e.g. memoranda of understanding) between relevant RSCs and RFBs specifying the scope and modalities of cooperation.
- Seek association and cooperation with the regional components of global programmes providing data and information relevant to ecosystem-based fishery management, such as GOOS and GPA/LBA.
- Design and implement joint programmes between the RFBs and the RSCs taking fully into account the respective mandates, objectives and scope of the RSCs and the RFBs."

References

Abousamra F., Baric A., Saverio Civili F. (2005). Transboundary Diagnostic Analysis for the Mediterranean Sea. UNEP / MAP; Athens.

Alheritiere D. (1982). Marine pollution control regulation: regional approaches. Marine Policy; 6: 162-174.

Banke N. (2013). "The Conservation and Utilization of Marine Mammals in the Arctic Region" in Molenaar, Oude Elferink and Rothwell: 293-321.

Bensted-Smith R., Kirkman H. (2010). Comparison of Approaches to Management of Large Marine Areas. Publ. Fauna & Flora International; Cambridge, UK and Conservation International, Washington DC.

Billé R., Chabason L., Drankier P., Molenaar E.J., Rochette J. (2014). Regional Oceans Governance - Making Regional Seas Programmes, Regional Fishery Bodies and Large Marine Ecosystem Mechanisms Work Better Together. UNEP White Paper; In press.

CBD. (2007). In-depth Review of the Application of the Ecosystem Approach. Barriers to the application of the ecosystem approach. Note by the Executive Secretary. 12th meeting of the SBSTTA, item 3.1 of the provisional agenda, UNEP/CBD/SBSTTA/12/INF/5, 15 June 2007; 3-4. Available at http://www.cbd.int/doc/meetings/sbstta/sbstta-12/information/sbstta-12-inf-05-en.pdf.

Christie P., Pollnac R.B., Fluharty D.L., Hixon M.A., Lowry G.K., Mahon R., Pietri D., Tissot B.N., White A.T., Armada N. & Eisma-Osorio R-L. (2009). Tropical Marine EBM Feasibility: A Synthesis of Case Studies and Comparative Analyses. Coastal Management; 37:3: 374-385.

Cooke A. (2008). BCLME – Final evaluation of the project.

Currie H., Moolla S., Paim D. (2007). Report for the BCLME on the assessment of the status of the Abidjan Convention in the Benguela region and implications for the Benguela Current Commission.

Druel E., Ricard P., Rochette J., Martinez C. (2012). Governance of marine biodiversity in areas beyond national jurisdiction at the regional level: filling the gaps and strengthening the framework for action — Case studies from the North-East Atlantic, Southern Ocean, Western Indian Ocean, South West Pacific and the Sargasso Sea. Study N°04/12, IDDRI and AAMP, Paris, France.

Duda A., Sherman K. (2002). A new imperative for improving management of large marine ecosystems. Ocean & Coastal Management; 45: 797-833.

Ehler C. (2006). A global strategic review. Regional Seas Programme, United Nations Environment Programme.

FAO. (2003), The Ecosystem Approach to Fisheries. Issues, terminology, principles, institutional foundations, implementation and outlook. FAO Fisheries Technical Paper 443. FAO. (2011). Global Sustainable Fisheries Management and Biodiversity Conservation in the Areas Beyond National Jurisdiction (ABNJ): Preserving the World's Last Global Commons. Available at http://www.fao.org/cofi/33199-02b19a0956b086b1a64430e7a73205051.pdf

FAO. (2012). Performance reviews by regional fisheries bodies: introduction, summaries, synthesis and best practices. Volume I: CCAMLR, CCSBT, ICCAT, IOTC, NAFO, NASCO, NEAFC. FAO Fisheries and Aquaculture Circular No. 1072, FIPI/C1072. Available at http://www.fao.org/docrep/015/i2637e/i2637e00.pdf

Freestone D, Johnson D, Ardron J, Killerlain Morrison K, Unger S. (2014), Can existing institutions protect biodiversity in areas beyond national jurisdiction? Experiences from two on-going processes, Marine Policy; 49: 167-175.

Galbiati LP. (2014). Strategic Partnership for the Mediterranean Sea LME. 16th LMEs Meeting with Coastal Partners, Paris, France, 8 - 11 July 2014.

GEF Evaluation Office. (2012). GEF annual performance report 2010. Evaluation Report N°65.

GEF. (2004). Project Development Facility – Request for pipeline entry approval.

GEF. (2011). Results notes – Strategic Partnership for the Mediterranean Sea Large Marine Ecosystem – Regional Component (MedPartnership).

GEF. Determination of priority actions for the further elaboration and implementation of the Strategic Action Programme for the Mediterranean Sea.

Hanich Q., Ota Y. (2013). Moving Beyond Rights-Based Management: A Transparent Approach to Distributing the Conservation Burden and Benefit in Tuna Fisheries. International Journal of Marine and Coastal Law, 28: 135-170.

Hennessey T., Sutinen J. (Eds). (2005). Sustaining Large Marine Ecosystems: The Human Dimension. Elsevier, Amsterdam.

Humphrey S., Gordon C. (2012). Terminal Evaluation of the UNDP-UNEP GEF Project: Combating Living Resources Depletion and Coastal Area Degradation in the Guinea Current LME through Ecosystem-based Regional Actions (GCLME). UNEP Evaluation Office, November.

IEG-Worldbank. (2007), Sourcebook for Evaluating Global and Regional Partnerships and Programmes. Indicative Principles and Standards. Available at http://www.mfcr.cz/cps/rde/xbcr/mfcr/WB Evaluation Sourcebook Global RegionalProgrammes 2007.pdf.

Lugten G. (2010). The Role of International Fishery Organizations and Other Bodies in the Conservation and Management of Living Aquatic Resources. FAO Fisheries and Aquaculture Circular No*1054* (FIPI/C1054): 2010).

Mahon R., Fanning L., McConney P. (2009). A governance perspective on the large marine ecosystem approach. Marine Policy; 33: 317-321.

Molenaar E.J. (1998). Coastal State Jurisdiction over Vessel-Source Pollution. The Hague/Boston/London, Kluwer Law International.

Molenaar E.J. (2003). Participation, Allocation and Unregulated Fishing: The Practice of Regional Fisheries Management Organizations. International Journal of Marine and Coastal Law; 18: 457-480

Molenaar E.J. (2011). Non-Participation in the Fish Stocks Agreement. Status and Reasons. International Journal of Marine and Coastal Law; 26: 195-234.

Molenaar E.J. (2013). "Arctic Fisheries Management", In E.J. Molenaar, A.G. Oude Elferink and D.R. Rothwell (Eds), The Law of the Sea and the Polar Regions: Interactions between Global and Regional Regimes, Martinus Nijhoff Publishers: 243-266.

Molenaar, E.J. (2002). Netherlands Fisheries in a European and International Legal Context. Netherlands Yearbook of International Law; 33: 19-170.

Mossop J. (2013). "Marine Mammals in the Antarctic Treaty System" In Molenaar, Oude Elferink and Rothwell (2013): 267-292

Olivier de Sardan J.-P. (1995) Anthropologie et développement. Essai en socio-anthropologie du changement social. Karthala, Paris, 221 p.

Olsen S.B. et al (Eds.). (2006). A Handbook on Governance and Socioeconomics of Large Marine Ecosystems. Coastal Resources Center, University of Rhode Island.

Rochette J., Billé R. (2012). Strengthening the Western Indian Ocean regional seas framework: a review of potential modalities. Report commissioned by the Indian Ocean Commission. IDDRI; Studies $N^{\circ}02/12$; Paris, France.

Rochette J., Billé R. (2012a). Strengthening the Western Indian Ocean Regional Seas framework: a review of potential modalities. Studies N°02/2012, IDDRI, Paris, France.

Rochette J., Billé R. (2013). Bridging the gap between legal and institutional developments within Regional Seas frameworks. The International Journal of Marine and Coastal Law, 28(3): 433-463.

Rochette J., Billé R. (2013). Bridging the gap between legal and institutional developments within regional seas frameworks. The International Journal of Marine and Coastal Law; 28; 3: 433-463.

Rochette J., Billé, R. (2012b). ICZM Protocols to Regional Seas Conventions: What? Why? How? Marine Policy; 36: 977-984.

Rochette J., Unger S., Herr D., Johnson D., Nakamura T., Packeiser T., Proelss A., Visbeck M., Wright A., Cebrian D. (2014). The regional approach to the conservation and sustainable use of marine biodiversity in areas beyond national jurisdiction. Marine Policy Special Segment; 49: 109-117.

Rochette J., Wemaëre M., Billé R., du Puy-Montbrun G. (2012). A contribution to the interpretation of legal aspects of the Protocol on Integrated Coastal Zone Management in the Mediterranean. UNEP, MAP, PAP/RAC.

Scott K.N. (2013). "Marine Protected Areas in the Southern Ocean" In Oude Elferink G, Molenaar E and Rothwell D.R. (Eds.), The Law of the Sea and Polar Regions: Interaction between Global and Regional Regimes. Leiden; Brill Academic Publishers: 113-135.

Scovazzi T. (1996). The recent developments in the Barcelona System for the protection of the Mediterranean Sea against pollution. The International Journal of Marine and Coastal Law; 11: 95-100.

Scovazzi T. (2011). Note on the establishment of marine protected areas beyond national jurisdiction or in areas where the limits of national sovereignty or jurisdiction have not yet been defined in the Mediterranean Sea. RAC/SPA, Tunis.

Scovazzi T. (2011). Note on the establishment of marine protected areas beyond national jurisdiction or in areas where the limits of national sovereignty or jurisdiction have not yet been defined in the Mediterranean Sea; RAC/SPA; Tunis.

Serdy A. (2011) Postmodern International Fisheries Law, or We Are All Coastal States Now, International Comparative Law Quarterly, 60: 387-422.

Sherman K. (2013). IOC-IUCN-NOAA Large Marine Ecosystem, 15th Consultative Committee Meeting, 10 July 2013, Paris, France.

Sherman K., Hempel G. (Eds). (2008). The UNEP Large Marine Ecosystem Report: A perspective on changing conditions in LMEs of the world's Regional Seas. UNEP Regional Seas Report and Studies N°182.

Strategic Partnership for the Mediterranean Sea Large Marine Ecosystem (MedPartnership). (2014). 2013 Annual Report. UNEP/MAP; Athens.

Susan C, Honey K. (2013). "The Guinea Current LME Project: Results & Status", IOC-IUCN-NOAA Large Marine Ecosystem 15th Consultative Committee Meeting, Paris, France, 10-11 July 2013.

Tanstad M. (2013)."FAO-GEF supported LME projects", IOC-IUCN-NOAA Large Marine Ecosystems 15th Consultative Committee Meeting, Paris, 10-11 July.

UNEP / MAP. Strategic action programme to address pollution from land-based activities. MAP Technical Reports Series No. 119; Athens.

UNEP, GEF. Project Identification - Strategic Partnership for the Mediterranean Sea Large Marine Ecosystem - Regional Component: Implementation of agreed actions for the protection of the environmental resources of the Mediterranean Sea and its coastal areas.

UNEP. (1982). Achievements and planned development of UNEP's Regional Seas Programme and comparable programmes sponsored by other bodies. UNEP Regional Seas Reports and Studies N°1, Nairobi.

UNEP. (2001). Ecosystem-based management of fisheries: Opportunities and challenges for coordination between marine Regional Fishery Bodies and Regional Seas Conventions. UNEP Regional Seas Reports and Studies N°175, Nairobi.

UNEP. (2006), Ecosystems and Biodiversity in Deep Waters and High Seas. Available at http://www.unep.org/regionalseas/publications/reports/RSRS/pdfs/rsrs178.pdf.

UNEP. (2007), Global Strategic Directions for the Regional Seas Programmes 2008-2012: Enhancing the Role of the Regional Seas Conventions and Action Plans. Ninth Global Meeting of the Regional Seas Conventions and Action Plans. Jeddah, Kingdom of Saudi Arabia, 29-31 October 2007. UNEP(DEPI).RS.9/6, 31 October 2007, p. 3. Available at: http://www.unep.org/regionalseas/globalmeetings/9/SD_New/Final_Strategic_Directions_2008_2012.pdf

UNEP. (2009). Ecosystem Management Programme. A New Approach to Sustainability. Available at: http://www.unep.org/themes/freshwater/pdf/ecosystemmanagementprogramme.pdf

UNEP. (2011). Taking Steps toward Marine and Coastal Ecosystem-Based Management - An Introductory Guide, UNEP Regional Seas Reports and Studies No. 189. Available at: http://www.unep.org/pdf/EBM_Manual_r15_Final.pdf.

Vallega A. (2002). The regional approach to the ocean, the ocean regions, and ocean regionalization – a post-modern dilemma. Ocean and Coastal Management; 45: 721-760.

Warner R., Gjerde K., Freestone D. In press. Regional governance for fisheries and biodiversity. In S.M. Garcia, J. Rice, and A.T. Charles (eds) Governance for fisheries and marine conservation. Interactions and co-evolution. Wiley-Blackwell.

Glossary

Body

Generic term that comprises the various institutional entities established by regional oceans governance mechanisms, for instance an intergovernmental organization (e.g. Commission), a Meeting of the Parties (MOP), or a Conference of the Parties (COP).

Coastal state, flag state and port state

The terms 'coastal state', 'flag state' and 'port state' refer to different capacities in which states can act. Depending on the capacity, a state has different rights and obligations under international law. Most states will act in more than one capacity and many in all.

A state acts in its capacity as a flag state with respect to ships that it has given its own nationality (its flag). When a state acts in its capacity as a coastal state, it does so in relation to its own maritime zones. This could be in relation to foreign activities - which are thus also subject to the jurisdiction and control of foreign flag states - or in relation to its own activities, including by vessels flying its own flag. In the latter scenario, a state essentially acts as both a coastal and a flag state - for instance regulation by Namibia of fishing by Namibian vessels in Namibia's own EEZ. The notion of the port state refers to action taken by a state against foreign vessels in one of its ports, e.g. a Namibian vessel in a port in South Africa, for a variety of purposes, e.g. non-compliance with fishing or pollution regulations. States also have rights and obligations with respect to activities undertaken by their nationals (both natural and juridical).

Ecosystem approach

A strategy for the integrated management of land, water and living resources that promotes conservation and sustainable use in an equitable way. ²⁴³

Ecosystem-based management (EBM)

In EBM, the associated human population and economic/social systems are seen as integral parts of the ecosystem. Most importantly, EBM is concerned with the processes of change within living systems and sustaining the services that healthy ecosystems produce. EBM is therefore designed and executed as an adaptive, learning-based process that applies the principles of the scientific method to the processes of management (UNEP 2006; 15).

Ecosystem approach to fisheries (EAF)

An approach to fisheries management that strives to balance diverse societal objectives by taking account of the knowledge and uncertainties about biotic, abiotic and human components of ecosystems and their interactions and applying an integrated approach to fisheries within ecologically meaningful boundaries (FAO 2003; 14).

Governance

The structures, functions, processes, and organizational traditions that have been put in place within the context of a program's authorizing environment to define and achieve objectives in an effective and transparent manner (IEG-Worldbank 2007; 71).

Large marine ecosystem (LME)

-

Secretariat of the Convention on Biological Diversity (2004), The Ecosystem Approach. CBD Guidelines, p. 6. Available at: http://www.cbd.int/doc/publications/ea-text-en.pdf

The concept of LMEs provides a science-based approach for dividing the world's oceans into ecosystem-based units that have management utility. LMEs include geographical areas of oceans that have distinct bathymetry, hydrography, productivity, and trophically dependent populations. The geographical limits of most LMEs are defined by the extent of continental margins and the seaward extent of coastal currents (Olsen et al. 2006; 3).

Regional fishery body (RFB)

A regional body with a mandate relating to the conservation, management and/or development of fisheries. This includes regional bodies whose mandate consists of sustainable use as well as conservation of marine mammals. The paper will devote no attention to 'inland waters-RFBs'.

ANNEX I: Regional Seas Programmes

Antarctic

	Australia, Argentina, Belgium, Brazil, Bulgaria, Canada, Chile, People's Republic of China, Cook Islands, European Union, Finland,
Parties	France, Germany, Greece, India, Italy, Japan, Korea, Mauritius, Namibia, Netherlands, New Zealand, Norway, Pakistan, Panama, Peru,
1 arties	Poland, Russia, South Africa, Spain, Sweden, Ukraine, United Kingdom, United States, Uruguay, Vanuatu.
Mandate	Conservation, including fisheries management, of Antarctic Marine Living Resources in the Southern Ocean.
	According to its Article 1, the Convention applies to the area south of the Antarctic Convergence. The Antarctic Treaty having
Geographical	suspended sovereignty claims, the region is considered as an area to be commonly managed beyond any states national jurisdictions,
coverage	except for the maritime zones of sub-Antarctic islands north of 60 degrees South.
	Framework Convention: namely the Convention on the Conservation of Antarctic Marine Living Resources, adopted in May
	1980 and entered into force in April 1982 (known as the CAMLR Convention). The Convention forms an integral part of the 1959
	Antarctic Treaty System which aims at ensuring "in the interest of all mankind that Antarctica shall continue forever to be used
Governing	exclusively for peaceful purposes and shall not become the scene or object of international discord".
instruments	Conservation measures, which are binding agreements adopted by the Commission in order to support the conservation of Antarctic
	marine living resources and the management of fisheries in the Southern Ocean.
	Resolutions , which are non-binding agreements.
	The Commission for the Conservation of Antarctic Marine Living Resources (CCAMLR), which meets annually to, among other
	matters, adopt conservation measures and other decisions which apply to harvesting activities within the Convention Area. The
	Commission is also responsible for the financial affairs and administration of the organisation.
Institutional	A Secretariat, located in Hobart, Tasmania, Australia.
framework	A Scientific Committee (SC-CAMLR), which provides scientific advice to the Commission. The Scientific Committee has several
	expert Working Groups that meet annually, or as required by the Scientific Committee.
	2 subsidiary bodies, established by the Commission: (i) a Standing Committee on Implementation and Compliance; (ii) a Standing
	Committee on Administration and Finance.
Decision-making	The Commission for the Conservation of Antarctic Marine Living Resources (CCAMLR), which meets annually, is the decision-
0	making body of the regional system. Composed of Contracting Parties' representatives, the Commission can in particular adopt binding
body	conversation measures and non-binding resolutions.
Financial	Not documented
arrangements	110t documented
Cooperation	
agreements with	Not documented
RFMOs and / or	110t documented
LMEs	

Arctic

Parties	Member States includes Canada, Denmark (including Greenland and Faroe Islands), Finland, Iceland, Norway, Russian Federation, Sweden and the United States. In addition, the Council has observers (12 non-Arctic countries, 9 intergovernmental and inter-Parliamentary Organisations and 11 NGOs) as well as "permanent participants", a category created for "active participation and full consultation with the Arctic indigenous representatives". These permanent participants include: the Arctic Athabaskan Council (AAC), Aleut International Association (AIA), Gwich'in Council International (GGI), Inuit Circumpolar Council (ICC), Russian Association of Indigenous Peoples of the North (RAIPON) and Saami Council (SC).
Mandate	Sustainable Development and Environmental Protection in the Arctic.
Geographical coverage	Not documented
Governing instruments	Strategy: The Arctic Environmental Protection Strategy (AEPS), adopted in 1991. Founding declaration: The Declaration on the establishment of the Arctic Council, Joint communiqué of the governments of the Arctic countries on the establishment of the Arctic Council, adopted in September 1996 in Ottawa, Canada. 2 binding agreements: (i) the Aeronautical and Maritime Search and Rescue Agreement, adopted in May 2011; (ii) the Agreement on cooperation on marine oil pollution preparedness and response in the Arctic, adopted in May 2013.
Institutional framework	A Ministerial meeting of the Arctic Council, a high-level intergovernmental forum held every two years which provides a means for promoting cooperation, coordination and interaction among the Arctic states. A Senior Arctic Officials (SAO) meeting composed of high-level representatives from the eight member states and held every six months to ensure the development of Council activities in accordance with the guidelines laid down by governments. A Secretariat, based in Tromsø, Norway. 6 working groups: (i) Arctic Contaminants Action Program (ACAP); (ii) Arctic Monitoring and Assessment Programme (AMAP); (iii) Conservation of Arctic Flora and Fauna (CAFF), (iv) Emergency Prevention, Preparedness and Response (EPPR), (iv) Protection of the Arctic Marine Environment (PAME), (v) Sustainable Development Working Group (SDWG).
Decision-making	The Ministerial meeting of the Arctic Council is the decision-making body of the regional system. All the decisions of the Council are
body Financial arrangements	taken by consensus. The eight Arctic countries are voting members. Not documented
Cooperation agreements with RFMOs and / or LMEs	Not documented

Baltic Sea

Parties	Denmark, Estonia, European Community, Finland, Germany, Latvia, Lithuania, Poland, Russia and Sweden.
Mandate	Protection of the Marine Environment of the Baltic Sea Area
Geographical coverage	According to its Article 1, the Convention apply to the Baltic Sea Area defined as "the Baltic Sea and the entrance to the Baltic Sea bounded by the parallel of the Skaw in the Skagerrak at 57° 44.43′N. It includes the internal waters, i.e., for the purpose of this Convention waters on the landward side of the base lines from which the breadth of the territorial sea is measured up to the landward limit according to the designation by the Contracting Parties".
Governing instruments	Action Plan: the Baltic Sea Action Plan, adopted in 2007. Framework Convention: Convention on the Protection of the Marine Environment of the Baltic Sea Area, adopted in 1974, entered into force in May 1980, replaced by the Convention on the Protection of the Marine Environment of the Baltic Sea Area, adopted in 1992 and entered into force in January 2000 (known as the Helsinki Convention). Around 200 Recommendations, which are legally binding agreements.
Institutional framework	A governing body, namely the Helsinki Commission (or the HELCOM Commission) which meets annually and adopts recommendations for the protection of the marine environment. A Secretariat – the HELCOM Secretariat – located in Helsinki, Finland. 6 Working groups, which address different aspects of HELCOM's work in preventing pollution and protecting the Baltic marine environment: (i) the Group for Implementation of the Ecosystem Approach (HELCOM GEAR); (ii) the Nature Protection and Biodiversity Group (HELCOM HABITAT); (iii) the Land-based Pollution Group (HELCOM LAND); (iv) the Maritime Group (HELCOM MARITIME); (v) the Monitoring and Assessment Group (HELCOM MONAS); (vi) the Response Group (HELCOM RESPONSE). 3 Platforms aimed at addressing other important topics: (i) the HELCOM Fisheries and Environment Forum (HELCOM FISH/ENV FORUM); (ii) the HELCOM Agriculture and Environment Forum (HELCOM AGRI/ENV FORUM); (iii) the Joint HELCOM-VASAB Maritime Spatial Planning Working Group (HELCOM VASAB MSP WG).
Decision-making body	The HELCOM Commission is the decision-making body of the regional system. According to Article 20 of the Convention, the duties of the Commission are, in particular, to keep the implementation of this Convention under continuous observation and to make recommendations on measures relating to the purposes of the Convention.
Financial arrangements	Not documented
Cooperation agreements with RFMOs and / or LMEs	Not documented

Black Sea

Parties	Bulgaria, Georgia, Romania, Russian Federation, Turkey, Ukraine
Mandate	Environmental protection and rehabilitation of the Black Sea.
Geographical coverage	According to its Article 1, the Convention applies "to the Black Sea proper with the southern limit constituted for the purposes of this Convention by the line joining Capes Kelagra and Dalyan. For the purposes of [the] Convention the reference to the Black Sea shall include the territorial sea and exclusive economic zone of each Contracting Party in the Black Sea. However, any Protocol to [the] Convention may provide otherwise for the purposes of that Protocol".
Governing instruments	Action Plan: Strategic Action Plan for the Environmental Protection and Rehabilitation of the Black Sea, adopted in November 1996, amended in June 2002 and replaced by the Strategic action plan for the environmental protection and rehabilitation of the Black Sea, adopted in April 2009. Framework Convention: Convention on the protection of the Black Sea against pollution adopted in April 1992 and entered into force in January 1994 (known as the Bucharest Convention). Dumping Protocol: Protocol on the protection of the Black Sea marine environment against pollution by dumping, adopted in April 1992 and entered into force in January 1994. Emergency Protocol: Protocol on cooperation in combating pollution of the Black Sea marine environment by oil and other harmful substances in emergency situations, adopted in April 1992 and entered into force in January 2004. Land-bases sources and activities Protocol: Protocol on protection of the Black Sea marine environment against pollution from land based sources, adopted in April 1992, entered into force in January 2004 and replaced by the Protocol on the protection of the marine environment of the Black Sea from land-based sources and activities, not yet in force. Biodiversity and landscape conversation Protocol: The Black Sea Biodiversity and Landscape Conservation Protocol to the Convention on the Protection of the Black Sea Against Pollution adopted in June 2002 and entered into force in June 2011.
Institutional framework	A Commission, namely the Commission on the protection of the Black Sea against pollution, composed of one representative of each of the Contracting Parties and which meets at least once a year and at request of any one of the Contracting Parties at any time. A permanent secretariat, located in Istanbul, Turkey, which supports the work of the Commission. 7 Advisory groups, regulated by specific terms of reference: (i) Advisory Group on the environmental safety aspects of shipping (ESAS); (ii) Advisory Group on the pollution monitoring and assessment (PMA); (iii) Advisory Group on control of pollution from land based sources (LBS); (iv) Advisory Group on information and data exchange (IDE); (v) Advisory Group on the development of common methodologies for integrated coastal zone management (ICZM); (vi) Advisory Group on the conservation of biological diversity (CBD); (vii) Advisory Group on the environmental aspects of the management of fisheries and other marine living resources (FOLMR). 2 Ad hoc technical working groups: (i) the ad hoc Working Group on the Water Framework Directive, which assists the Black Sea Commission in promoting the principles of the Directive 2000/60/EC of the European Parliament and of the Council establishing a framework for community action in the field of the water policy (Water Framework Directive); (ii) the Joint ad hoc Technical Working

	Group in implementation of the Memorandum of Understanding with the Danube Commission (also referred to as Danube/Black Sea Joint Technical Working Group).
	6 Activity Centres : (i) the activity centre for pollution monitoring and assessment (AC/PMA); (ii) the emergency response activity centre (ERAC), (iii) the activity centre on conservation of biological diversity (AC/CBD); (iv) the activity centre on environmental aspects of management of fisheries and other marine living resources (AC/FOMLR), (v) the activity centre on integrated coastal zone management (AC/ICZM); (vi) the activity centre on control of pollution from land-based sources (AC/LBS).
Decision-making body	The Black Sea Commission is the decision-making body of the Convention. Article to Article 18 of the Convention, the Commission promotes in particular the <i>adoption by the Contracting Parties of additional measures needed to protect the marine environment of the Black Sea</i> .
Financial arrangements	A regional trust fund, fed by states' annual contribution. Contributions from bilateral and multilateral donors for specific projects. In-kind contributions from States Parties (hosting of RAC, seconded-staff, etc.).
Cooperation agreements with RFMOs and / or LMEs	Not documented

Caspian Sea

Parties	Azerbaijan, Iran, Kazakhstan, Russian Federation, Turkmenistan.
Mandate	Protection of the Caspian environment from all sources of pollution including the protection, preservation, restoration and sustainable
	and rational use of the biological resources of the Caspian Sea.
Geographical	Article to its Article 3, the Convention applies "to the marine environment of the Caspian Sea, taking into account its water level
coverage	fluctuations, and pollution from land based sources".
	Action Plan: the Action Plan for the protection and sustainable development of the marine environment of the Caspian Sea adopted in
	November 2003.
Governing	Framework Convention : Convention for the Protection of the Marine Environment of the Caspian Sea adopted in November 2003 in
instruments	Tehran, Iran, and entered into force in August 2006 (known as the Tehran Convention).
	Emergency Protocol: Protocol Concerning Regional Preparedness, Response and Cooperation in Combating Oil Pollution Incidents,
	adopted in August 2011, not yet in force.
Institutional	A Conference of Parties, held every two years.
framework	An interim Secretariat, located in UNEP (Regional Office for Europe, Geneva)
Decision-making	The Conference of the Contracting Parties is the decision-making body of the regional system. According to Article 22 of the
body	Convention, it keeps under review the implementation of this Convention, its protocols and the Action Plan and can consider and adopt

	any additional protocols or any amendments to the Convention or to its protocols.
Financial	Not documented
arrangements	1
Cooperation	
agreements with	Not documented
RFMOs and / or	Not documented
LMEs	

East Asian Seas

Parties	Australia, Cambodia, People's Republic of China, Indonesia, Republic of Korea, Malaysia, Philippines, Singapore, Thailand, Vietnam.
Mandate	Protection and Sustainable Development of the Marine and Coastal Areas of the East Asian Region.
Geographical coverage	Not documented
Governing instruments	Action Plan: Action Plan for the Protection and Development of the Marine and Coastal Areas of the East Asian Region, adopted in 1981, replaced by the Action Plan for the Protection and Sustainable Development of the Marine and Coastal Areas of the East Asian Region, adopted in 1994. Strategic Directions: New Strategic Directions for the Coordinating Body of the Seas of East Asia (2008-2012), adopted by the Nineteenth Meeting of COBSEA in January 2008, based on four components – information management, national capacity building, strategic and emerging issues, regional cooperation – and three priority thematic areas: (i) marine and land based pollution; (ii)
	coastal and marine habitat conservation; (iii) management and response to coastal disasters.
Institutional framework	An intergovernmental body, the Coordinating Body on the Seas of East Asia (COBSEA), composed of representatives of member states. A Regional Coordinating Unit, the East Asian Seas Regional Coordinating Unit (EAS/RCU), based in Bangkok, Thailand, which serves as a Secretariat for COBSEA. The work of the COBSEA Secretariat includes: (i) facilitation of the development and coordination of activities under the East Asian Seas Action Plan at national, sub-regional, regional and international levels in concert with other regional and international organizations; (ii) acting as a supervisory body in the implementation and assessment of projects and activities carried out under the purview of the COBSEA; and (iii) serving as a focus for collection and dissemination of information amongst member countries and between the EAS region and other regional seas and relevant international organisations.
Decision-making body	The Coordinating Body on the Seas of East Asia (COBSEA) is the decision-making body of the regional system. According to §34 of the Action Plan, "COBSEA is the overall authority to determine the content of the action plan, to review its progress and to approve its programme of implementation, including the financial implications".
Financial arrangements	A regional trust fund, rules by Annex V of the Action Plan and fed by states' annual contribution. Contributions from bilateral and multilateral donors for specific projects.

Cooperation	
agreements with	Not documented
RFMOs and / or LMEs	

Mediterranean

Parties	Albania, Algeria, Bosnia and Herzegovina, Croatia, Cyprus, Egypt, the European Union, France, Greece, Israel, Italy, Lebanon, Libya,
	Malta, Monaco, Montenegro, Morocco, Slovenia, Spain, Syria, Tunisia, Turkey.
Mandate	Protection of the Marine Environment and the Sustainable Development of the Coastal Areas of the Mediterranean.
	According to its Article 1-1, the geographical coverage of the amended Convention includes "maritime waters of the Mediterranean
	Sea proper, including its gulfs and seas, bounded to the west by the meridian passing through Cape Spartel lighthouse, at the entrance
Geographical	of the Straits of Gibraltar, and to the east by the southern limits of the Straits of the Dardanelles between Mehmetcik and Kumkale
coverage	lighthouses".
	Article 1-3 precise that "any Protocol to this Convention may extend the geographical coverage to which that particular Protocol
	applies". In this regard, the Specially Protected Areas and Biodiversity Protocol covers areas beyond national jurisdiction (article 9-1).
	Action Plan: Action Plan for the Mediterranean, adopted in 1976 and replaced by the Action Plan for the Protection of the Marine
	Environment and the Sustainable Development of the Coastal Areas of the Mediterranean (MAP Phase II), adopted in 1995.
	Framework Convention: Convention for the Protection of the Mediterranean Sea Against Pollution, adopted in 1976, amended in
	1995 and renamed Convention for the Protection of the Marine Environment and the Coastal Region of the Mediterranean (known as
	the Barcelona Convention).
	Dumping Protocol: Protocol for the Prevention of Pollution in the Mediterranean Sea by Dumping from Ships and Aircraft adopted on
	16 February 1976 in Barcelona, Spain, entered into force on 12 February 1978, amended on 10 June 1995 in Barcelona, Spain and recorded as Protocol for the Prevention and Elimination of Pollution in the Mediterranean Sea by Dumping from Ships and Aircraft or
	Incineration at Sea, not yet in force.
Governing	Prevention and Emergency Protocol: Protocol Concerning Cooperation in Combating Pollution of the Mediterranean Sea by Oil and
instruments	other Harmful Substances in Cases of Emergency adopted on 16 February 1976 in Barcelona, Spain, entered into force on 12 February
	1978 and replaced by the Protocol Concerning Cooperation in Preventing Pollution from Ships and, in Cases of Emergency,
	Combating Pollution of the Mediterranean Sea, adopted on 25 January 2002 in Malta and entered into force on 17 March 2004.
	Land-based sources and activities Protocol: Protocol for the Protection of the Mediterranean Sea against Pollution from Land-Based
	Sources adopted on 17 May 1980 in Athens, Greece, entered into force on 17 June 1983 and replaced by the Protocol for the Protection
	of the Mediterranean Sea against Pollution from Land-Based Sources and Activities adopted on 7 March 1996 in Syracuse, Italy and
	entered into force on 11 May 2008.
	Specially Protected Areas and Biodiversity Protocol : Protocol concerning Mediterranean Specially Protected Areas adopted on 3
	April 1982 in Geneva, Switzerland, entered into force on 23 March 1986, replaced by the Protocol Concerning Specially Protected

	Areas and Biological Diversity in the Mediterranean, adopted on 10 June 1995 in Barcelona, Spain and entered into force on 12
	December 1999.
	Offshore Protocol : Protocol for the Protection of the Mediterranean Sea against Pollution Resulting from Exploration and Exploitation
	of the Continental Shelf and the Seabed and its Subsoil adopted on 14 October 1994 in Madrid, Spain and entered into force on 24
	March 2011.
	Hazardous Wastes Protocol: Protocol on the Prevention of Pollution of the Mediterranean Sea by Transboundary Movements of
	Hazardous Wastes and their Disposal, adopted on 1st October 1996 in Izmir, Turkey and entered into force on 19 January 2008.
	ICZM Protocol: Protocol on Integrated Coastal Zone Management in the Mediterranean adopted on 21 January 2008 in Madrid, Spain
	and entered into force on 24 March 2011.
	A Conference of Parties, held every two years.
	A Regional Coordinating Unit, based in Athens, Greece.
	6 Regional Activity Centres : (i) the Blue Plan Regional Activity Centre (BP/RAC), based in Sophia-Antipolis, France; (ii) the Priority
	Actions Programme Regional Activity Centre (PAP/RAC), based in Split, Croatia; (iii) the Specially Protected Areas Regional Activity
	Centre (SPA/RAC) based in Tunis, Tunisia; (iv) the Regional Marine Pollution Emergency Response Centre for the Mediterranean Sea
	(REMPEC) based in Malta; (v) the Regional Activity Centre on Information and Communication (INFO/RAC) based in Rome, Italy;
Institutional	(vi) the Cleaner Production Regional Activity Centre (CP/RAC), based in Barcelona, Spain.
framework	An advisory body: the Mediterranean Commission on Sustainable Development (MCSD). Composed of representatives of the 22
	Contracting Parties as well as 15 rotating representatives from local authorities, business community and NGOs, the MCSD is a think-
	tank on policies for promoting sustainable development in the Mediterranean basin. It coordinated the preparation of the Mediterranean
	Strategy on Sustainable Development (MSSD), which was adopted by the Contracting Parties in 2005.
	A Compliance Committee, an official subsidiary body of the Convention and its Protocols aimed at providing advice and assistance to
	Contracting Parties to assist them comply with their obligations under the Convention and its Protocols and to generally facilitate,
	promote, monitor and secure such compliance.
	The Conference of the Contracting Parties is the decision-making body of the regional system. According to Article 18 of the amended
Decision-making	Convention, the meetings of the Contracting Parties review the implementation of this Convention and the protocols. According to
body	Article 21, Protocols are adopted by the Contracting Parties at a diplomatic conference.
T1 1 1	A regional trust fund, contributed by states' annual contribution.
Financial arrangements	Contributions from bilateral and multilateral donors for specific projects.
	In-kind contributions from States Parties (hosting of RAC, seconded-staff, etc.).
Cooperation	
agreements with	With the General Fisheries Commission for the Mediterranean (GFCM): Memorandum of understanding concluded in May 2012.
RFMOs and / or	With the GEF Strategic Partnership for the Mediterranean Large Marine Ecosystem: the Regional Coordinating Unit of the
	Mediterranean Action Plan is the executive agency of the GEF Strategic Partnership for the Mediterranean Large Marine Ecosystem.

North-East Atlantic

Parties	Belgium, Denmark, the European Union, Finland, France, Germany, Iceland, Ireland, Luxembourg, the Netherlands, Norway, Portugal, Spain, Sweden, Switzerland and the United Kingdom.
Mandate	Protection of the marine environment of the North-East Atlantic.
Geographical coverage	According to its Article 1-a, the Convention applies "to the internal waters and the territorial seas of the Contracting Parties, the sea beyond and adjacent to the territorial sea under the jurisdiction of the coastal state to the extent recognised by international law, and the high seas, including the bed of all those waters and its sub-soil" situated within precise limits specified.
Governing instruments	Strategy: the Strategy of the OSPAR Commission for the protection of the marine environment of the North-East Atlantic (2010–2020), adopted in 2010. Framework Convention: the Convention for the protection of the marine environment of the North-East Atlantic, adopted in September 1992 and entered into force in March 1998 (known as the OSPAR Convention), the result of the unification, up-date and extension of the 1972 Oslo Convention for the prevention of marine pollution by dumping from ships and aircraft and the 1974 Paris Convention for the prevention of marine pollution from land-based sources. The Convention contain 5 annexes: Annex I: Prevention and elimination of pollution from land-based sources; Annex II: Prevention and elimination of pollution by dumping or incineration; Annex III: Prevention and elimination of pollution from offshore sources; Annex IV: Assessment of the quality of the marine environment; Annex V: Protection and conservation of the ecosystems and biological diversity of the maritime area (adopted in 1998). Binding decisions and non-binding recommendations.
Institutional framework	A Commission knows as the OSPAR Commission, made up of representatives of each of the Contracting Parties. A Secretariat, based in London, UK, which administers the work under the Convention, coordinates the work of the Contracting Parties and runs the formal meeting schedule of OSPAR. 6 Committees,: (i) the Environmental Assessment and Monitoring Committee (ASMO); the Biodiversity Committee (BDC); the Eutrophication Committee (EUC); the Hazardous Substances Committee (HSC); the Offshore Industry Committee (OIC); the Radioactive Substances Committee (RSC).
Decision-making body	The meeting of the OSPAR Commission is the decision-making body of the regional system. The Commission has the duty, in particular, to supervise the implementation of the Convention (article 10), to adopt decisions or recommendations (article 13) and amend the Convention (article 15).
Financial arrangements	Not documented
Cooperation agreements with RFMOs and / or LMEs	Not documented

North-East Pacific

Parties	Colombia, Costa Rica, El Salvador, Guatemala, Honduras, Mexico, Nicaragua, Panamá.
Mandate	Protection and Sustainable Development of the Marine and Coastal Areas of the North-East Pacific
Geographical coverage	According to its Article 2, "the scope of application of this Convention comprises the maritime areas of the Northeast Pacific".
Governing instruments	Action Plan: Plan of Action for the Protection and Sustainable Development of the Marine and Coastal Areas of the North-East Pacific, adopted in February 2002. Framework Convention: Convention for Cooperation in the Protection and Sustainable Development of the Marine and Coastal Environment of the North-East Pacific, adopted in February 2002 (known as the Antigua Convention).
Institutional	An Intergovernmental meeting, held every two years.
framework	A provisional secretariat, based in Guatemala City, Guatemala
Decision-making body	Not documented
Financial arrangements	Not documented
Cooperation agreements RFMOs and / or LMEs	Not documented

North-West Pacific

Parties	The People's Republic of China, the Republic of Korea, Japan, the Russian Federation.
Mandate	Protection, Management and Development of the Marine and Coastal Environment of the Northwest Pacific Region.
Geographical	According to the Action Plan, the geographical scope of NOWPAP covers the marine environment and coastal zones "from about 121
coverage	degree E to 143 degree E longitude and from approximately 33 degree N to 52 degree N latitude".
	Action Plan: Action Plan for the Protection, Management and Development of the Marine and Coastal Environment of the Northwest
	Pacific Region (NOWPAP), adopted in Seoul, Republic of Korea, in September 1994.
Governing	Strategy : NOWPAP Medium term Strategy 2012-2017, adopted in Beijing, People's Republic of China, in December 2011, which
instruments	focuses on 5 priority areas: (i) integrated coastal and river basin management; (ii) regular assessments of the state of the marine
	environment; (iii) pollution prevention and reduction, including harmful substances, hazardous waste and marine litter; (iv)
	biodiversity conservation (including alien invasive species) and (v) climate change impacts.
Institutional	An Intergovernmental meeting held each year and composed of representatives of the member states.
framework	A Regional Coordinating Unit, co-hosted in Toyama, Japan, and in Busan, Republic of Korea.

	4 Regional Activity Centres: (i) the Special Monitoring & Coastal Environmental Assessment Regional Activity Centre (CEARAC),
	based in Toyama, Japan; (ii) the Data and Information Network Regional Activity Centre (DINRAC), based in Beijing, China; (iii) the
	Pollution Monitoring Regional Activity Centre (POMRAC), based in Vladivostok, Russian Federation; (iv) the Marine Environmental
	Emergency Preparedness and Response Regional Activity Centre (MERRAC), based in Daejeon, Korea.
Decision-making	The Intergovernmental meeting is the decision-making body of the regional system. According to Article 25 of the Action Plan,
body	"policy guidance and decision-making for the Action Plan will be provided by regular Intergovernmental Meetings". The NOWPAP
Dody	Intergovernmental Meeting meets annually.
Budget and financial	A regional trust fund, fed by states' annual contribution.
_	Contributions from bilateral and multilateral donors for specific projects.
arrangements	In-kind contributions from States Parties (hosting of RAC, seconded-staff, etc.).
Cooperation	
agreements with	NOWPAP is a member of the PEMSEA and there is cooperation between NOWPAP and YSLME as well as NOWPAP and PICES.
RFMOs and / or	NOWEAR IS a member of the reviseA and there is cooperation between NOWFAR and 1 selvice as well as NOWFAR and FICES.
LMEs	

Pacific

Parties	Australia, Cook Islands, Fiji, France, Kiribati, Marshall Islands, Micronesia, Federated States of Nauru, New Zealand, Niue, Palau,	
rarues	Papua New Guinea, Samoa, Solomon Islands, Tonga, Tuvalu, United States, Vanuatu.	
Mandate	Protection of Natural Resources and Environment of the South Pacific Region.	
Geographical	According to its Article 2-a, the Convention comprises "the 200 nautical mile zones" of Contracting Parties and the "those areas of	
coverage	high seas which are enclosed from all sides by the 200 nautical mile zones", the so-called "high seas pockets".	
	Action Plan: Pacific Regional Environment Programme Strategic Plan 2011–2015, adopted in September 2010.	
	Framework Convention: Convention for the Protection of Natural Resources and Environment of the South Pacific Region adopted in	
	November 1986 and entered into force in August 1990 (known as the Noumea Convention).	
G	Dumping Protocol : Protocol for the prevention of pollution of the South Pacific Region by dumping, adopted in November 1986 and entered into force in 1990.	
Governing instruments	Emergency Protocol : Protocol concerning cooperation in combating pollution emergencies in the South Pacific Region adopted in November 1986 and entered into force in 1990.	
	Noxious substances pollution Protocol : Protocol on hazardous and noxious substances pollution, preparedness, response and cooperation in the Pacific Region, adopted in 2006, not yet in force.	
	Oil pollution Protocol: Protocol on oil Pollution preparedness, response and cooperation in the Pacific Region, adopted in 2006, not	
	yet in force.	
Institutional A Conference of Parties, held every two years.		

framework	A Secretariat provided by the Secretariat of the Pacific Regional Environment Programme (SPREP) and based in Apia, Samoa.	
Decision-making body	The Conference of Parties is the decision-making body of the regional system. According to Article 22 of the Convention, the Conference of Parties holds meetings every two years and, in particular, reviews the implementation of the Convention and its Protocols, and adopts reviews and amends as required annexes to the Convention and to its Protocols.	
Financial arrangements	Not documented	
Cooperation agreements with RFMOs and / or LMEs	Not documented	

Red Sea and Gulf of Aden

Parties	Djibouti, Egypt, Jordan, Saudi Arabia, Somalia, Sudan, Yemen.	
Mandate	Conservation of the marine environment and coastal areas of the Red Sea and the Gulf of Aden.	
Geographical	graphical Article to its Article 2, the Convention applies "to the entire sea area, taking into account integrated ecosystems of the Red Sea,	
coverage	Aqaba, Gulf of Suez, Suez Canal to its end on the Mediterranean, and the Gulf of Aden".	
	Action Plan: Action Plan for the conservation of the marine environment and coastal areas of the Red Sea and the Gulf of Aden,	
	adopted in 1976 and revised in 1995.	
	Framework Convention: Regional Convention for the conservation of the Red Sea and Gulf of Aden environment adopted in	
	February 1982 and entered into force in August 1985 (known as the Jeddah Convention).	
	Emergency Protocol: Protocol concerning regional Cooperation in combating pollution by oil and other harmful substances in cases	
Governing	of emergency, adopted in February 1982 and entered into force in August 1985.	
instruments	Biodiversity and Protected Areas Protocol: Protocol concerning the conservation of biological diversity and the establishment of	
	network of protected areas in the Red Sea and Gulf of Aden, adopted in 2005, not yet in force.	
	Land-based sources and activities Protocol: Protocol concerning the protection of the marine environment from land-based activities	
	in the Red Sea and Gulf of Aden, adopted in 2005, not yet in force.	
	Technical Cooperation Protocol : Protocol concerning technical cooperation to facilitate exchange and transfer of experts, technicians,	
	equipment and materials in cases of emergency, adopted in July 2009, not yet in force.	
	An Intergovernmental body, namely the Regional Organisation for the Conservation of the Environment of the Red Sea and	
Institutional	Gulf of Aden (PERSGA), governed by a Council formed of Ministers handling environmental affairs in each PERSGA member	
framework	states.	
	A General Secretariat, based in Jeddah in the Kingdom of Saudi Arabia.	

Decision-making body The Council is the decision-making body of the regional system. According to Article 17 of the Convention, the Council ordinary meeting each year and, in particular, keeps under review the implementation of the Convention and its protocol can adopt review and amend, as required, the annexes to this Convention and to its protocols.		
Financial arrangements	Not documented	
Cooperation agreements with RFMOs and / or LMEs	With the ROPME Regional Sea Programme: In 1995, the Regional Organisation for the Protection of the Marine Environment (ROPME) and PERSGA agreed to coordinate their work through consultation on areas of common-interest, information and expertise exchange, and to extend invitations to attend relevant meetings.	

ROPME Sea

Parties	Bahrain, Iran, Iraq, Kuwait, Oman, Qatar, Saudi Arabia, United Arab Emirates.	
Mandate	Protection of the Marine Environment and the Coastal Areas.	
Geographical coverage	According to its Article 2, the Convention applies "to the sea area in the Region bounded in the south by the following rhumb lines: from Ras Dharbat Ali (16°39'N, 53°3'30"E) to a position 16°00'N, 53° 25'E; thence through the following positions: 17°00'N, 56° 30'l and 20° 30'N, 60° 00'E to Ras Al-Fasteh (25°04'N, 61°25'E). The Sea Area shall not include internal waters of the Contracting States unless it is otherwise stated in the present Convention or in any of its protocols".	
Governing instruments	Action Plan: Action Plan for the Protection of the Marine Environment and the Coastal Areas of Bahrain, Iran, Iraq, Kuwait, Oman, Qatar, Saudi Arabia and the United Arab Emirates, adopted in April 1978. Framework Convention: the Regional Convention for cooperation on the protection of the marine environment from pollution adopted in April 1978 and entered into force in July 1979 (known as the Kuwait Convention). Emergency Protocol: Protocol concerning regional cooperation in combating pollution by oil and other harmful substances in cases of emergency, adopted in April 1978 and entered into force in July 1979. Offshore Protocol: Protocol concerning marine pollution resulting from exploration and exploitation of the continental shelf, adopted in March 1989 and entered into force in February 1990. Land-based sources and activities Protocol: Protocol for the protection of the marine environment against pollution from land-based sources, adopted in February 1990 and entered into force on January 1993. Hazardous Wastes Protocol: Protocol on the control of marine transboundary movements and disposal of hazardous wastes and other wastes, adopted in March 1998, not yet in force.	
Institutional framework	An Intergovernmental council composed of the Contracting States' representatives. A Secretariat, based in Kuwait. A Judicial Commission, which has (i) jurisdiction to settle disputes between the Contracting States, (ii) jurisdiction in disputes	

	relating to the determination of civil liability and compensation for damage resulting from pollution of the marine environment, (iii)	
	jurisdiction to give an advisory opinion in all legal questions at the request of the Council.	
Decision-making	The Council is the decision-making body of the regional system. According to Article 17 of the Convention, the Council holds one	
body	ordinary meeting each year and, in particular, keeps under review the implementation of the Convention and its protocols. The Council	
bouy	can adopt review and amend, as required, the annexes to this Convention and to its protocols.	
Financial	Not documented	
arrangements	Not documented	
Cooperation	With PERSGA: In 1995, the Regional Organisation for the Protection of the Marine Environment (ROPME) and PERSGA agreed to	
agreements with		
RFMOs and / or	coordinate their work through consultation on areas of common-interest, information and expertise exchange, and to extend invitations	
LMEs	to attend relevant meetings.	

South Asian Seas

Parties	Afghanistan, Bangladesh, Bhutan, India, Maldives, Nepal, Pakistan and Sri Lanka.	
Mandate	Protection and Management of the Marine and Coastal Environment of the South Asian Seas Region.	
Geographical coverage	Not documented	
Governing instruments	Action Plan: Action Plan for the Protection and Management of the Marine and Coastal Environment of the South Asian Seas Region,	
Institutional framework	 adopted in March 1995. A Governing Council (hosted by SACEP) a deliberative and review body responsible for determining policies, strategies and programmes which is represented at the ministerial level and periodically meets to take decisions of strategic significance. A Consultative Committee, responsible for facilitating implementation of policies, strategies and programmes determined by the governing council. A Secretariat, provided by the South Asia Cooperative Environment Programme (SACEP), and based in Colombo, Sri Lanka. 	
Decision-making body	The Governing Council is the decision body of the Action Plan.	
Budget and financial arrangements Annual country contributions from the member countries on an agreed scale of assessment. Hosting and support facilities provided from the Government of Sri Lanka as the host country of the secretariat. Contributions from bilateral and multilateral donors for specific projects.		
Cooperation agreements with RFMOs and / or LMEs	Not documented	

South-East Pacific

Parties	Chile, Colombia, Ecuador, Panamá, Perú.	
Mandate	Protection of the marine environment and coastal areas of the South-East Pacific.	
Geographical coverage	Not documented	
Action Plan: Action Plan for the protection of the marine environment and coastal areas of the South-East Pacific, a November 1981. Framework Convention: Convention for the protection of the marine environment and coastal areas of the South-East Pacific in November 1981 and entered into force in 1986 (known as the Lima Convention). Emergency Protocol: Agreement on regional cooperation in combating pollution in the South East Pacific by hydrocarbons and other harmful substances in cases adopted in July 1983 and entered into force in 1987. Land-based sources Protocol: Protocol for the protection of the South East Pacific against pollution from land-based in 1983 and entered into force in 1986. Protected Areas Protocol: Protocol for the conservation and management of protected marine and coastal areas of the Pacific, adopted in 1989 and entered into force in 1994. Radioactive Pollution: Protocol for the protection of the South East Pacific from radioactive pollution, adopted in 1 into force in 1995. El Nino Protocol: Protocol on the regional program for the study of the El Nino phenomenon in the South East Pacific adopted in November 1992.		
Institutional framework	Not documented	
Decision-making body	Not documented	
Financial arrangements	Not documented	
Cooperation agreements with RFMOs and / or	Not documented	

LME	
LMEs	

Western Indian Ocean

Parties	Comoros, France, Kenya, Madagascar, Mauritius, Mozambique, Seychelles, Somalia, Tanzania, South Africa.		
Mandate	Protection, Management and Development of the Marine and Coastal Environment of the Western Indian Ocean.		
Geographical coverage	According to its Article 2-b, the amended Convention "covers the riparian, marine and coastal environment including the watershed of the Contracting Parties to this Convention. The extent of the watershed and of the coastal environment to be included within the Convention area shall be indicated in each protocol to this Convention".		
	Action Plan: Action Plan for the Protection, Management and Development of the Marine and Coastal Environment of the Eastern African region, adopted in 1981. Framework Convention: The Convention for the Protection, Management and Development of the Marine and Coastal Environment		
Governing	of the Eastern African Region, adopted in June 1985, entered into force in May 1996, amended in March 2010 and renamed Amended Nairobi Convention for the Protection, Management and Development of the Marine and Coastal Environment of the Western Indian Ocean, not yet in force (known as the Nairobi Convention).		
instruments	Protected Areas Protocol: Protocol Concerning Protected Areas and Wild Fauna and Flora in the Eastern African Region, adopted in June 1985 and entered into force in May 1996.		
	Emergency Protocol: Protocol Concerning Co-operation in Combating Marine Pollution in Cases of Emergency in the Eastern African Region, hereafter Protocol on Pollution Emergencies, adopted in June 1985 and entered into force in May 1996. Land-based sources and activities Protocol: Protocol for the Protection of the Marine and Coastal Environment of the Western Indian Ocean from Land-Based Sources and Activities, adopted in March 2010, not yet in force.		
Institutional framework	A Conference of Parties, held every two years. A Secretariat, located at UNEP's Headquarters based in Nairobi, Kenya. A Regional Coordinating Unit, established in 1997 in Seychelles but not currently functional.		
Decision-making body	The Meeting of Contracting Parties is the decision body of the Action Plan. According to Article 18 of the amended Convention, the meetings of the Contracting Parties, held every two years, review the implementation of this Convention and its related protocols. Protocols are adopted by the Contracting Parties, at a conference of plenipotentiaries (article 19).		
Financial	A regional trust fund, fed by States' annual contribution.		
arrangements Contributions from bilateral and multilateral donors for specific projects.			
Cooperation agreements with RFMOs and / or LMEs	Not documented		

Western, Central and Southern Africa

	Angele Desig Company Come Vanda Compa Cotte d'Ivaire Demogratic Despublic of Compa Equatorial Crimes Color Complia		
Parties	Angola, Benin, Cameroon, Cape Verde, Congo, Cote d'Ivoire, Democratic Republic of Congo, Equatorial Guinea, Gabon, Gambia,		
Ghana, Guinea, Guinea-Bissau, Liberia, Mauritania, Namibia, Nigeria, Sao Tome and Principe, Senegal, Sierra			
Mandate	Protection, Management and Development of the Marine and Coastal Environment of the Atlantic Coast of the West, Central and		
	Southern Africa Region.		
Geographical	According to its Article 1, the amended Convention covers "the marine environment, coastal zones and related inland waters falling		
coverage	within the jurisdictions of the States of the West, Central and Southern African region, from Mauritania to South Africa".		
	Action Plan: Action Plan for the Protection and Development of the Marine Environment and Coastal Areas of the West and Central		
	African Region, adopted in 1981.		
	Framework Convention : Convention for cooperation in the protection and development of the marine and coastal environment of the		
	West and Central African Region, adopted in 1981, entered into force in 1984, amended in 2008 and renamed Convention for		
Covernina	Cooperation in the Protection, Management and Development of the Marine and Coastal Environment of the Atlantic Coast of the		
Governing	West, Central and Southern Africa Region (known as the Abidjan Convention).		
instruments	Emergency Protocol : Protocol Concerning Cooperation in Combating Pollution in Cases of Emergency in the Western and Central		
	African Region, adopted in 1981 and entered into force in 1984.		
	Land-based sources and activities Protocol: Protocol concerning the Cooperation in the Protection and Development of marine and		
	coastal environment from land-based sources and activities in the Western, Central and Southern African Region, adopted in June		
	2012, not yet in force.		
T	A Conference of Parties, held every two years.		
Institutional	A Regional Coordinating Unit, based in Abidjan, Ivory Cost.		
framework	A Regional Centre for Cooperation in Case of Emergency, whose institution was decided in 2010 but still to be established.		
D	The meeting of Contracting Parties is the decision-making body of the regional system. According to Article 17 of the amended		
Decision-making	Convention, the meeting of the Contracting Parties, held every two years, reviews the implementation of this Convention and its related		
body	protocols. Protocols are adopted by the Contracting Parties, at a conference of plenipotentiaries (article 18).		
T2:	A regional trust fund, fed by States' annual contribution.		
Financial	Contributions from bilateral and multilateral donors for specific projects.		
arrangements	In-kind contribution of the Ivory Coast , for hosting the Regional Coordinating Unit.		
Cooperation			
agreements with	Not do numeroted		
RFMOs and / or	Not documented		
LMEs			

Wider Caribbean

	Antigua & Barbuda, Bahamas, Barbados, Belize, Colombia, Costa Rica, Cuba, Dominica, Dominican Republic, Grenada, Guatemala,	
Parties	Guyana, Haití, Honduras, Jamaica, México, Nicaragua, Panamá, St. Kitts and Nevis, St. Lucia, St. Vincent & Grenadines, Suriname,	
1 artics	Trinidad & Tobago, United States of America, Venezuela, France, the Netherlands.	
Mandate Protection and Development of the Marine Environment in the Wider Caribbean Region.		
	According to its Article 2-1, the Convention applies to "the marine environment of the Gulf of Mexico, the Caribbean Sea and the areas	
Geographical	of the Atlantic Ocean adjacent thereto, south of 30 deg north latitude and within 200 nautical miles of the Atlantic coasts of the States	
coverage	referred to in article 25 of the Convention".	
	Action Plan: the Caribbean Action Plan, adopted in 1981.	
	Framework Convention : the Convention for the Protection and Development of the Marine Environment in the Wider Caribbean	
	Region adopted in March 1983 and entered into force in October 1986 (known as the Cartagena Convention).	
Coronnina	Emergency Protocol: Protocol Concerning Cooperation in Combating Oil Spills in the Wider Caribbean Region, adopted in March	
Governing instruments	1983 and entered into force in October 1986.	
mstruments	Protected Areas Protocol: Protocol Concerning Specially Protected Areas and Wildlife (SPAW) in the Wider Caribbean Region,	
	adopted in January 1990 and entered into force in June 2000.	
	Land-based sources and activities Protocol: Protocol Concerning Pollution from Land-Based Sources and Activities adopted in	
	October 1999 and entered into force in August 2010.	
	A Conference of Parties, held every two years, which, in particular, reviews the implementation of this Convention and its protocols.	
	A Regional coordinating unit, i.e. the Caribbean Regional Co-ordinating Unit (CAR/RCU), located in Kingston, Jamaica and	
Institutional	which serves as Secretariat to the Caribbean Environmental Programme (CEP).	
framework	4 Regional Activity Centres: (i) the Regional Marine Pollution Emergency Information and Training Center for the Wider Caribbean	
	(REMPEITC-Caribe), located in Willemstad, Curação; the Institute of Marine Affairs (IMA), located in Trinidad, Trinidad and	
	Tobago; the Regional Activity Centre for Areas and Species Specially Protected (RAC/SPAW), located in Basse-Terre, Guadeloupe,	
	France; (iv the Centre of Engineering and Environmental Management of Coasts and Bays (CIMAB), located in Havana, Cuba. The meeting of the Contracting Parties is the decision-making body of the regional system. According to Article 16 of Convention, the	
Decision-making	meeting of the Contracting Parties reviews the implementation of this Convention and the protocols. According to Article 17, Protocols	
body	are adopted by the Contracting Parties at conference of plenipotentiaries.	
Financial		
arrangements	Not documented	
Cooperation		
agreements with		
RFMOs and / or	Not documented	
LMEs		

ANNEX II: Regional Fishery Bodies

II.1 Atlantic Ocean

Fishery Committee for the Eastern Central Atlantic (CECAF)

Legal basis	The Fishery Committee for the Eastern Central Atlantic (CECAF) was established in 1967, by Resolution 1/48 adopted by the FAO Council at its Forty-eighth Session held in Rome under Article VI (2) of the FAO Constitution.
	The Rules of procedure were adopted by CECAF at its First Session held in Accra, Ghana (24-28 March 1969). They were amended in November 1992 and in October 2003. 244
Policy instruments	As a body created under Article VI (2), of the FAO constitution, CECAF has only an advisory nature. In fact, even its advisory capacity, under a strict reading of the FAO constitution, would be rather limited, since the statutory objective of bodies created under Article VI(2) is only "to study and report on matters pertaining to the purpose of the Organization". In practice, CECAF has, throughout its history, not only studied the fisheries and the fished stocks in its area of competence, but it has, as well, formulated and recommended specific management measures to be implemented by its members, with the purpose of promoting the sustainable utilization of the living marine resources, in conformity with its Terms of Reference. 245
Cooperation agreements/MoUs	CECAF is a member of the Regional Fishery Body Secretariats Network that meets biennially. 246
Mandate/objective/scope	To promote the sustainable utilization of the living marine resources within its area of competence by the proper management and development of the fisheries and fishing operations. ²⁴⁷
Geographic coverage	High seas and national waters. The Eastern Central Atlantic between Cape Spartel and the Congo river. 248 In spite of the fact that Angolan coast is not included in the area of competence of the Committee, the CECAF Scientific Sub-Committee and its Working Groups' meetings also cover Angolan fishery resources from the northern part of its marine coast with more a tropical affinities, and which are often shared with the countries to the north. 249

http://www.fao.org/fishery/rfb/cecaf/en

http://www.fao.org/docrep/meeting/024/an154e.pdf, p. 7, para. 18.

http://www.fao.org/fishery/rfb/cecaf/en

²⁴⁷ http://www.fao.org/fishery/rfb/cecaf/en http://www.fao.org/fishery/rfb/cecaf/en

²⁴⁸

http://www.fao.org/docrep/meeting/024/an154e.pdf, p. 7, footnotes 13.

	All waters of the Atlantic bounded by a line drawn as follows: from a point on the high water mark on the African Coast at Cape Spartel (Lat. 35°47'N, Long. 5°55'W) following the high water mark along the African Coast to a point at Pontal da Moita Seca (Lat. 6°07'S, Long. 12°16'E) along a rhumb line in a north-westerly direction to a point on 6° South latitude and 12° east longitude, thence due west along 6° South latitude to 20° west longitude, thence due north to 5° north latitude, thence due west to 40° west longitude, thence due north to 36° north latitude, thence due east to 6° west longitude, thence along a rhumb line in a south easterly direction to the original point at Cape Spartel. Except for a few minor details, this area coincides with FAO Statistical Area 34. In spite of the fact that Angola joined CECAF in 2006 and that the Scientific Sub-Committee and its Working Groups also cover Angolan fishery resources from the northern part of its marine coast, the issue of extending the southern boundary of CECAF area of competence has not been revisited as yet.
	Although the CECAF area of competence does include a broad region in the high seas (in fact, its largest part), almost all CECAF activities have been restricted to the areas under national jurisdiction of the member States. ²⁵²
Species/stocks coverage	All living marine resources within its area of competence. ²⁵³
	About 90 species/stocks being assessed/monitored, in some degree, by CECAF, including around 10 pelagics/ north, 15 pelagics/ south, 25 demersals/ north and 40 demersals/ south. About two thirds of these stocks are shared by two or more countries. ²⁵⁴
Parties	CECAF presently has 34 members, including 22 coastal States, 11 non-coastal States, and a regional economic integration organization (the European Union). The Coastal States are: Angola, Benin, Cameroon, Cape Verde, Congo, Congo Democratic Republic, Côte d'Ivoire, Equatorial Guinea, Gabon, Gambia, Ghana, Guinea, Guinea Bissau, Liberia, Mauritania, Morocco, Nigeria, Sao Tome and Principe, Senegal, Sierra Leone, Spain and Togo; and the non-coastal States are: Cuba, France, Greece, Italy, Japan, Korea Republic, Netherlands, Norway, Poland, Romania and the United States of America. ²⁵⁵
	The Committee is composed of Member Nations and Associate Members of the Organization selected by the Director-General. Such Member Nations and Associate Members of the Organization are selected from among Member Nations and Associate Members of the Organization in Africa whose territory borders the Atlantic Ocean from Cape Spartel to the mouth of the Congo River, and such other Member Nations and Associate Members fishing or carrying out research in the sea area concerned or having some other interest in the fisheries thereof, whose contribution to the work of the Committee the Director-General deems to be essential. ²⁵⁶

 $[\]frac{http://www.fao.org/docrep/meeting/024/an154e.pdf}{http://www.fao.org/docrep/meeting/024/an154e.pdf} \,,\, p.8,\, para.\, 19.\\ \frac{http://www.fao.org/docrep/meeting/024/an154e.pdf}{http://www.fao.org/docrep/meeting/024/an154e.pdf} \,,\, p.8,\, para.\, 20.$

http://www.fao.org/docrep/meeting/024/an154e.pdf, p. 9, para. 21.

http://www.fao.org/fishery/rfb/cecaf/en

²⁵⁴

http://www.fao.org/docrep/meeting/024/an154e.pdf p. 10, para. 22. http://www.fao.org/docrep/meeting/024/an154e.pdf p. 10, para. 23. http://www.fao.org/fishery/rfb/cecaf/en 255

Secretariat	The Secretariat is provided by the FAO Regional Office for Africa. It is based in the FAO Building, Regional Office for Africa (RAF), Accra,
	Ghana. 257 The Secretariat is comprised of the Executive Secretary, helped by one staff member only. 258
Institutional framework	The Committee, which is composed of all CECAF member States, is the central body in CECAF. Sessions of the Committee are normally held
	every two years.
	The Committee established a Scientific Sub-Committee in 1998. The main function of the Scientific Sub-Committee is to provide appropriate
	advice to the Committee for fisheries managing decisions.
	At its first meeting in Nigeria, 30-31 October 2000, the Scientific Sub-Committee proposed to establish the following working groups: Working
	Group for Small Pelagics; Working Group for Demersal Species, and; Working Group for Artisanal Fisheries. ²⁵⁹
	Later, the Working groups for small pelagics and for demersal species were subdivided in 2 sub-groups each, the northern sub-group covering the
	area from Morocco to the southern border of Senegal, and the southern sub-group covering the area from Guinea Bissau to Angola, and including
	the islands states. ²⁶⁰
Decision-making	Decisions of the Committee are taken by a majority of the votes cast, unless otherwise provided. Each member has one vote. 261
	One of the problems CECAF has faced along its history has been the relatively low attendance of its members in the meetings of both the
	Committee as well as of the Scientific Sub-Committee. ²⁶²
Financial arrangements	The activities carried out by CECAF have been financed either directly by FAO, such as the work done by the Secretariat, or by extra-budgetary
	funds provided by international agencies, which in recent years comprise countries/agencies such as SIDA, NORAD (Norwegian Agency for
	Development Cooperation), Spain and the Netherlands, inter alia, or by specific projects (e.g. EAF-Nansen Project and Canary Current Large
	Marine Ecosystem - CCLME Project). 263
	No regular contributions by member countries exist, but some member countries contribute to the financing of the working groups. The existence
	of several other organizations in the region, both at regional (ATLAFCO, ICCAT, SEAFO, etc.) and sub-regional (SRFC, FCWC, COREP)
	levels, which already require financial participation by members, was noted as an additional hindrance to CECAF members to contribute further
	to an autonomous budget of the Committee. 264
Expenditures	No autonomous budget, see above.
Further information	http://www.fao.org/fishery/rfb/cecaf/en
	ftp://ftp.fao.org/FI/DOCUMENT/cecaf/cecaf20/default.htm

²⁵⁷

 $[\]frac{http://www.fao.org/fishery/rfb/cecaf/en}{http://www.fao.org/docrep/meeting/024/an154e.pdf}\,,\,p.\,11,\,para.\,26.\\ \frac{http://www.fao.org/fishery/rfb/cecaf/en}{http://www.fao.org/fishery/rfb/cecaf/en}$

http://www.fao.org/docrep/meeting/024/an154e.pdf, p. 6-7, para. 15.

http://www.fao.org/fishery/rfb/cecaf/en

²⁶²

²⁶³

http://www.fao.org/docrep/meeting/024/an154e.pdf p. 11, para. 24. http://www.fao.org/docrep/meeting/024/an154e.pdf p. 12, para. 28. http://www.fao.org/docrep/meeting/024/an154e.pdf p. 33, para. 91.

Ministerial Conference on Fisheries Cooperation among African States Bordering the Atlantic Ocean (COMHAFAT)

Legal basis	The first Ministerial Conference took place 30 March-1 April 1989 and issued the Declaration of Rabat.
	The Convention establishing COMHAFAT, "The Atlantic Regional Convention for Fisheries Cooperation," adopted 5 July 1991 in Daker and
	entered into force on 12 July 1995, sets the fields and modalities of regional fisheries cooperation among the member States. 265
	The legal basis for undertaking a reform process was approved in February 2010 during the 8 th Ministerial Conference of ATLAFCO held in
	Accra, Ghana. At that meeting the following major issues were discussed and adopted:
	Amendment to the ATLAFCO/COMHAFAT Protocol;
	An Organizational Structure for the ATLAFCO/COMHAFAT Secretariat;
	Staffing of the ATLAFCO/COMHAFAT Secretariat;
	A Financial Regulation; and
	Financial Contribution by member States
	The Government of Morocco and ATLAFCO in 2009 signed the Headquarters Agreement to give the Organization an international status. 266
Policy instruments	Information not available.
Cooperation	MoU between COMHAFAT and LA BANQUE AFRICAINE DE DEVELOPPEMENT (BAD)
agreements/MoUs	MoU between COMHAT and L'ORGANISATION INTERGOUVERNEMENTALE D'INFORMATION ET DE COOPERATION POUR LA
	COMMERCIALISATION DES PRODUITS DE LA PECHE EN AFRIQUE (INFOPECHE) ²⁶⁷
Mandate/objective/scope	- The promotion and strengthening of regional cooperation on fisheries development;
	- The coordination and harmonization of efforts and capacities of stakeholders for the
	- Conservation and exploitation of fisheries resources. ²⁶⁸
Geographic coverage	Atlantic Eastern Central and Atlantic Southeast: high seas and national waters. 269
Species/stocks coverage	All living marine resources within its area of competence. ²⁷⁰
Parties	22 States (from south of Namibia to north of Morocco)
	Angola, Benin, Cameroon, Cape Verde, Congo, Côte d'Ivoire, Democratic Republic of the Congo, Equatorial Guinea, Gabon, Gambia, Ghana,

http://www.comhafat.org/def.asp?codelangue=23&info=1160

 $[\]frac{http://www.comhafat.org/def.asp?codelangue=23\&info=1159;}{http://www.fao.org/docrep/012/i1493e/i1493e.pdf} \ , p. \ 30$

http://mofa.gov.gh/site/?p=9424

http://www.atlafco.org/def.asp?codelangue=23&info=1168&mere=1150

²⁶⁸

http://www.fao.org/def.asp?codelangue=30&po=2 http://www.fao.org/docrep/012/i1493e/i1493e.pdf, pp. 30-31 269

http://www.fao.org/docrep/012/i1493e/i1493e.pdf , p. 31

	Guinea, Guinea-Bissau, Liberia, Morocco, Mauritania, Namibia, Nigeria, Sao Tome et Principe, Senegal, Sierra Leone and Togo. 271
Secretariat	Since the establishment of ATLAFCO the Secretariat was hosted by the Ministry of Agriculture and Marine Fisheries of the Kingdom of
	Morocco. Since March 2012 a new building, donated by the Kingdom of Morocco and commissioned by Hon. Kwesi Ahwoi (Minister for Food
	& Agriculture), is available to host the Secretariat in Rabat, Marocco. The Government of Ghana through the Ministry of Food & Agriculture has
	adopted and furnished a Meeting Room to be known as the GHANA ROOM at the Headquarters for use by the Secretariat. 272
Institutional framework	• La Conférence des Ministres qui est l'organe d'orientation et de décision en matière de coopération halieutique entre les Etats Membres ;
	• Le Bureau qui est l'organe de coordination et de suivi des activités de la Conférence;
	• Le Secrétariat exécutif qui a pour mission de dynamiser les activités de l'organisation en s'acquittant de toutes les tâches relatives aux aspects
	administratif, organisationnel et de coordination qui lui sont assignées par la Conférence des Ministres et le Bureau. ²⁷³
Decision-making	Information not available.
Financial arrangements	The signing of the Headquarters Agreement and adoption of an Amendment to ATLAFCO/COMHAFAT Protocol in February 2010 enabled
	ATLAFCO to contract a loan from the Overseas Fishery Cooperation Foundation (OFCF) of Japan in 2010 for the establishment of the
	Promotion Fund. 274 This Fund for Fisheries Promotion in Africa is to finance development projects in the field of capacity building of the
	member States in fishing and aquaculture as well as that of assistance in the implementation of international regulations. ²⁷⁵
Expenditures	Information not available.
Further information	http://www.atlafco.org/def.asp?codelangue=23&info=1172
	The website is partly not complete, partly not available/under construction (in English and French).

Regional Fisheries Committee for the Gulf of Guinea (COREP)

Legal basis	Established by the Convention Concerning the Regional Development of Fisheries in the Gulf of Guinea, signed at Libreville, Gabon, on 21 June
	1984. The Convention was superseded by a new Convention of the same name. The new Convention comes into full effect once two-thirds of the
	states have signed it. Since 2008, the COREP is a specialized organization of the Economic Community of Central African States (ECCAS): 276
	Decision N°9/CEEAC/CCEG/XIII/07, by the Conférence des Chefs d'Etat and the ECCAS Government, during the 13th Session Ordinaire, in
	Brazzaville, Congo, on 30 October 2007.
Policy instruments	The COREP has developed and endorsed a strategic plan of action (2009-2015) with support from FAO and based on its CCRF. ²⁷⁷

 $[\]frac{http://www.comhafat.org/def.asp?codelangue=23\&info=1062\&his=1}{http://www.comhafat.org/def.asp?codelangue=23\&info=1139} \\ \frac{http://www.comhafat.org/def.asp?codelangue=23\&info=1062\&his=1}{http://mofa.gov.gh/site/?p=9424}$

http://www.comhafat.org/def.asp?codelangue=23&info=1171 http://mofa.gov.gh/site/?p=9424

²⁷⁵ http://www.atlafco.org/def.asp?codelangue=30&po=2 http://www.fao.org/fishery/rfb/corep/en

http://www.fao.org/fishery/rfb/corep/en

- ·	D 1 1 1 1 2 278
Cooperation	Relation (formal agreement unknown) with the Fishery Committee for the Eastern Central Atlantic. 278
agreements/MoUs	MoU between the NEPAD Planning and Coordinating Agency (NEPAD Agency) and ECCAS, signed the 27 th of June 2011, which is aimed at
	strengthening fisheries governance in central Africa. The agreement aims to support the implementation of joint efforts between the NEPAD
	Agency and ECCAS in assisting the Regional Fisheries Commission (COREP) to strengthen its capacity to implement the regional fisheries
	strategy for central Africa. 279
Mandata/ahiaatina/aaana	Be informed about the situation of <i>fisheries</i> in the region covered by the Convention and gather all data referring to <i>fishing</i> resources; coordinate
Mandate/objective/scope	
	the fishery policies of the member states in the region. ²⁸⁰
Geographic coverage	National waters and inland waters.
	The Gulf of Guinea and inland waters of parties. ²⁸¹
Species/stocks coverage	All living resources within the area of competence. ²⁸²
Parties	Angola, Cameroun, Congo, Congo DR, Equatorial Guinea, Gabon, Sao Tomé and Principe. 283
Secretariat	Located in Libreville, Gabon. ²⁸⁴ The secretariat consists of 2 persons. ²⁸⁵
Institutional framework	It is foreseen that the COREP will be composed of:
	- a Council of Ministers: the governing body;
	- a Technical Committee : to provide advice on scientific and technical issues to the Council of Ministers;
	- a Scientific Sub-Committee: which issues scientific and technical advice to the Technical Committee and the Secretariat; and
	- An Executive Secretariat. ²⁸⁶
Decision-making	The Council of Ministers will meet every 2 years. A special session can be organized on request by a majority of the parties. 287
Financial arrangements	Not available.
Expenditures	Not available.
Further information	http://www.fao.org/fishery/rfb/corep/en
	http://www.un.org/depts/los/Links/COREPpage.htm
	http://www.ceeac-eccas.org/index.php?option=com_content&view=article&id=30&Itemid=53

_

http://www.un.org/depts/los/Links/COREPpage.htm

http://www.nepad.org/fr/foodsecurity/news/2364/nepad-and-eccas-sign-mouagree-strengthen-fisheries-governance

http://www.un.org/depts/los/Links/COREPpage.htm

http://www.fao.org/fishery/rfb/corep/en

http://www.fao.org/fishery/rfb/corep/en

http://www.ceeac-eccas.org/index.php?option=com_content&view=article&id=30&Itemid=53, para. 3.

http://www.ceeac-eccas.org/index.php?option=com_content&view=article&id=30&Itemid=53

http://www.ceeac-eccas.org/index.php?option=com_content&view=article&id=30&Itemid=53

http://www.fao.org/fishery/rfb/corep/en

http://www.ceeac-eccas.org/index.php?option=com_content&view=article&id=30&Itemid=53, para. 6.

Caribbean Regional Fisheries Mechanism (CRFM)

The Caribbean Regional Fisheries Mechanism (CRFM) was established in 2002 by the Conference of Heads of Government of the Caribbean
Community (CARICOM) as a regional fishery body serving the Caribbean region.
The CRFM was officially inaugurated on 27 March 2003, in Belize City, Belize, following the signing of the Agreement Establishing the CRFM
The CRI W was officially manufactured of 27 March 2003, in Belize City, Belize, following the signing of the Agreement Establishing the CRI W
on 4 February, 2002. The CRFM was registered with the Secretariat of the United Nations on 3 February, 2004. 288
The first CRFM Strategic Plan identified 9 priority programmes that were to be addressed through medium-term plans. ²⁸⁹
The Second Strategic Plan (2013-2021), includes a regional strategy and action plan to address climate change and disaster risk management in
fisheries and aquaculture, as well as a Regional Lionfish Strategy. ²⁹⁰
Caribbean Large Marine Ecosystem (CLME) Project Strategic Action Program, a 4-year project funded by the Global Environmental Facility
(GEF).
The CRFM is a member of the Regional Fishery Body Secretariats Network, which meets biennially.
MoU (signed 11 October 2012) for 5 years between CRFM and the Australian National Centre for Ocean Resources & Security (ANCORS) ²⁹¹
To promote and facilitate the responsible utilization of the region's fisheries and other aquatic resources for the economic and social benefits of
the current and future population of the region. ²⁹²
Internal waters, territorial seas and exclusive economic zones (EEZs) of member states. ²⁹³
All fisheries resources. ²⁹⁴
Anguilla, Antigua and Barbuda, The Bahamas, Barbados, Belize, Dominica, Grenada, Guyana, Haiti, Jamaica, Montserrat, St. Kitts and Nevis,
St. Lucia, St. Vincent and the Grenadines, Suriname, Trinidad and Tobago and the Turks and Caicos Islands. ²⁹⁵
Observers include: CARICOM, CNFO, FAO, OECS, UWI, Bermuda and the OECS Secretariat. 296
Other partners: Dominican Republic () ²⁹⁷

²⁰⁰

http://www.fao.org/fishery/rfb/crfm/en

http://www.fao.org/fishery/rfb/crfm/en

http://www.crfm.net/index.php?option=com_k2&view=item&id=171:new-chair-of-crfm-ministerial-council-urges-implementation-of-castries-declaration-on-iuu-fishing-and-caricom-common-fisheries-policy&Itemid=179

http://www.caricom.org/jsp/community_news/CRFM_and_ANCORS_sign_MOU_oct_12.pdf

http://www.fao.org/fishery/rfb/crfm/en

http://www.fao.org/fishery/rfb/crfm/en

http://www.fao.org/fishery/rfb/crfm/en

http://www.crfm.net/index.php?option=com_k2&view=item&layout=item&id=1&Itemid=114

http://www.crfm.net/index.php?option=com_k2&view=item&layout=item&id=61&Itemid=229

http://www.crfm.net/index.php?option=com k2&view=item&layout=item&id=147&Itemid=280

Secretariat	The headquarters is located in Belize City, Belize, and there is a second office located in Kingstown, Saint Vincent and the Grenadines.
	The CRFM Secretariat is the technical unit responsible for: day-to-day coordination and execution of the work programmes; collaborating with
	national fisheries authorities; mobilizing resources; and managing the institutional networking to promote its optimal involvement and efficient
	functioning. ²⁹⁸
Institutional framework	The Ministerial Council (ministers responsible for fisheries) has responsibility for, <i>inter alia</i> , policies, resource allocation, cooperative
	agreements and related decision-making. The Ministerial Council shall meet in regular session once a year and in such special sessions as may be
	necessary to perform its functions.
	The Caribbean Fisheries Forum (heads of national fisheries administrations) provides technical leadership to the CRFM, including the provision
	of scientific advice to the Ministerial Council, and oversight to the operations of the CRFM Secretariat. ²⁹⁹ The Forum is made up of one
	representative from each Member; each Associate Member and each Observer. 300
Decision-making	Each Member of the Mechanism shall nominate a Minister of Fisheries to represent it on the Ministerial Council and such representative shall
	have one vote. ³⁰¹
	Unless otherwise provided, decisions of the deliberative organs of the Mechanism shall be reached by consensus. In the absence of consensus
	decisions shall be deemed adopted, if supported by a qualified majority of three-quarters (3/4) of the Member States comprising the Mechanism. 302
Financial arrangements	The CRFM is financed through Member States annual contributions and donor funding for specific projects. 303
Expenditures	The Budget of the Mechanism shall be prepared by the Technical Unit and presented to the Ministerial Council for approval after examination
_	and recommendation by the Forum. The Budget of the Mechanism shall be prepared by the Technical Unit and presented to the Ministerial
	Council for approval after examination and recommendation by the Forum. 304
	Summary Budget of the Annual Work Plan (AWP) for P.Y. 2012 / 2013 totals US\$1,875,738 (EC\$5,042,360) to be financed as follows: Member
	States Contribution US\$1,126,282 and International Development Partners US\$749,456. In addition, projected indirect financing of
	US\$2,176,345 by other International Development Partners and Collaborators is captured as inputs to the regional programme. These financial
	resources, although not directly under the management of the CRFM Secretariat, support our regional programme. ³⁰⁵
Further information	http://www.fao.org/fishery/rfb/crfm/en
i di dici mioi mation	http://www.crfm.net/index.php?option=com_k2&view=item&layout=item&id=1&Itemid=114

[.]

http://www.fao.org/fishery/rfb/crfm/en

http://www.fao.org/fishery/rfb/crfm/en

http://www.crfm.net/index.php?option=com_k2&view=item&layout=item&id=1&Itemid=114

http://www.caricom-fisheries.com/LinkClick.aspx?fileticket=k2y%2b0jOz%2ffY%3d&tabid=56, Art. 7.

http://www.caricom-fisheries.com/LinkClick.aspx?fileticket=k2y%2b0jOz%2ffY%3d&tabid=56, Art. 14(2).

http://www.fao.org/fishery/rfb/crfm/en; http://www.caricom-fisheries.com/LinkClick.aspx?fileticket=k2y%2b0jOz%2ffY%3d&tabid=56, Art. 15(1).

http://www.caricom-fisheries.com/LinkClick.aspx?fileticket=k2y%2b0jOz%2ffY%3d&tabid=56, Art. 16

http://www.caricom-fisheries.com/LinkClick.aspx?fileticket=z0C11BCgjoA%3d&tabid=90, p. 1.

Fishery Committee for the West Central Gulf of Guinea (FCWC)

Legal basis	The FCWC was established in July 2006 at the Ministerial Meeting in Abidjan. The Meeting issued a declaration to endorse the establishment of the Committee and approve the hosting of the Secretariat in Tema, Ghana.
	The first Ministerial Conference in Cotonou, Benin, November 2007 approved the Convention for the Establishment of the Fishery Committee as well as the rules of procedure.
	A legal framework gradually consolidated:
	2006: Ministerial Declaration of Abidjan, establishing the Committee
	2007: Adoption of Cotonou Convention, establishing the Committee
	2008: Adoption of the structure of the Secretariat and a permanent funding mechanism to support the Committee's activities,
	2009: Ministerial Declaration of Accra, combating illegal fishing and adoption of the regional action plan against illegal fishing. 306
Policy instruments	The strategies which FCWC implements to achieve it's strategically goals, as well as the elements of success for each area of interest, are presented in a table on its website. 307
Cooperation	Information not available.
agreements/MoUs	
Mandate/objective/scope	To promote cooperation among the contracting parties with a view to ensuring, through appropriate management, the conservation and optimum utilization of the living marine resources covered by the Convention and encouraging sustainable development of fisheries based on such resources. ³⁰⁸
Geographic coverage	All marine waters under national jurisdiction of the contracting parties as well as to all living marine resources, without prejudice to the management responsibilities and authorities of other competent fisheries management organizations or arrangements in the area. ³⁰⁹
Species/stocks coverage	The Committee covers all living marine resources, without prejudice to the management responsibilities and authorities of other competent fisheries management organizations or arrangements within the area of competence. 310
Parties	Liberia, Togo, Nigeria, Ghana, Cote d'Ivoire, Benín. ³¹¹
Secretariat	Located in Tema, Ghana. 312

³⁰⁶

http://www.fao.org/fishery/rfb/fcwc/en and http://www.fcwc-fish.org/index.php?option=com content&view=article&id=74&Itemid=482

http://www.fcwc-fish.org/index.php?option=com_content&view=article&id=75&Itemid=484

http://www.fao.org/fishery/rfb/fcwc/en

http://www.fao.org/fishery/rfb/fcwc/en and http://www.fcwc-fish.org/index.php?option=com content&view=article&id=74&Itemid=482

http://www.fao.org/fishery/rfb/fcwc/en

http://www.fcwc-fish.org/index.php?option=com_content&view=category&layout=blog&id=104&Itemid=483

http://www.fcwc-fish.org/index.php?option=com_content&view=article&id=74&Itemid=482

Institutional framework	The Conference of Ministers is the core body of the Committee. Each contracting party is represented at its meetings by the minister responsible for fisheries or his or her authorized representative. The Conference of Ministers is responsible for determining the course of cooperation between the member countries.
	Advisory Committee and Coordination (ACC) meet every year. Each contracting party has one member in the Advisory Coordinating Committee, who is the head of the department responsible for marine fisheries or his or her authorized representative. The tasks for the ACC are to supervise the activities of the Secretariat, provide technical and scientific advice to the Conference of Ministers, assist the coordinator and ensure implementation of the decisions of the Conference of Ministers. Recommendations of the ACC shall be adopted by consensus.
	The Secretariat is the executive body of the Committee, and the secretary general is the legal representative of the Committee. He or she directs the work of the Committee in accordance with the decisions of the Conference of Ministers and under the guidance of the ACC.
	When needed, working groups may be formed on specific topics or issues related to the Committee's objectives. The ACC is responsible for establishing such subcommittees or working groups. In 2009, the "FCWC ad hoc working group for improving information on status and trends of fisheries" was officially established. ³¹³
Decision-making	The Conference of Ministers endeavours to take decisions by consensus. ³¹⁴
Financial arrangements	
Expenditures	
Further information	http://www.fao.org/fishery/rfb/fcwc/en
	http://www.fcwc-fish.org/

International Commission for the Conservation of Atlantic Tunas (ICCAT)

Legal basis	Established by the International Convention for the Conservation of Atlantic Tunas, signed in Rio de Janeiro, Brazil, on 14 May 1966 and
	entered into force on 21 March 1969. The Convention was amended in 1984 and 1992. ³¹⁵
Policy instruments	Not applicable, because the focus is on research.
	Through the Convention, it is established that ICCAT is the only fisheries organization that can undertake the range of work required for the
	study and management of tunas and tuna-like fishes in the Atlantic. Such studies include research on biometry, ecology, and oceanography, with
	a principal focus on the effects of fishing on stock abundance. The Commission's work requires the collection and analysis of statistical
	information relative to current conditions and trends of the fishery resources in the Convention area.

http://www.fao.org/fishery/rfb/fcwc/enhttp://www.fao.org/fishery/rfb/fcwc/en

http://www.fao.org/fishery/rfb/iccat/en

Cooperation	ICCAT can grant the status of Co-operators following the procedures outlined in the 2003 Recommendation by ICCAT on Criteria for Attaining
agreements/MoUs	the Status of Cooperating Non-Contracting Party, Entity or Fishing Entity in ICCAT. Currently, this status has been attained by the following:
	Chinese Taipei, Curaçao, Colombia, Suriname and El Salvador. 316
Mandate/objective/scope	The conservation of tunas and tuna-like species in the Atlantic Ocean and adjacent seas. ³¹⁷
Geographic coverage	High seas and national waters.
	All waters of the Atlantic Ocean and adjacent seas. ³¹⁸
Species/stocks coverage	About 30 species of tuna and tuna-like species are of direct concern to the ICCAT. Atlantic bluefin (Thunnus thynnus thynnus), skipjack
	(Katsuwonus pelamis), yellowfin (Thunnus albacares), albacore (Thunnus alalunga) and bigeye tuna (Thunnus obesus); swordfish (Xiphias
	gladius); billfishes such as white marlin (Tetrapturus albidus), blue marlin (Makaira nigricans), sailfish (Istiophorus albicans) and spearfish
	(Tetrapturus pfluegeri); mackerels such as spotted Spanish mackerel (Scomberomorus maculatus) and king mackerel (Scomberomorus cavalla);
	and, small tunas like black skipjack (Euthynnus alletteratus), frigate tuna (Auxis thazard), and Atlantic bonito (Sarda sarda).
	The Commission also undertakes work in the compilation of data for other fish species that are caught during tuna fishing ("bycatch", principally
	sharks) in the Convention area, and which are not investigated by another international fishery organization. 319
Parties	The Commission may be joined by any government that is a member of the United Nations (UN), any specialized UN agency, or any
	intergovernmental economic integration organization constituted by States that have transferred to it competence over the matters governed by
	the ICCAT Convention. Instruments of ratification, approval, or adherence may be deposited with the Director-General of the Food and
	Agriculture Organization of the United Nations (FAO), and membership is effective on the date of such deposit. Currently, there are 48
	contracting parties:
	Albania, Algeria, Angola, Barbados, Belize, Brazil, Canada, Cape Verde, China, Sierra Leone, Côte d'Ivoire, Croatia, Egypt, Equatorial Guinea,
	European Union, France (Saint Pierre et Miquelon), Gabon, Ghana, Guatemala, Guinea, Honduras, Iceland, Japan, Libya, Morocco, Mauritania,
	Mexico, Namibia, Nicaragua, Nigeria, Norway, Panama, Philippines, Republic of Korea, Russian Federation, Saint Vincent/Grenadines, Sao
	Tome and Principe, Senegal, South Africa, Syrian Arab Republic, Trinidad and Tobago, Tunisia, Turkey, United Kingdom (Overseas
	Territories), United States of America, Uruguay, Vanuatu, Boliv Rep of Venezuela. 320
Secretariat	Located in Madrid, Spain. It facilitates the work carried out by the Commission. It compiles and prepares the databases, makes preparatory data
	analyses, executes meeting arrangements, prepares publications, etc. 321
Institutional framework	The Commission is the main decision-making body where each of the contracting parties is represented. The Commission holds annual meetings,
	alternating between regular meetings and special meetings every two years.

http://www.iccat.int/en/contracting.htm

http://www.fao.org/fishery/rfb/iccat/en

http://www.iccat.int/Documents/Commission/BasicTexts.pdf, Convention, Art. I.

³¹⁹ http://www.fao.org/fishery/rfb/iccat/en; http://www.iccat.int/en/introduction.htm http://www.iccat.int/en/contracting.htm; http://www.fao.org/fishery/rfb/iccat/en

³²⁰

http://www.fao.org/fishery/rfb/iccat/en

	Subsidiary Bodies:
	Panels
	 Tropical Tunas (yellowfin, skipjack and bigeye),
	 Northern Temperate Tunas (albacore and bluefin),
	 Southern Temperate Tunas (albacore and southern bluefin),
	o Other Species;
	 Standing Committee on Finance and Administration (STACFAD);
	Standing Committee on Research and Statistics (SCRS);
	 Permanent Working for the Improvement of ICCAT Statistics and Conservation Measures (PWG);
	Conservation and Management Measures Compliance Committee;
	• Special Working Groups. 322
Decision-making	Decisions of the Commission shall be taken by a majority of the members of the Commission, except as are provided for in Article VIII,
	paragraph 1(b) (i) of the Convention. 323
Financial arrangements	Funding of the budget is by annual financial contributions made by the members of the Commission.
	The Madrid Protocol, which is in force since March 2005 is used for the calculation of the subsequent budget contributions. This scheme divides
	the Contracting Parties into four groups (essentially based on classification of market economies and per capita GNP, and on tuna catch and
	canned production); with every Contracting Party in each group being assigned a portion of the Commission's total budget. The intent of this
	scheme is to reduce the financial burden on less developed countries. 324
Expenditures	The total Budget approved by the Commission for the year 2013 amounts to 3,025,600 Euros. 325
Further information	http://www.fao.org/fishery/rfb/iccat/en
	http://www.iccat.int/en/introduction.htm

International Council for the Exploration of the Sea (ICES)

Legal basis	The Council had been established in 1902 by exchange of letters between participating countries. In 1964, through an agreed Convention, ICES
	received a legal foundation and full international status. Established by the Convention for the International Council for the Exploration of the
	Sea, signed in Copenhagen, Denmark, 12 September 1964, the new Convention aimed to facilitate the implementation of its Programme. The
	Convention entered into force on 22 July 1968. ³²⁶

 $[\]frac{http://www.iccat.int/en/organization.htm}{http://www.fao.org/fishery/rfb/iccat/en} \\ \frac{http://www.iccat.int/Documents/Commission/BasicTexts.pdf}{http://www.iccat.int/Documents/Commission/BasicTexts.pdf}, Rules of Procedure, Rule 9(2), p. 14.$

³²⁴

³²⁵

http://www.iccat.int/en/finances.htm
http://www.iccat.int/en/finances.htm
http://www.fao.org/fishery/rfb/ices/en and http://www.iccs.dk/explore-us/who-we-are/Pages/council.aspx

Policy instruments	ICES Strategic Plan ³²⁷
Cooperation	ICES cooperate with other scientific organizations on topics of mutual interest. The cooperation takes the form of Joint Working Groups, co-
agreements/MoUs	sponsored theme sessions at annual science meetings and co-sponsored science symposia.
	A Strategic Planning Framework was specifically established for the cooperation with the North Pacific Marine Science Organization (PICES),
	the sister organization in the North Pacific.
	Science cooperation agreements are also in place with more than 20 with global and regional organizations including: IOC, FAO, CBD, AMAP and IASC. 328
Mandate/objective/scope	To coordinate and promote marine research on oceanography, the marine environment, the marine ecosystem, and on living marine resources in the North Atlantic. ICES is a scientific and research organization for the provision of information and advice to member countries and international bodies. 329
Geographic coverage	High seas and national waters.
	For fisheries advisory: North East Atlantic
G . / / 1	For scientific advice: Atlantic Ocean and its adjacent seas and primarily the North Atlantic. 330
Species/stocks coverage	All species in the area of competences. 331
Parties	Belgium, Canada, Denmark, Estonia, Finland, France, Germany, Iceland, Ireland, Latvia, Lithuania, the Netherlands, Norway, Poland, Portugal, Russian Federation, Spain, Sweden, United Kingdom, and the United States of America. 332
Secretariat	Based in Copenhagen, Denmark. ³³³
Institutional framework	The Council is the decision and policy-making body. It is composed of two delegates appointed by each of the 20 member countries. The Council
	is chaired by the President, elected from among the Delegates for a term of three years.
	The bureau is ICES Executive Committee. It is composed of the President, the First Vice-President and 5 Vice-Presidents. The Bureau members
	are elected from the delegates for a three years term.
	The Finance Committee is composed of five Delegates. It examines (a) the audited Accounts of the Council for the preceding financial year; (b) the preliminary Accounts for the current financial year; (c) a Budget for the ensuing financial year and a Forecast Budget for the next following

http://www.ices.dk/explore-us/who-we-are/Documents/ICES Strategic Plan 2008.pdf

http://www.ices.dk/explore-us/how-we-work/Pages/Scientific-cooperation.aspx

³²⁹ http://www.fao.org/fishery/rfb/ices/en

http://www.fao.org/fishery/rfb/ices/en

³³¹

http://www.fao.org/fishery/rfb/ices/en http://www.ices.dk/explore-us/who-we-are/Pages/Member-Countries.aspx 332

http://www.fao.org/fishery/rfb/ices/en

	year.
	The Science Committee (SCICOM) oversees all aspects of ICES scientific work. The ICES Council has delegated its science authority to the Science Committee (SCICOM). This Committee establishes the mechanisms necessary to deliver the Science Plan.
	ICES Advisory Services provides advice to clients on marine ecosystem issues. The advisory Committee (ACOM) is the sole competent body for ICES for scientific advice in support of the management of coastal and ocean resources and ecosystems. The Committee works on the basis of scientific analysis prepared in the ICES expert groups and the advisory process includes peer review of the
	analysis before it can be used as basis for the advice. The advice is finalized by the Advisory Committee. The Advisory Committee has one member from each member country under the direction of an independent chair appointed by the Council.
	Expert groups are the foundation of ICES scientific programme. They are composed of national experts from the 20 member countries. ICES Working/Study Groups cover all aspects of the marine ecosystem from oceanography to seabirds and marine mammals. ICES have more than 100 Expert/Study Groups that cover most aspects of the marine ecosystem. ³³⁴
Decision-making	Except as otherwise provided in the Convention, when a vote is taken in plenary sessions of the Council or in meetings of its Committees, a simple majority of the votes cast for or against shall be decisive. ³³⁵ Consult the website for the advisory process ³³⁶ and the type of resolutions. ³³⁷
Financial arrangements	
Expenditures	
Further information	http://www.fao.org/fishery/rfb/ices/en http://www.ices.dk/Pages/default.aspx

Northwest Atlantic Fisheries Organization (NAFO)

Legal basis	Established by the Convention on Future Multilateral Cooperation in the Northwest Atlantic Fisheries, concluded at Ottawa, Canada, on 24
	October 1978 and entered into force on 1 January 1979. On 28 September 2007, after a two-year process, the NAFO adopted the Amendment to
	the Convention on Future Multilateral Cooperation in the Northwest Atlantic Fisheries. This constitutes the first formal step towards a reformed

http://www.fao.org/fishery/rfb/ices/en and http://www.ices.dk/explore-us/how-we-work/Pages/default.aspx

Rules of Procedures, Rule 5 i), available at http://www.ices.dk/explore-us/who-we-are/Documents/ICES Rules of Procedure.pdf

http://www.ices.dk/community/advisory-process/Pages/default.aspx

http://www.ices.dk/explore-us/how-we-work/Pages/resolutions.aspx

	Convention for the NAFO. The adopted text has now to be ratified by at least three-fourths of the NAFO contracting parties to become legally
	binding. The ratification is still in progress. ³³⁸ In September 2012 five Contracting Parties have ratified the amended Convention through their
	own governments. These are: Norway, Canada, the European Union, Cuba and the Russian Federation. 339
Dalian in struments	
Policy instruments	No policy instruments, except for the Roadmap for developing an Ecosystem Approach to Fisheries (EAF) for NAFO.
	Based on scientific advice from the Scientific Council, the NAFO adopts a comprehensive range of management and conservation measures. In
	addition, it also has in place a strong scheme to monitor survey and control the international fisheries, which is administered by the Standing
	Committee on International Control (STACTIC).
	The NAFO's conservation and enforcement measures are updated annually by the Fisheries Commission.
	Since 2004 the NAFO has published a compliance report. Enforcement of the NAFO Fishery Regulations lies under national responsibility. 341
Cooperation	The NAFO has a MoU with the International Council for the Exploration of the Seas (ICES). The cooperation with ICES is reflected in a joint
agreements/MoUs	shrimp stock assessment (NIPAG) and the shared working groups on "Harp and Hooded Seals", and on "Reproductive Potential". NAFO also
	works with NEAFC to manage the transboundary pelagic redfish stock in Subarea 2 and Div. 1F + 3K.
	The NAFO also co-sponsors joint scientific symposia, most recently with the ICES for Marine Mammals and ICES and PICES for Reproductive
	and Recruitment Processes.
	The NAFO is an active member of Coordinating Working Party of Fisheries Statistics (CWP), Fishery Resources Monitoring System
	(FIRMS/FIGIS), ASFA (Aquatic Sciences and Fisheries Abstracts), International Fisheries Commissions Pension Society (IFCPS), North
	Atlantic Fishery Management Organizations (NARFMO) and Regional Secretariats Network.
	Representatives from the NAFO are nominated at the Annual Meeting to attend meetings of other RFMOs. At times, special invitations are
	extended to the NAFO to partake in special UN and UN-related events. 342
Mandate/objective/scope	To contribute through consultation and cooperation to the optimum utilization, rational management and conservation of the fishery resources of
.	the Convention Area.
	In the amended Convention adopted in 2007, still to be ratified, the objective had been revised as follows: " ensure the long term conservation
	and sustainable use of the fishery resources in the Convention Area and, in so doing, to safeguard the marine ecosystems in which these resources
	are found". 343

http://www.fao.org/fishery/rfb/nafo/en

http://www.nafo.int/

Report of the NAFO Performance Review Panel 2011, p. 78, available at http://www.nafo.int/about/frames/about.html; Report of the NAFO Scientific Council WGEAFM, February 2010, NAFO SCS Doc. 10/19, p. 75-81, available at http://archive.nafo.int/open/sc/2010/scs10-19.pdf

http://www.fao.org/fishery/rfb/nafo/enhttp://www.fao.org/fishery/rfb/nafo/en

http://www.fao.org/fishery/rfb/nafo/en

Geographic coverage	The international fisheries managed by the NAFO take place outside the 200-mile exclusive economic zone. This is called the NAFO Regulatory
	Area (NRA) and is 2,707,895 km ² .
	The NAFO Convention Area, however, is not restricted to international waters; it also covers the 200-mile zones under national jurisdiction. The
	total area under NAFO's Convention is 6,551,289 km ² . ³⁴⁴
Species/stocks coverage	The NAFO Convention on Future Multilateral Cooperation in the Northwest Atlantic Fisheries applies to most fishery resources of the Northwest
	Atlantic except salmon, tunas/marlins, mammals as these are already under the responsibility of other intergovernmental regional fisheries
	management bodies. It also does not apply to sedentary species such as many shellfish over which coastal States exercise sovereign rights.
	The NAFO sets quotas and TACs for 19 stocks comprising 11 different species. The NAFO manages the pelagic redfish stock in Subarea 2 and
	Div. 1F +3K in conjunction with NEAFC. ³⁴⁵
Parties	Canada, Cuba, Denmark (Faroe Islands and Greenland), European Union, France (Saint Pierre et Miquelon), Iceland, Japan, Norway, Republic of
	Korea, Russian Federation, Ukraine, United States of America. 346
Secretariat	The Secretariat, consisting of about 10 persons, provides administrative services to the Organization and is located in Dartmouth, Nova Scotia,
	Canada. Its chief administrative officer is the executive secretary who is appointed by the General Council. ³⁴⁷
Institutional framework	The General Council supervises and coordinates the organizational, administrative, financial and other internal affairs of the Organization,
	including the relations among its constituent bodies and external relations of the Organization. Each contracting party is a member and appoints
	to the Council up to three representatives. The chairperson of the General Council also serves as president for the NAFO. The General Council
	has set up the Standing Committee, STACFAD (Finance and Administration). The amended Convention adopted in 2007, still to be ratified,
	merges the General Council and Fisheries Commission into the Commission.
	Fisheries Commission is responsible for the management and conservation of the fishery resources of the regulatory area (waters outside the
	EEZs). It annually decides on the NAFO fishery regulations, TACs and quotas (NAFO conservation and enforcement measures). Fisheries
	Commission has set up the Standing Committee STACTIC (International Control) which reviews and evaluates the effectiveness of and
	compliance with the conservation and enforcement measures.
	The Scientific Council and the science component of the NAFO are integral parts of the Organization. Scientists from NAFO member States
	contribute to the assessment of fish and ecosystems in the NAFO Convention Atrea by conducting scientific surveys and evaluating other
	relevant information. The Scientific Council meets several times each year to discuss its findings, coordinate its research activities and prepare
	the scientific advice for the Fisheries Commission and coastal States.
	The information used by the NAFO scientists includes but is not limited to catch statistics from NAFO contracting parties as well as data
	gathered on commercial and research vessels and landing ports. Standing committees of the Scientific Council are STACFIS (fisheries science),

345

http://www.fao.org/fishery/rfb/nafo/en and http://www.nafo.int/http://www.fao.org/fishery/rfb/nafo/enhttp://

	STACPUB (publications), STACFEN (fisheries environment), and STACREC (research coordination).
	The Scientific Council also organizes workshops and symposia that are open to the scientific public worldwide. The most prominent scientific
	publication of the NAFO is the Journal of Northwest Atlantic Fishery Science. 348
Decision-making	At meetings of the subsidiary bodies, decisions shall be taken by a majority of votes of all members of the relevant subsidiary body, present and casting
	affirmative or negative votes, provided that no vote shall be taken unless there is a quorum of at least two-thirds of all members of the relevant subsidiary
	body. ³⁴⁹
Financial arrangements	The Standing Committee on Finance and Administration (STACFAD) put forward a budget proposal for the 2013 fiscal year of \$1.89 million.
	This represented an increase of only 0.8% over the 2012 approved budget.
	The NAFO Convention (Article XVI.3) establishes a three part cost sharing formula, including a proportion based on the nominal catches in the
	Convention Area. ³⁵⁰
Expenditures	In 2012 the operating budget was set at \$1.875 million of which \$1.64 million was financed through contributions received from its Contracting
_	Parties. ³⁵¹
Further information	http://www.fao.org/fishery/rfb/nafo/en
	http://www.nafo.int/

North Atlantic Marine Mammal Commission (NAMMCO)

Legal basis	Established by the Agreement on Cooperation in Research, Conservation and Management of Marine Mammals in the North Atlantic signed in Nuuk, Greenland, on 9 April 1992 by the current members of the Commission. It entered into force on 7 July 1992. The establishment of the NAMMCO built upon a memorandum of understanding between the four member countries to establish an informal North Atlantic Committee for Cooperation on Research on Marine Mammals (NAC). 352
Policy instruments	
Cooperation agreements/MoUs	
Mandate/objective/scope	To contribute through regional consultation and cooperation to the conservation, rational management and study of marine mammals in the North Atlantic. 353
Geographic coverage	High seas and national waters ³⁵⁴

http://www.fao.org/fishery/rfb/nafo/en and http://www.nafo.int/

Rules of Procedures for the General Council, Rule 2.3, available at http://www.nafo.int/about/frames/about.html

NAFO Annual Report 2012, p. 4, available at http://www.nafo.int/

NAFO Annual Report 2012, p. 4, available at http://www.nafo.int/ http://www.nammco.no/webcronize/images/Nammco/659.pdf

Agreement, Art. 2, available at http://www.nammco.no/webcronize/images/Nammco/659.pdf; http://www.fao.org/fishery/rfb/nafo/en

Species/stocks coverage	All species of cetaceans (whales and dolphins) and pinnipeds (seals and walruses) in the region, many of which have not before been covered by
Species/stocks coverage	such an international agreement. 355
Parties	Faroe Islands, Greenland, Iceland, Norway. 356
Secretariat	The Secretariat has three full-time staff members and is located at the Science Park in Tromsø, Norway. There have been recent changes in staffing of the Scientific Secretary position. The new appointee started in April 2013. It coordinates and facilitates the work of the Commission and subsidiary bodies. ³⁵⁷
Institutional framework	The Council, the decision-making body of the Commission, meets on an annual basis to review advice requested from the Scientific Committee. It coordinates recommendations for further scientific research, reviews hunting methods for marine mammals in member countries and operates a joint control scheme for observation of whaling and sealing activities in member countries.
	Management committees make proposals for conservation and management and recommendations for scientific research with respect to stocks of marine mammals within their mandate. Currently, there are two management committees, one for cetaceans, and a second for seals and walruses.
	The Scientific Committee provides scientific advice in response to requests from the Council, utilizing to the extent possible existing scientific information. The Scientific Committee has had a number of working groups over the years that address specific issues as needed.
	The Hunting Methods Committee provides advice on hunting methods for the marine mammals relevant to NAMMCO member countries.
	The Committee on Inspection and Observation monitors the implementation of the Joint NAMMCO Control Scheme for the hunting of marine mammals. The Committee also provides advice on the implementation of the scheme upon request from the Secretariat.
	The Finance and Administration Committee has representatives from all member governments, and is responsible for making recommendations on budget to Council, and approving annual audited budgets for years-ended, and providing budgets for the current and future fiscal years for Council's approval. ³⁵⁸
Decision-making	The Chairman may decide that unanimity is reached if he deems so. If no objection is made, the decision is thereby taken. A Contracting Party may call for a vote. Votes shall then be taken by show of hands or by roll call in the English alphabetical order. When a Contracting Party so requests the vote shall be conducted by secret ballot. Decisions of the Council shall be taken by the unanimous vote of those Contracting Parties present. 359

 $^{^{354} \}quad http://www.fao.org/fishery/rfb/nammco/en$

http://www.fao.org/fishery/rfb/nammco/en

http://www.fao.org/fishery/rfb/nammco/en

³⁵⁷

http://www.nammco.no/Nammco/Mainpage/Secretariat/
http://www.fao.org/fishery/rfb/nammco/en; http://www.nammco.no/ and http://www.nammco.no/Nammco/Mainpage/AboutNammco/
Rules of Procedures for the NAMMCO Council, Rule II(2) and II(4), p. 1, available at http://www.nammco.no/webcronize/images/Nammco/867.pdf

Financial arrangements	
Expenditures	Audited account for 2010:
_	total income: 4 540 313
	total operating expenses: 4 235 748 ³⁶⁰
Further information	http://www.fao.org/fishery/rfb/nammco/en
	http://www.nammco.no/

North Atlantic Salmon Conservation Organization (NASCO)

Legal basis	Established by the Convention for the Conservation of Salmon in the North Atlantic Ocean, which was opened for signature in Reykjavik,
	Iceland, on 2 March 1982 and entered into force on 10 October 1983. ³⁶¹
Policy instruments	
Cooperation agreements/MoUs	
Mandate/objective/scope	To contribute, through consultation and cooperation, to the conservation, restoration, enhancement and rational management of salmon stocks subject to the Convention taking into account the best scientific evidence available to it. 362
Geographic coverage	High seas and national waters. Atlantic Ocean north of 36°N throughout the species' migratory range. 363
Species/stocks coverage	Salmon stocks that migrate beyond areas of fisheries jurisdiction of coastal States of the Atlantic Ocean north of 36°N throughout their migratory range. 364
Parties	Canada, Denmark (in respect of the Faroe Islands and Greenland), European Union, Iceland, Norway, Russian Federation, United States of America. NASCO has 35 accredited NGOs that have observer status. 365
Secretariat	The secretary, appointed by the Council, is the chief administrative officer of the Organization. 366
Institutional framework	The Council provides a forum for the study, analysis and exchange of information among the parties and for consultation and cooperation on matters concerning salmon stocks. It facilitates the coordination of the activities of the commissions, makes recommendations concerning the

NAMMCO Annual Report 2011, Annex 4, p. 34, available at http://www.nammco.no/webcronize/images/Nammco/976.pdf http://www.nasco.int/convention.html

http://www.fao.org/fishery/rfb/nasco/en

http://www.fao.org/fishery/rfb/nasco/en

³⁶⁴ http://www.fao.org/fishery/rfb/nasco/en

http://www.fao.org/fishery/rfb/nasco/en

http://www.fao.org/fishery/rfb/nasco/en

	undertaking of scientific research and supervises the administrative, financial and other internal affairs of the Organization.
	The NASCO has three regional commissions, the functions of which include making recommendations to the Council on the undertaking of scientific research, providing a forum for consultation and cooperation, and proposing regulatory measures for fishing in the area of fisheries jurisdiction of a member of salmon originating in the rivers of other parties.
	North American Commission: °Canada °United States of America In addition, the European Union has the right to submit and vote on proposals for regulatory measures concerning salmon stocks originating in its territory.
	North-East Atlantic Commission: °Denmark (in respect of the Faroe Islands and Greenland): °European Union °Iceland (to 31 December 2009) °Norway °Russian Federation In addition, Canada and the United States of America have the right to submit and vote on proposals for regulatory measures concerning salmon stocks originating in their rivers and occurring off East Greenland.
	West Greenland Commission: °Canada Denmark (in respect of the Faroe Islands and Greenland) °European Union °United States of America
	In 2001, the NASCO established an International Atlantic Salmon Research Board (IASRB) to promote collaboration and cooperation on research into the causes of marine mortality of Atlantic salmon and the opportunities to counteract this mortality. ³⁶⁷
Decision-making	
Financial arrangements	
Expenditures	
Further information	http://www.fao.org/fishery/rfb/nasco/en
	http://www.nasco.int/index.html

North East Atlantic Fisheries Commission (NEAFC)

Legal basis	Established by the Convention on Future Multilateral Cooperation in Northeast Atlantic Fisheries, open for signature in London on 18 November
	1980 and entered into force on 17 March 1982. Amendments to the 1982 Convention have been adopted in 2004 and 2006 by NEAFC
	Commission. Contracting parties have agreed to use the "new" Convention on a provisional basis pending ratification. See: the Declaration
	on the Interpretation and Implementation of the Convention on the Future Multilateral Cooperation in North-East Atlantic Fisheries. 370

http://www.fao.org/fishery/rfb/nasco/en http://www.neafc.org/system/files/london-declarlation and new convention.pdf

Policy instruments	
Cooperation	MoUs with ICES, OSPAR Commission, etc.
agreements/MoUs	
Mandate/objective/scope	To ensure the long-term conservation and optima utilization of the fishery resources in the Convention Area, providing sustainable economic, environmental and social benefits. ³⁷¹
Geographic coverage	High seas and national waters. Northeast Atlantic. ³⁷² The NEAFC Convention Area covers the Atlantic and Arctic Oceans east of a line south of Cape Farewell - the southern tip of Greenland (42°
	W), north of a line to the west of Cape Hatteras - the southern tip of Spain (36° N) and west of a line touching the western tip of Novya Semlya (51°E). ³⁷³
Species/stocks coverage	All fish, molluscs, crustaceans and including sedentary species, excluding, in so far as they are dealt with by other international agreements, highly migratory species listed in Annex I of the UNCLOS, and anadromous stocks. ³⁷⁴
Parties	Contracting parties : Denmark (in respect of the Faroe Islands and Greenland), European Union, Iceland, Norway, and Russian Federation. Cooperative non-contracting parties : Canada, New Zealand, St Kitts and Nevis. 375
Secretariat	The management of the Commission is undertaken by an independent Secretariat based in London. The Secretariat was established in 1999 following changes in relevant international law. The current Secretariat is made up of three full-time and one part-time member of staff. The position of Secretary is a fixed-term appointment for three years, which can be extended. ³⁷⁶
Institutional framework	The Commission has legal personality and enjoys in its relations with other international organizations and in the territories of the contracting parties such legal capacity as may be necessary to perform its functions and achieve its ends. Each contracting party appoints to the Commission not more than two representatives, who may be accompanied at any of its meetings by experts and advisers. The Commission holds annual sessions.
	The head of the Commission is the President, who is responsible for convening, presiding, opening and closing and running regular meetings of the contracting parties and ensuring that the business of the Commission is carried out effectively and in accordance with its decisions. Presidents are elected from among the contracting parties for three years. A President may serve more than once, but not for two consecutive terms.

http://www.fao.org/fishery/rfb/neafc/en#Org-LegalFoundation http://www.neafc.org/system/files/london-declarlation and new convention.pdf

http://www.fao.org/fishery/rfb/neafc/en

http://www.fao.org/fishery/rfb/neafc/en 372

http://www.neafc.org/neafcguide

³⁷⁴ http://www.fao.org/fishery/rfb/neafc/en http://www.neafc.org/neafcguide

³⁷⁵

http://www.fao.org/fishery/rfb/neafc/en and http://www.neafc.org/page/29

Decision-making	 Working Group on Fisheries Statistics.³⁷⁷ Decisions of the Commission shall be taken by a simple majority or, if this Convention specifically requires a qualified majority, by a two-thirds majority of the votes of all Contracting Parties present and casting affirmative or negative votes, provided that no vote shall be taken unless there is a quorum of at least two thirds of the Contracting Parties.³⁷⁸
	 Advisory Group for Data Communications (AGDC); Working Group on the Future of NEAFC (WGFN); Working Group on Blue Whiting; Working Group on the Appraisal of Regulatory Measures for Deep-Sea Fisheries;
	Working groups are formed at the request of the Commission and continue to work in that area for as long as the Commission feels it is useful.
	The Permanent Committee on Management and Science (PECMAS) takes care of the contacts with the International Council for the Exploration of the Sea which provides science-based advice to the NEAFC. It advises the Commission on measures related to area management (areas closed to fisheries).
	The Permanent Committee on Control and Enforcement (PECCOE) is comprised of representatives of the contracting parties, with all contracting parties represented. The PECCOE is responsible for advising the Commission on issues relating to fishing controls and the enforcement of the Scheme.
	The Finance and Administration Committee (FAC) is comprised of representatives drawn from different contracting parties, with all contracting parties represented. It is responsible for advising the Commission on all aspects of the Commission's annual budget. The FAC also advises the Commission on staffing and administrative matters.

Southeast Atlantic Fisheries Organization (SEAFO)

http://www.fao.org/fishery/rfb/neafc/en and http://www.neafc.org/page/28
Rules of Procedure, Rule 23, available at http://www.neafc.org/system/files/rulesofprocedure 28052009.pdf

Legal basis	The Convention on the Conservation and management of Fishery Resources in the South East Atlantic Ocean was signed on 20 April 2001 and
	entered into force on 13 April 2003.
	Certain provisions of the Convention require contracting parties to ensure compatibility and consistency with international conservation and management measures adopted for the highly migratory fish stocks and straddling fish stocks. ³⁷⁹
Policy instruments	Information not available.
Cooperation agreements/MoUs	Information not available.
Mandate/objective/scope	To ensure the long-term conservation and sustainable use of the fishery resources in the Convention Area through the effective implementation of this Convention. 380
Geographic coverage	High seas. ³⁸¹
Species/stocks coverage	Economic important SEAFO fish species in the Convention Area include sedentary / discrete and straddling species such as alfonsino, orange
	roughy, oreo dories, armourhead, sharks, deepwater hake and red crab. The inclusion of discrete high seas stocks takes the SEAFO Convention beyond the scope of the UNFSA. 382
Parties	Angola, European Unión, Namibia, Norway. ³⁸³
Secretariat	The Executive Secretary and the Secretariat perform the functions delegated to them by the Commission. Based in Swakopmund, Walvis Bay, Namibia. ³⁸⁴
Institutional framework	The Commission is the main authority of the Organisation. Each Contracting Party appoints on representative to the Commission who may be accompanied by alternate representatives and advisers.
	The Scientific Committee provides the Commission with scientific advice and recommendations for the formulation of conservation and a management measure for fishery resources covered by this Convention, and encourages and promotes cooperation in scientific research in order to improve knowledge of the living marine resources of the Convention Area. 385
Decision-making	Decisions of the Commission on matters of substance shall be taken by consensus. The question of whether a matter is one of substance shall be treated as a matter of substance. 386
Financial arrangements	

http://www.fao.org/fishery/rfb/seafo/en http://www.fao.org/fishery/rfb/seafo/en

http://www.fao.org/fishery/rfb/seafo/en

http://www.seafo.org/

http://www.fao.org/fishery/rfb/seafo/en

³⁸⁴ http://www.fao.org/fishery/rfb/seafo/en http://www.fao.org/fishery/rfb/seafo/en

Rules of Procedures, Part II, available at http://www.seafo.org/AURulesProcredures.html

Expenditures	
Further information	http://www.fao.org/fishery/rfb/seafo/en
	http://www.seafo.org/

Sub regional Fisheries Commission (SRFC)

Legal basis	The Convention establishing the SRFC was signed by Cape Verde, Gambia, Guinea-Bissau, Mauritania, and Senegal in Dakar, Senegal, on 29 March 1985. Guinea became a member of the Commission in 1987 and Sierra Leone in 2004. ³⁸⁷
Policy instruments	Information not available.
Cooperation agreements/MoUs	Information not available.
Mandate/objective/scope	To harmonize the long-term policies of member States in the preservation, conservation and exploitation of the fisheries resources for the benefit of the respective populations; and to strengthen cooperation among member States. ³⁸⁸
Geographic coverage	National waters. Eastern Central Atlantic ocean off the coast of SRFC member countries. ³⁸⁹
Species/stocks coverage	Marine fisheries resources.
Parties	Cape Verde, Gambia, Guinea, Guinea-Bissau, Mauritania, Senegal, Sierra Leone. ³⁹⁰
Secretariat	The Permanent Secretariat is an executive body, in charge of the implementation of the decisions taken by the Conference of Ministers. Based in Dakar, Senegal. ³⁹¹
Institutional framework	The Conference of Ministers of Member States is the decision-making structure of the SRFC. It is composed of the fisheries ministers of the member States. The Conference of Ministers holds ordinary sessions every two years and special sessions when needed. The Coordinating Committee is composed of directors of fisheries or any other official designated by the member States. Mandate is to set out recommendations at the Conference of Ministers on questions to be examined and to guide the work of the Permanent Secretariat in the organization of meetings and the implementation of the decisions of the Conference of Ministers.
	Ad hoc working groups could be established when needed. ³⁹²

http://www.fao.org/fishery/rfb/srfc/en

http://www.fao.org/fishery/rfb/srfc/en

http://www.fao.org/fishery/rfb/srfc/en
http://www.fao.org/fishery/rfb/srfc/en and http://www.itlos.org/fileadmin/itlos/documents/cases/case_no.21/Technical_Note_eng.pdf , p. 3

http://www.fao.org/fishery/rfb/srfc/en

Decision-making	
Financial arrangements	
Expenditures	
Further information	http://www.fao.org/fishery/rfb/srfc/en

Western Central Atlantic Fishery Commission (WECAFC)

Legal basis	The WECAFC was established in 1973 by Resolution 4/61 of the FAO Council under Article VI (1) of the FAO Constitution. Its statutes were amended by the FAO Council at its Seventy-fourth Session in December 1978 and by the Hundred and Thirty-first Session of the FAO Council in November 2006. ³⁹³ See: Resolution 1/131 <i>Revised Statutes of the Western Central Atlantic Fishery Commission (WECAFC)</i> . ³⁹⁴
	Resolution of the members of the Western Central Atlantic Fishery Commission on strengthening the implementation of international fisheries instruments. ³⁹⁵
Policy instruments	Information not available.
Cooperation	Information not available.
agreements/MoUs	
Mandate/objective/scope	to promote the effective conservation, management and development of the living marine resources of the area of competence of the Commission, in accordance with the FAO Code of Conduct for Responsible Fisheries, and address common problems of fisheries management and development faced by members of the Commission. ³⁹⁶
Geographic coverage	High seas and national waters. ³⁹⁷
Species/stocks coverage	All living marine resources, without prejudice to the management responsibilities and authority of other competent fisheries and other living marine resources management organizations or arrangements in the area. 398
Parties	Membership is open to coastal States whose territories are situated wholly or partly within the area of the Commission or States whose vessels engage in fishing in the area of competence of the Commission that notify in writing to the Director-General of the Organization of their desire to be considered as members of the Commission.

http://www.fao.org/fishery/rfb/srfc/en http://www.fao.org/fishery/rfb/wecafc/en

ftp://ftp.fao.org/FI/DOCUMENT/wecafc/statutes.pdf

ftp://ftp.fao.org/FI/DOCUMENT/wecafc/resolution.pdf

http://www.fao.org/fishery/rfb/wecafc/enhttp:/

³⁹⁷

http://www.fao.org/fishery/rfb/wecafc/en

Secretariat	Current membership: Antigua and Barbuda, Bahamas, Barbados, Belize, Brazil, Colombia, Cuba, Dominica, Dominican Republic, European Union, France, Grenada, Guatemala, Guinea, Guyana, Haiti, Honduras, Jamaica, Japan, Mexico, Netherlands, Nicaragua, Panama, Republic of Korea, Saint Kitts and Nevis, Saint Lucia, Saint Vincent/Grenadines, Spain, Suriname, Trinidad and Tobago, United Kingdom, United States of America, Boliv Rep of Venezuela. ³⁹⁹ The Secretariat is provided by FAO. It is based in the Sub regional Office for the Caribbean (SLC) at Barbados. ⁴⁰⁰
Institutional framework	The main governing body is the Commission. It is composed of all members. Meetings of the Commission are normally held every two years. The Scientific Advisory Group (SAG) is constituted of five scientists with suitable scientific qualifications and experience in fisheries who serve in their personal capacity. The SAG provides scientific advice to the Commission and its ad hoc working groups assesses and reports to the Commission on the status of stocks in the area covered by the Commission and accesses the situation, trends and prospects of fisheries in the region. The SAG meets every two years in the year when the Commission meets. Fishery management advice and recommendations, based on the best available scientific information, are provided to member countries for their implementation by dedicated Working Groups, established by the Commission. The Working Groups that were established or confirmed by the 14th session of the Commission in 2012 are the following: 1. OSPESCA/WECAFC/CRFM/CFMC Working Group on Spiny Lobster 2. WECAFC/OSPESCA/CRFM/CFMC Working Group on Recreational Fisheries 3. CFMC/OSPESCA/WECAFC/CRFM Queen Conch Working Group 4. IFREMER/WECAFC Working Group on Development of Sustainable Moored Fish Aggregating Device (FAD) Fishing in the Lesser Antilles 5. CRFM/WECAFC Flying fish in the Eastern Caribbean Working Group 6. WECAFC Working Group on the management of deep-sea fisheries 7. CFMC/WECAFC Spawning Aggregations Working Group.
Decision-making	The Commission reviewed the draft revised Rules of Procedure proposed in Appendix 3 of Document WECAFC/XIV/2012/8. The proposed revisions aimed to revitalize the Commission through improved procedures and decision making and achieve clearer and more effective administration. Mindful that the required 2/3 of WECAFC members for amending the existing Rules of Procedure were not present at the

http://www.fao.org/fishery/rfb/wecafc/en http://www.fao.org/fishery/rfb/wecafc/en http://www.fao.org/fishery/rfb/wecafc/en

	Session, the Commission agreed in principle to the draft Rules of Procedure, but expressed concerns about the wording of some rules and recommended that they be considered for adoption at a meeting where the required number of members is present. ⁴⁰²
Financial arrangements	
Expenditures	
Further information	http://www.fao.org/fishery/rfb/wecafc/en

II.2 Indian Ocean

Bay of Bengal Programme Inter-Governmental Organization (BOBP-IGO)

Legal basis	The establishment of the BOBP-IGO was conceived during the early stages of the Third Phase of the BOBP (1994-2000) and finally endorsed through a resolution at the 24th Meeting of the Advisory Committee of the erstwhile BOBP, held at Phuket, Thailand, in October 1999 (Phuket
	Resolution). The BOBP-IGO Agreement was formally signed by the Governments of Bangladesh, India and Sri Lanka at Chennai, India, on 26 April 2003 and by the Government of Maldives at Chennai on 21 May 2003.
Policy instruments	Information not available.
Cooperation	Information not available.
agreements/MoUs	
Mandate/objective/scope	Mandate/Objective: to enhance cooperation among member countries, other countries and organizations in the region and provide technical and management advisory services for sustainable coastal fisheries development and management in the Bay of Bengal region. 404 Mission: To promote, facilitate and secure the long-term development and utilisation of coastal fisheries resources of the Bay of Bengal based on responsible fishing practices and environmentally sound management programs. Goal: To connect member countries to knowledge, experience and resources to help their fisher folk build a better life. Core objectives: -increase awareness and knowledge of the needs, benefits and practices of coastal fisheries management; -enhance skills through training and education; -transfer appropriate technologies and techniques for development of small-scale fisheries; -establish a regional information networking; and -promote women's participation in coastal fisheries development at all levels. 405

http://www.un.org/depts/los/general assembly/contributions fisheries/2012/English Report WECAFC 14.pdf

http://www.fao.org/fishery/rfb/bobp_igo/en Agreement, Art. 3. http://www.bobpigo.org/aboutbobp.htm

Geographic coverage	Bay of Bengal region (high seas and national waters). 406
Species/stocks coverage	Fishery resources of the coastal zone of the Bay of Bengal area. 407
Parties	Bangladesh, India, Maldives, Sri Lanka. 408
	Discussions are continuing with other countries on the rim of the Bay of Bengal (Myanmar, Thailand, and Indonesia) for their participation. 409
Secretariat	Located in Chennai, Tamil Nadu, India.
	The Secretariat is headed by the director, appointed by the Governing Council. Staff members and consultants can be appointed by the director,
	but is at present limited to a Publication Officer. 410
Institutional framework	The BOBP-IGO is a three-layered organization headed by the Governing Council drawn from the constituent ministry/department of fisheries of
	the member/countries. The Governing Council meets annually.
	The Governing Council appointed the Technical Advisory Committee (TAC) of the BOBP-IGO comprising leading marine/coastal fisheries
	research institutes/organizations of the respective member countries. The TAC meets once a year to draw up and evaluate the work plan and
	submits its recommendations to the Governing Council for review. 411
Decision-making	Unless otherwise provided in the Agreement, decisions of the Governing Council shall be taken by a majority of the votes cast. 412
Financial arrangements	Information not available.
Expenditures	Information not available.
Further information	http://www.bobpigo.org/
	http://www.fao.org/fishery/rfb/bobp_igo/en

South Indian Ocean Fisheries Agreement (SIOFA)

Legal basis	The Southern Indian Ocean Fisheries Agreement (SIOFA) was adopted at the Conference of Plenipotentiaries for the Adoption of the Southern Indian Ocean Fisheries Agreement, held on 7 July 2006 at the Headquarters of the FAO in Rome, Italy. The Agreement was open for signature as from 7 July 2006 and entered into force on 21 June 2012. 413
Policy instruments	Information not available.
Cooperation	Information not available.

http://www.fao.org/fishery/rfb/bobp_igo/en

http://www.bobpigo.org/faq.htm

Agreement, Art. 8(6).

Agreement, Preamble, Art. 1, Art. 3; http://www.fao.org/fishery/rfb/bobp igo/en

http://www.bobpigo.org/aboutbobp.htm

http://www.bobpigo.org/faq.htm; http://www.fao.org/fishery/rfb/bobp_igo/en; Agreement, Art. 12(1).

http://www.fao.org/fishery/rfb/bobp_igo/en; Agreement, Art. 8, Art. 11, available at http://www.bobpigo.org/dnload/agreement.pdf

http://www.fao.org/fishery/rfb/siofa/en; http://www.fao.org/fileadmin/user_upload/legal/docs/1_035s-e.pdf

agreements/MoUs	
Mandate/objective/scope	To ensure the long-term conservation and sustainable use of the fishery resources through cooperation among the Contracting Parties, and to promote the sustainable development of fisheries, taking into account the needs of developing States bordering the area of application that are Contracting Parties to the Agreement, and in particular the least-developed among them and small island developing States. ⁴¹⁴
Geographic coverage	High seas. The area of application of the Agreement is bounded by a line joining the following points along parallels of latitude and meridians of longitude, excluding waters under national jurisdiction: Commencing at the landfall on the continent of Africa of the parallel of 10° North; from there east along that parallel to its intersection with the meridian of 65° East; from there south along that meridian to its intersection with the equator; from there east along the equator to its intersection with the meridian of 80° East; from there south along that meridian to its intersection with the parallel of 20° South; from there east along that parallel to its landfall on the continent of Australia; from there south and then east along the coast of Australia to its intersection with the meridian of 120° East; from there south along that meridian to its intersection with the parallel of 55° South; from there west along that parallel to its intersection with the meridian of 80° East; from there north along that meridian to its intersection with the meridian of 30° East; from there north along that meridian to its landfall on the continent of Africa.
Species/stocks coverage	All resources of fish, molluscs, crustaceans and other sedentary species, but excluding: (i) sedentary species subject to the fishery jurisdiction of coastal States pursuant to Article 77(4) of the 1982 UNCLOS; and (ii) highly migratory species listed in Annex I of the UNCLOS. 416
Parties	Australia, Cook Islands, European Union, Mauritius, Seychelles. The following states have signed the Agreement, but did not ratify yet: Comoros, France, Kenya, Madagascar, Mozambique, and New Zealand. 417
Secretariat	No seat or permanent secretariat, since SIOFA is a regional fishery arrangement. The Meeting of the Parties shall decide on arrangements for the carrying out of secretariat services, or the establishment of a secretariat, in which case its nature would change as it would become a RFB. 418
Institutional framework	The main organ of SIOFA is the Meeting of the Parties, which takes place at least once a year and, to the extent practicable, back-to-back with meetings of the South West Indian Ocean Fisheries Commission. 419 The subsidiary organs are: -Scientific Committee, which shall meet at least once a year, and preferably prior to the Meeting of the Parties; -Compliance Committee, which shall meet, in conjunction with the Meeting of the Parties and shall report, advise and make recommendations to the Meeting of the Parties. The Meeting of the Parties might also establish temporary, special or standing committees and working groups. 420

⁴¹⁴ Agreement, Art. 2, available at http://www.fao.org/fileadmin/user_upload/legal/docs/035t-e.pdf Agreement, Art. 3, available at http://www.fao.org/fileadmin/user_upload/legal/docs/035t-e.pdf ; <a href="http://www.fao.org/fileadmin/user_uploadm

Agreement, Art. 1(f).

Agreement, Art. 1(f).

http://www.fao.org/fileadmin/user_upload/legal/docs/1_035s-e.pdf

http://www.fao.org/fishery/rfb/siofa/en

Agreement, Art. 5(2).

Decision-making	Unless otherwise provided in the Agreement, decisions of the Meeting of the Parties and its subsidiary bodies on matters of substance shall be
	taken by the consensus of the Contracting Parties present. Decisions on other matters shall be taken by a simple majority of the Contracting
	Parties present and voting. 421
Financial arrangements	n/a
Expenditures	n/a
Further information	http://www.fao.org/fileadmin/user_upload/legal/docs/035t-e.pdf
	http://www.fao.org/fishery/rfb/siofa/en

Indian Ocean Tuna Commission (IOTC)

Legal basis	The Agreement for the Establishment of the Indian Ocean Tuna Commission was concluded under Article XIV of the FAO Constitution. It was approved by the FAO Council on 25 November 1993 and came into force on 27 March 1996. 422 IOTC is the direct inheritor of the work conducted under the Indo-Pacific Tuna Development and Management Programme (IPTP), which was
	set up in 1982 in Colombo, Sri Lanka, with funding from UNDP and execution by FAO. Since 1986, IPTP was funded totally by member country contributions. 423
Policy instruments	Information not available.
Cooperation agreements/MoUs	Information not available.
Mandate/objective/scope	To promote cooperation among its members with a view to ensuring, through appropriate management, the conservation and optima utilization of stocks covered by this Agreement and encouraging sustainable development of fisheries based on such stocks. ⁴²⁴
Geographic coverage	The Indian Ocean (defined for the purpose of the Agreement as being FAO Statistical Areas 51 and 57), and adjacent seas, north of the Antarctic Convergence, insofar as it is necessary to cover such seas for the purpose of conserving and managing stocks that migrate into or out of the Indian Ocean. In 1999, the Commission extended the western boundary of the IOTC statistical area from 30°E to 20°E, thus eliminating the gap in between the areas covered by the IOTC and ICCAT. High seas and national waters.

Agreement, Art. 7.
Agreement, Art. 8.
http://www.iotc.org/English/info/mission.php

http://www.iotc.org/English/info/background.php

http://www.iotc.org/English/info/mission.php
Agreement, Art. II, available at ftp://ftp.fao.org/FI/DOCUMENT/iotc/Basic/IOTCA_E.pdf
http://www.fao.org/fishery/rfb/iotc/en 425

Species/stocks coverage	Tuna and tuna-like species in the Indian Ocean and adjacent seas. The species listed in Annex B of the Agreement are under the management
•	mandate of the IOTC. In addition, the Commission has instructed the Secretariat to collate data on non-target, associated and dependent species
	affected by tuna fishing operations. 427
Parties	Members: Australia, Belize, China, Comoros, Eritrea, European Union, France, Guinea, India, Indonesia, Iran, Japan, Kenya, Madagascar,
	Malaysia, Maldives, Mauritius, Mozambique, Oman, Pakistan, Philippines, Republic of Korea, Seychelles, Sierra Leone, Sri Lanka, Sudan,
	Thailand, United Kingdom, Tanzania, Vanuatu.
	Cooperative Non-Contracting Parties: Senegal, South Africa. 428
Secretariat	The Secretariat of the Commission is based in Victoria, Seychelles. It consists of the Secretary and such staff appointed by him/her and under
	his/her supervision. Currently, the Secretariat consists of 5 international staff, 5 local staff and 1 seconded staff of the Seychelles Fishing
	Authority (SFA). The Secretary is responsible for implementing the policies and activities of the Commission and shall report thereon to the
	Commission. 429
Institutional framework	The governing body is the Commission, which is empowered to adopt conservation and management measures. Conservation and management
	measures binding on members of the Commission must be adopted by a two-thirds majority of members present and voting. Each member of the
	Commission has one vote. Individual members objecting to a decision are not bound by it. Non-binding recommendations concerning
	conservation and management of the stocks for furthering the objectives of the Agreement need only be adopted by a simple majority of its
	members present and voting. Sessions of the Commission are normally held annually. Subsidiary bodies include the following:
	Scientific Committee, Compliance Committee, Standing Committee on Administration and Finance and about 10 Working Parties. 430
Decision-making	Unless otherwise provided in the Agreement, decisions and recommendations of the Commission shall be taken by a majority of the votes cast. 431
Financial arrangements	The funding of the Commission comes from contributions of contracting parties. The scheme of contributions was adopted at the First Special
	Session of the Commission in 1997 and is divided into four components as follows:
	(i) 10 percent of the total budget of the Commission is divided equally among all the members;
	(ii) 10 percent of the total budget is divided equally among the members having fishing operations in the Area targeting species covered by the
	Commission;
	(iii) 40 percent of the total budget is allocated among the members on the basis of per caput GNP;
	(iv) 40 percent of the total budget is allocated among the members in proportion to their average catch in the three calendar years beginning with
	the year five years before the year to which the contributions relate, with developed countries paying more per unit catch. 432

http://www.iotc.org/English/info/mission.php; http://www.fao.org/fishery/rfb/iotc/en; Agreement, Art. III. Annex B of the Agreement is included in the Agreement, which can be downloaded in full from the following site: http://www.iotc.org/English/info/basictext.php

http://www.iotc.org/English/info/comstruct.php

http://www.iotc.org/English/info/contact.php; http://www.fao.org/fishery/rfb/iotc/en; http://www.iotc.org/English/info/staff.php http://www.fao.org/fishery/rfb/iotc/en; http://www.fao.org/fishery/rfb/iotc/en; http://www.iotc.org/English/info/comstruct.php; Agreement, Art. IX and XII.

⁴³¹ Agreement, Art. VI (2).

http://www.iotc.org/English/info/contributions.php. The contribution scheme 2012 is available in the Report of the 16th session of the IOTC, 22-26 April 2012, Appendix XIII, p. 58: http://www.iotc.org/files/proceedings/2012/s/IOTC-2012-S16-R[E].pdf

Expenditures	Administrative expenditures (staff costs) 2012: 1,405,275 USD.
	Grand total expenditures (for staff as well as for activities) 2012: 2,344,778 USD. 433
Further information	http://www.iotc.org/English/index.php
	http://www.fao.org/fishery/rfb/iotc/en

Southwest Indian Ocean Fisheries Commission (SWIOFC)

Legal basis	SWIOFC was established in 2004 by Resolution 1/127 of the FAO Council under Article VI 1 of the FAO Constitution. Its Rules of Procedures were adopted by the Commission at its First session in 2005. 434
Policy instruments	Information not available.
Cooperation agreements/MoUs	Information not available.
Mandate/objective/scope	Without prejudice to the sovereign rights of coastal States, the Commission shall promote the sustainable utilization of the living marine resources of the area of the Commission, by the proper management and development of the living marine resources, and address common problems of fisheries management and development faced by the Members of the Commission. 435
Geographic coverage	National waters. The area of competence of the Commission shall be all the waters of the South West Indian Ocean within the national jurisdiction of coastal States within the area of competence, being all waters of the Indian Ocean bounded by a line drawn as follows: from a point on the high water mark on the East African coast at latitude 10° 00 N, thence due east along this parallel to the longitude 65°00 E, thence due south along this meridian to the equator, thence due east along this parallel to the longitude 80° 00 E, thence due south along this meridian to a parallel 45° 00 S, thence due west along this parallel to the longitude 30° 00 E, thence due north along this meridian to the coast of the African Continent, as shown in the map in the Annex to the Statutes.
Species/stocks coverage	All living marine resources without prejudice to the management and responsibilities and authority of other competent fisheries and other living marine resources management organizations or arrangements in the area of competence. 437
Parties	Comoros, France, Kenya, Madagascar, Maldives, Mauritius, Mozambique, Seychelles, Somalia, South Africa, Tanzania, Yemen. 438
Secretariat	The Secretariat is provided by FAO Sub regional Office for Southern Africa (SFS). It is based in Harare, Zimbabwe. 439

Report of the 16th session of the IOTC, 22-26 April 2012, Appendix XII, p. 57, available at: http://www.iotc.org/files/proceedings/2012/s/IOTC-2012-S16-

ftp://ftp.fao.org/fi/DOCUMENT/safr/swiofc_1_2005/inf4e.pdf; http://www.fao.org/fishery/rfb/swiofc/en

Statute, Art. 4, available at ftp://ftp.fao.org/fi/DOCUMENT/safr/swiofc 1 2005/inf4e.pdf

Statutes, Art. 1 and Annex I, available at ftp://ftp.fao.org/fi/DOCUMENT/safr/swiofc 1 2005/inf4e.pdf http://www.fao.org/fishery/rfb/swiofc/en; Statutes, Art. 2.

http://www.fao.org/fishery/rfb/swiofc/en

Institutional framework	Meetings of the Commission shall be held at least once every two years. Meetings have taken place in 2005, 2006, 2007, 2009 and 2011.
	The Commission has established a Scientific Committee, and it may establish, on an <i>ad hoc</i> basis, such other committees or working parties. The
	Commission has established one working party on fisheries data and statistics. 440
Decision-making	Decisions of the Commission shall be taken by a majority of the votes cast, unless otherwise provided in the Rules of Procedure.
	Upon the request of any Member of the Commission, voting shall be by roll-call, in which case the vote of each Member shall be recorded. When
	the Commission so decides, voting shall be by secret ballot. 441
Financial arrangements	Information not available.
Expenditures	Information not available.
Further information	ftp://ftp.fao.org/fi/DOCUMENT/safr/swiofc 1 2005/inf4e.pdf
	http://www.fao.org/fishery/rfb/swiofc/en

Regional Commission for Fisheries (RECOFI)

Legal basis	The Agreement for the Establishment of the Commission was concluded under Article XIV body of the FAO Constitution. It was approved by the FAO Council in November 1999 and came into force on 26 February 2001. The Rules of procedure were adopted at the Commission's First Session, October 2001.
	RECOFI in effect replaces in terms of geographical area the former Committee for the Development & management of the Fisheries Resources of the Gulfs, a subsidiary body of the Indian Ocean Fishery Commission (IOFC). The Gulfs Committee was abolished by IOFC at its Eleventh Session in February 1999. IOFC was itself abolished by Resolution 116/1 of the council in June 1999.
Policy instruments	Information not available.
Cooperation agreements/MoUs	Information not available.
Mandate/objective/scope	To promote the development, conservation, rational management and best utilization of living marine resources, as well as the sustainable development of aquaculture. 444
Geographic coverage	National waters.

http://www.fao.org/fishery/rfb/swiofc/en

Statutes, Art. http://www.fao.org/fishery/rfb/swiofc/en; Rules IV(1), available of Procedure, Rule at ftp://ftp.fao.org/fi/DOCUMENT/safr/swiofc_1_2005/2e.pdf

Rules of Procedure, Rule 6, available at ftp://ftp.fao.org/fi/DOCUMENT/safr/swiofc 1 2005/2e.pdf

http://www.fao.org/fishery/rfb/recofi/en; ftp://ftp.fao.org/FI/DOCUMENT/RNE/recofi agreement text.pdf http://neareast.fao.org/Pages/PageCreator.aspx?lang=EN&I=104120&CId=0&CMSId=787&DId=10002

http://www.fao.org/fishery/rfb/recofi/en

	The Commission and the forest and a small like in the small and a small back following the state from De Diches
	The Commission carries out its functions and responsibilities in the region, bounded in the south by the following rhomb lines: from Ras Dhabat
	Ali in (16° 39'N, 53° 3'30"E) then to a position in (16° 00'N, 53° 25'E) then to a position in (17° 00'N, 56° 30'E) then to a position in (20°
	30'N, 60° 00'E) then to Ras Al-Fasteh in (25° 04'N, 61° 25'E). 445
Species/stocks coverage	All living marine resources in the Agreement area, with the exception of internal waters.
Parties	Bahrain, Iraq, Iran (Islamic Rep. of), Kuwait, Oman, Qatar, Saudi Arabia, United Arab Emirates. 446
Secretariat	The Secretariat is currently provided by FAO. It is based at the seat of the FAO Regional Office for the Near East and North Africa in Cairo. 447
Institutional framework	The Commission is composed of all Members and is empowered to adopt conservation and management measures.
	The Commission normally meets every two years at the time and date the Commission determines.
	The Commission is empowered to establish temporary, special or standing committees to study and report on matters pertaining to the purposes
	of the Commission and working groups to study and recommend on specific technical problems. To date no committees have been constituted,
	only the following working groups:
	-Working group on Aquaculture (WGA)
	-Working group on Fishery Statistics (WGS). At its Fourth Session, held in Jeddah, Kingdom of Saudi Arabia, from 7 to 9 May 2007, the
	Commission decided to expand its current Working Group on Fishery Statistics to a wider Working Group on Fisheries Management
	(WGFM). 448
Decision-making	Conservation and management measures binding on Members of the Commission must be adopted by a two-thirds majority of Members present
0	and voting. Each Member has one vote. Any Member of the Commission may object to a decision: Members objecting to a decision are not
	bound by it. 449
Financial arrangements	RECOFI's core budget is funded by the contributions of the Member countries of the Commission, which pay their share annually. The practice
9	has been for Member countries to pay their share of the budget on an equal basis. Each Country Member's yearly share of contribution is \$ 5000
	(USD). ⁴⁵⁰
Expenditures	Total expenditures 2003-May 2009: USD 260,958.
-	Total expenditures 2007-May 2009: USD 190,132. 451
Further information	http://www.fao.org/fishery/rfb/recofi/en

http://www.fao.org/fishery/rfb/recofi/en; Agreement, Art. IV, available at ftp://ftp.fao.org/FI/DOCUMENT/RNE/recofi agreement text.pdf

ftp://ftp.fao.org/FI/DOCUMENT/RNE/recofi agreement text.pdf; http://www.fao.org/fishery/rfb/recofi/en

http://www.fao.org/fishery/rfb/recofi/en

http://www.fao.org/fishery/rfb/recofi/en; http://neareast.fao.org/Pages/PageCreator.aspx?lang=EN&I=104120&CId=0&CMSId=787&DId=10002

http://www.fao.org/fishery/rfb/recofi/en

http://www.fao.org/fishery/rfb/recofi/en; http://neareast.fao.org/Pages/PageCreator.aspx?lang=EN&I=104120&CId=0&CMSId=787&DId=10002

RECOFI 5th Session, 12-14 May 2009, Administrative and Financial Reports, pp. 4 and 10, Financial statement and Appendix 4, available at ftp://ftp.fao.org/docrep/fao/meeting/016/aj517e.pdf

II.3 Mediterranean and Black Sea

General Fisheries Commission for the Mediterranean (GFCM)

Legal basis	The Agreement for the establishment of the General Fisheries Commission for the Mediterranean (GFCM), under the provisions of Article XIV of the FAO constitution, was approved by the FAO Conference in 1949 and entered into force in 1952. Amendments to this Agreement were approved in 1963, 1976 and 1997. The latter amendments were related to the change in name of GFCM previously "General Fisheries Council for the Mediterranean" and to new obligations for the Contracting Parties including their contributions to an autonomous budget for the functioning of the Commission. These new obligations came into force on 29 April 2004 for those countries that have accepted it. Status of acceptance of the 1997 amendments to the GFCM Agreement: So far, 21 Members have deposited their instruments of acceptance (Appendix 3). Members that have not yet done so are Egypt (remitting its
	contribution) and Israel. Regarding the case of the Syrian Arab Republic, the Secretariat received a letter on 17 September 2010 from the Syrian Embassy in Rome notifying that Syria ratified the agreement on 12 July 2009. According to FAO Legal Office, this Letter could not be considered as a formal ratification since the specific standard model for the ratification process had not been used. The Syrian Embassy was informed accordingly. 453
Policy instruments	n/a
Cooperation	-MoU between GFCM and IUCN;
agreements/MoUs	-MoU between GFCM and CIHEAM/IAMZ;
	-MoU between GFCM and UNEP/RAC-SPA.
	The following draft MoUs have been proposed to the Commission in May 2012 (report with decisions not available yet):
	- MoU between GFCM and UNEP-MAP (which would supersede the one concluded between GFCM and RAC/SPA)
	- MoU between GFCM and ACCOBAMS;
	- MoU between GFCM and BLACK SEA COMMISSION;
	- MoU between GFCM and MedPAN;
	- MoU between GFCM and RACMED;
	- MoU between GFCM and EUROFISH. 454

-

http://www.gfcm.org/gfcm/about/en

GFCM-CAF (2012) Third Session of CAF 14-19 May 2012, Report of the Secretariat on Administrative and Financial Issues, p. 5, section 23; p. 15, Appendix 3 Status of acceptance of the GFC Agreement as amended in 1997, available at http://151.1.154.86/GfcmWebSite/GFCM/36/CAF_III_2012_2_GFCM_XXXVI_2012_6-e_Rev.1.pdf; Status of Acceptance, available at http://ftp.fao.org/FI/DOCUMENT/gfcm/web/GFCMStatusacceptance.pdf

ftp://ftp.fao.org/fi/DOCUMENT/gfcm/gfcm_32/inf10e.pdf; GFCM Framework for Cooperation with Party Organizations – Memoranda of Understanding, 36th Session of the Commission, 14-19 May 2012, p. 1-2, available at http://151.1.154.86/GfcmWebSite/GFCM/36/GFCM_XXXVI_2012_Inf.5-e.pdf

Mandate/objective/scope	To promote the development, conservation, rational management and best utilization of living marine resources, as well as the sustainable
	development of aquaculture in the Mediterranean, Black Sea and connecting waters. ⁴⁵⁵
Geographic coverage	Mediterranean, Black Sea and connecting waters. 456
Species/stocks coverage	All living marine resources in the area covered by GFCM. 457
Parties	Albania, Algeria, Bulgaria, Croatia, Cyprus, Egypt, European Union, France, Greece, Italy, Israel, Japan, Lebanon, Libya, Malta, Monaco,
	Morocco, Romania, Montenegro, Slovenia, Spain, Syrian Arab Republic, Tunisia, Turkey. 458
Secretariat	Located in Rome, Italy. The staffs consist of 10 persons. 459
Institutional framework	The GFCM holds its regular session annually and operates during the intercessional period by means of its committees, namely the Scientific
	Advisory Committee (SAC), the Committee on Aquaculture (CAQ), the Compliance Committee (CoC), the Committee of Administration and
	Finance (CAF) and their respective subsidiaries. 460
Decision-making	By a majority of the votes cast, except as otherwise provided by the Agreement. 461
Financial arrangements	Member contributions are based on the following factors for calculation:
	Membership: 10 percent
	Wealth component: 35 percent
	Catch component: 55 percent ⁴⁶²
	Status of the 2011 contributions: 20 Members have deposited their instruments of acceptance and remitted their contributions; 1 Member (the
	Syrian Arab Republic) has neither yet deposited the formal instruments of acceptance nor remitted its contribution; 3 Members (Greece, Libya
	and Monaco) have deposited their instruments of acceptance but have not paid their contribution; 1 Member (Israel) has neither deposited its
	instrument of acceptance (nor participated in the vote for the selection of Executive Secretary), nor paid its contribution. 463
Expenditures	The Commission adopted its 2011 autonomous budget at a value of US \$ 1 708 239. 464
Further information	http://www.gfcm.org/gfcm/about/en

_

http://www.gfcm.org/gfcm/about/en#Org-OrgsInvolved

http://www.gfcm.org/gfcm/about/en

http://www.gfcm.org/gfcm/about/en

http://www.gfcm.org/gfcm/about/en#Org-OrgsInvolved

http://www.gfcm.org/gfcm/about/en

http://www.gfcm.org/gfcm/about/en

Agreement, Art. II (2).

GFCM Financial Regulations, Annex: Scheme for the calculation of contributions, available a ftp://ftp.fao.org/FI/DOCUMENT/gfcm/web/GFCMFinancialRegulations.pdf

GFCM-CAF (2012) Third Session of CAF 14-19 May 2012, Report of the Secretariat on Administrative and Financial Issues, p. 5, section 25, available at http://151.1.154.86/GfcmWebSite/GFCM/36/CAF_III_2012_2_GFCM_XXXVI_2012_6-e_Rev.1.pdf

GFCM (2012), Report of the 35th session of the GFCM 9-14 May 2011, p. 29, section 98, available at http://www.fao.org/docrep/015/i2576e/i2576e.pdf

II.4 Pacific Ocean

Asia-Pacific Fishery Commission (APFIC)

Legal basis	Established under the Indo-Pacific Fisheries Commission Agreement (currently named 'Agreement for the Establishment of the Asia-Pacific
Legal basis	Fishery Commission', or 'Asia-Pacific Fishery Commission Agreement') formulated at Baguio, Philippines, on 26 February 1948, came into
	force on 9 November 1948. The FAO Conference at its 4th session (held in Washington from 15 to 29 November 1948) approved the
	establishment of this body under the title "Indo-Pacific Fisheries Council (IPFC)" under Article XIV of the FAO Constitution. At its 17th session
	(1976), IPFC changed its title to "Indo-Pacific Fishery Commission" and amended the Agreement in order to change the functions of the body.
	The IPFC Agreement was further amended by the Commission at its 24th session in 1993 to be known as Asia-Pacific Fisheries Commission
	(APFIC). The amendments were approved by the FAO Council at its 10th session in November 1994. 465 Last amended at the 25th session of the
	Commission in Seoul on 15-24 October 1996, and approved by the FAO Council at its 112 th session in Rome on 2-7 June 1997. 466
Policy instruments	APFIC Strategic Plan 2007-2012 ⁴⁶⁷
Cooperation	APFIC will act as a Regional Consultative Forum that works in partnership with other regional organizations and arrangements and members. It
agreements/MoUs	provides advice, coordinates activities and acts as an information broker to increase knowledge of fisheries and aquaculture in the Asia Pacific
	region to underpin decision making. 468
Mandate/objective/scope	To promote the full and proper utilization of living aquatic resources by the development and management of fishing and culture operations and
	by the development of related processing and marketing activities in conformity with the objectives of the APFIC members. 469
Geographic coverage	Both marine and inland waters of the Asia-Pacific area, including areas within national jurisdiction and the high seas. 470
	The members of the Commission shall, when accepting the Agreement, state explicitly to which territories their participation shall extend. In the
	absence of such a declaration, participation shall be deemed to apply to all the territories for the international relations of which the member is
	responsible. The scope of the territorial application may be modified by a subsequent declaration. 471
	The abolition of the Indian Ocean Fishery Commission (IOFC) and its Committee (BOBC) in June 1999 resulted in closer involvement of APFIC
	in the Bay of Bengal, as the functions of BOBC were transferred to APFIC, as approved by FAO Council Resolution 1/116. 472
<u>. </u>	in the Buy of Bengar, as the functions of Bobe were transferred to 71110, as approved by 1710 Council Resolution 1/110.

⁴⁶

http://iea.uoregon.edu/pages/view_treaty.php?t=1948-IndoPacificFisheries.AA19761105.EN.txt&par=view_treaty_html;

http://www.fao.org/docrep/007/ad500e/ad500e0c.htm; ftp://ftp.fao.org/FI/DOCUMENT/apfic/apfic_convention.pdf

http://www.fao.org/docrep/003/X6942E/x6942e06.htm

http://www.apfic.org/modules/wfdownloads/singlefile.php?cid=4&lid=42

http://www.apfic.org/uploads/APFIC%20strategy%202007-2012.pdf

http://www.apfic.org/modules/tinycontent/index.php?id=27

Agreement, Art. IV; http://www.apfic.org/modules/tinycontent/index.php?id=27

Agreement, Art. VI, available at http://www.fao.org/fishery/rfb/apfic/en

Agreement, Article XII.

http://www.apfic.org/modules/tinycontent/index.php?id=27; http://www.fao.org/fishery/rfb/apfic/en

	The practical description of the APFIC area was agreed as follows by the 71 st Meeting of the APFIC Executive Committee (Jakarta, 2007):
	- The EEZ waters of member countries in the Asian region and contiguous waters of northern Australia.
	- In particular, the Large Marine Ecosystem areas of: the Bay of Bengal, South China Sea, Yellow Sea and the Sulu-Sulawesi Marine
	Eco-region and the Arafura-Timor sea.
	- Asian inland waters of the APFIC member countries. 473
Species/stocks coverage	Both marine and inland living aquatic resources of the Asia-Pacific area. ⁴⁷⁴
Parties	Australia, Bangladesh, Cambodia, China, France, India, Indonesia, Japan, Malaysia, Myanmar, Nepal, New Zealand, Pakistan, Philippines,
	Republic of Korea, Sri Lanka, Timor Leste, Thailand, United Kingdom, United States of America, Vietnam. 475
Secretariat	The secretariat is provided and supported by FAO. It is based in the FAO Regional Office for Asia and the Pacific, Bangkok, Thailand. 476
	The secretariat officers also have regular functions as FAO officers. ⁴⁷⁷
Institutional framework	APFIC is an Article XIV FAO RFB established by FAO at the request of its members.
	The APFIC was originally established under the APFIC Agreement as the Indo-Pacific Fisheries Council in 1948 by the FAO.
	The Asia-Pacific Fishery Commission is the governing body of the APFIC. The Commission carries out its activities at intervals of 2 years. It is
	composed of all members.
	The Executive Committee advises the Commission. The Committee meets once a year between the Commissions' sessions. It consists of a chair,
	vice chair, outgoing chair and two members elected by the Commission. The secretary is an ex-officio member without a vote.
	The Committee may establish temporary, special or standing committees and/or working parties. ⁴⁷⁸ There are none at present. ⁴⁷⁹
Decision-making	Decisions are taken by a majority of the votes cast, unless a greater majority is required. 480
Financial arrangements	Although the Commission is already able to lever considerable in-kind resources from the APFIC member countries as well as find co-financing
	and funding of activities from FAO's extra-budgetary programmes and other donor or partner initiatives, the FAO cash and in-kind contributions
	remain the most significant source of funding to the Commission. Future funding scenarios for the work of the Commission are uncertain. The
	operational budget for APFIC (combining both cash and in-kind contribution) for previous biennia 2004-2005 and 2006-2007 was respectively
	US\$257 000 and US\$307 000 and in the 2008-2009 has reached US\$482 000. Although this budget shows increasing resourcing, it is principally

APFIC Strategic Plan 2007-2012, pp. 2-3. Agreement, Art. IV; http://www.apfic.org/modules/tinycontent/index.php?id=27

http://www.fao.org/fishery/rfb/apfic/en

APFIC Strategic Plan 2007-2012, p. 9.

Agreement, I-III, Art. available http://www.apfic.org/modules/wfdownloads/singlefile.php?cid=4&lid=42; at

http://www.apfic.org/modules/tinycontent/index.php?id=27
http://www.fao.org/fishery/rfb/apfic/en
Agreement, Art. II (2); http://www.apfic.org/modules/tinycontent/index.php?id=27

	because of increased co-financing of activities by member countries, projects or other partners, which recognize the relevance of the Commission's workshops to their own programmes. 481
Expenditures	Expenses of the Secretariat shall be determined and paid by the FAO within the limits of a biennial budget.
	Cooperative projects shall be submitted to the FAO Council prior to implementation. Contributions shall be paid into a trust fund established and administered by the FAO. 482
Further information	Regional fishery body: http://www.apfic.org/
	FAO factsheet: http://www.fao.org/fishery/rfb/apfic/en
	2000 Performance review: http://www.apfic.org/apfic_downloads/pubs_APFIC/2000-05%20APFIC%20-%20its%20changing%20role.pdf

Convention on the Conservation and Management of Pollock Resources in the Central Bering Sea (CCBSP)

Legal basis	The Convention was established on 16 June 1994 in Washington, D.C. On 16 June 1994, the Convention was signed by China, Republic of Korea, Russian Federation, and the United States of America. Japan and Poland signed it on 4 August 1994 and 25 August 25 1994, respectively. The Convention entered into force on 8 December 1995, for China, Poland, Russian Federation and the United States of America, on 21 December 1995, for Japan, and on 4 January 1996, for Republic of Korea. 483
Policy instruments	n/a
Cooperation	n/a
agreements/MoUs	
Mandate/objective/scope	The objectives are: (1) to establish an international regime for conservation, management and optimum utilization of Pollock resources in the Convention area; (2) to restore and maintain the Pollock resources in the Bering Sea at levels which will permit their maximum sustainable yield; (3) to cooperate in the gathering and examining of factual information concerning Pollock and other living marine resources in the Bering Sea; and (4) to provide, if the Parties agree, a forum in which to consider the establishment of necessary conservation and management measures for living marine resources other than Pollock in the Convention Area as may be required in the future. 484

_

http://www.fao.org/fishery/rfb/ccbsp/en

Asia-Pacific Fishery Commission, Report of the Seventy Second APFIC Executive Committee, Seventy-third Session, Nha Trang, Viet Nam, 23-25 August 2011, APFIC:ExCo/11/INF 03, July 2011, which includes the Report of the Executive Committee, Seventy-second session, Seoul, Republic of Korea, 23–25 September 2009, RAP Publication 2009/20 Food and Agriculture Organization of the United Nations, Regional Office for Asia and the Pacific, Bangkok 2009, pp. 7-8, paras. 44-45. Available at http://www.apfic.org/uploads/2011%20EXCO73_inf.pdf

⁴⁸² Agreement, Art. VIII.

Convention, Art. II, available at http://www.afsc.noaa.gov/REFM/CBS/Docs/Convention%20on%20Conservation%20of%20Pollock%20in%20Central%20Bering%20Sea.pdf

Geographic coverage	High seas.
	The high seas area of the Bering Sea beyond 200 nautical miles from the baselines from which the breadth of the territorial sea of the coastal
	States of the Bering Sea is measured, except as otherwise provided in the Convention. Activities under the Convention, for scientific purposes,
	may extend beyond the Convention Area within the Bering Sea. 485
Species/stocks coverage	Pollock resources in the Convention area. 486
Parties	China, Japan, Poland, Russian Federation, Republic of Korea, United States of America. 487
Secretariat	No secretariat. ⁴⁸⁸
Institutional framework	The Annual Conference of the Parties (COP) is the main decisional structure, and is held in rotation among the parties.
	At least one representative from each party participates in the Scientific and Technical Committee. 489
	Since 2010 both the meetings of the COP and Committee are conducted via e-mail. These virtual conferences are still hosted by the parties on
	rotation basis. 490
Decision-making	Each party has one vote in making decisions at the COP. Decisions of the Annual Conference on matters of substance shall be taken by
	consensus. A matter shall be deemed to be of substance if any party considers it to be of substance. Decisions on other matters shall be taken by a
	simple majority of votes of all parties. ⁴⁹¹
Financial arrangements	n/a
Expenditures	n/a
Further information	http://www.afsc.noaa.gov/REFM//CBS/convention_description.htm
	http://www.fao.org/fishery/rfb/ccbsp/en

Permanent Commission for the South Pacific (CPPS)

Legal basis	Established by the Convention on the Organization of the Permanent Commission of the Conference on the Use and Conservation of the Marine
	Resources of the South Pacific, signed by Chile, Ecuador and Peru at the First Conference on the Use and Conservation of the Marine Resources
	of the South Pacific, held in Santiago, Chile, on 18 August 1952. Colombia joined the CPPS on 9 August, 1979.

Convention, Art. I.

Convention, Art. II; http://www.afsc.noaa.gov/REFM/CBS/convention_description.htm

http://www.fao.org/fishery/rfb/ccbsp/en

Convention, Art. VI (1), Art. IX (1).

http://www.afsc.noaa.gov/REFM/CBS/Docs/15th%20Annual%20Conference/CBS%20Virtual%20Meeting%20Process.pdf; http://www.afsc.noaa.gov/REFM/CBS/Default.htm

Convention, Art. V.

	The CCPS was established under the name of 'Permanent Commission for the Conference on Exploitation and Conservation of the Marine Resources in the South Pacific', as a result of the Complementary agreement to the Declaration of Sovereignty over the 200 mile maritime zone (Declaration on the Maritime Zone), Lima, 4 December 1954. The legal framework of CPPS includes also 15 Agreements and Protocols on fishing management and research as well as 1 Declaration of the Presidents of the States Parties of CPPS and 7 Ministerial Declarations. - Framework Agreement for the Conservation of the Living Marine Resources on the High Seas of the Southeast Pacific, Santiago, 14 August 2000. Not in force. - August 2000. Not in force.
Policy instruments	Information not available.
Cooperation agreements/MoUs	Information not available.
Mandate/objective/scope	Objective: To secure for the people of the States Parties of CPPS food supplies and provide the means of developing their economy through the sustainable exploitation of marine resources. 494 Vision: A maritime system and an effective strategic alliance in coordinating maritime policies between its Member States in order to secure a healthy and resilient marine area in the Southeast Pacific for current and future generations. Mission: To coordinate and promote maritime policies of its Member States for the conservation and responsible use of natural resources and its environment for the benefit and sustainable development of their people. 495
Geographic coverage	High seas, national waters. The Agreement refers to the 200nm of national jurisdiction of CPPS member countries from the Pacific coast, including around islands. In 2000, the Ministries of Foreign Affairs of States Parts of CPPS reaffirmed the right of the States to take the appropriated measures to explore, exploit and manage living resources existing in their 200 miles zones, according to the instruments and practices globally accepted, with special reference to the United Nations Law of the Sea. Additionally, States reiterated their legitimate interest in the conservation and optimum utilization of the marine resources beyond their 200 miles zones, when these resources are part of the same populations of species existing in their 200 miles zones, or populations of species associated with them.
Species/stocks coverage	Fishing resources or any type of products and richness of common interest existing in the waters under jurisdiction of States Parts of CPPS and beyond. 497
Parties	Chile, Colombia, Ecuador, Peru ⁴⁹⁸

http://www.fao.org/fishery/rfb/cpps/en Law of the Sea Bulletin, 70-78, No. 45 (2001).

http://www.fao.org/fishery/rfb/cpps/en
Information Brochure (2012), p. 2, available at http://cpps.dyndns.info/cpps-docs-web/images/CPPS-2012-eng.pdf

http://www.fao.org/fishery/rfb/cpps/enhttp://www.fao.org/fishery/rfb/cpps/en

http://cpps.dyndns.info/cpps-docs-web/images/CPPS-2012-eng.pdf; http://www.fao.org/fishery/rfb/cpps/en

Secretariat	Located in Guayaquil, Ecuador. 499
Institutional framework	The Meeting of Ministers of Foreign Affairs of each Member State is the highest Authority of the Permanent Commission for the South Pacific.
	Its specific function is to determine global policies and establish guidelines for the activities carried out by the CPPS.
	The General Secretariat is the coordinating, promoting and executing organ of the CPPS, in compliance with the mandates set forth by the
	Meetings of Foreign Affairs Ministers and Assemblies.
	The Under-Secretariat coordinates legal matters and promotes the nature of the CPPS as a regional maritime organization.
	The Scientific Directorate coordinates and fosters the development of scientific and technological activities, Programs and Projects concerning
	marine related matters of common interest to the Member States of the CPPS.
	The Economic Directorate is responsible for supporting and providing advisory assistance to the General Secretariat. 500
	CPPS is also the Executive Secretariat of the Plan of Action for the Protection of the Marine Environment and Coastal Areas of the Southeast
	Pacific (Lima Convention, 1981). ⁵⁰¹
Decision-making	Information not available.
Financial arrangements	Information not available.
Expenditures	Information not available.
Further information	http://www.cpps-int.org/
	http://cpps.dyndns.info/cpps-docs-web/images/CPPS-2012-eng.pdf
	http://www.fao.org/fishery/rfb/cpps/en

Forum Fisheries Agency (FFA)

Legal basis	Established by the South Pacific Forum Fisheries Agency Convention, signed in Honiara, Solomon Islands, on 10 July 1979, and entered into
	force on 9 August 1979.
Policy instruments	FFA Strategic Plan 2005-2020 ⁵⁰²
Cooperation	Agreement between the Government of the United States and the South Pacific Forum Fisheries Agency, done at Auckland (1992) and Suva
agreements/MoUs	(1993). ⁵⁰³ FFA administers and provides support for the implementation of the Multilateral Treaty on Fisheries Between Certain Governments of
	the Pacific Island States and the Government of the United States of America (US Treaty). The US Treaty first started in 1987 and it has been

http://www.fao.org/fishery/rfb/cpps/en; http://www.cpps-int.org/http://www.fao.org/fishery/rfb/cpps/en; http://www.cpps-int.org/index.php/la-secretaria.html

http://www.fao.org/fishery/rfb/cpps/en http://www.ffa.int/system/files/FFA_STRATEGIC_PLAN_2005-2020_0.pdf Included in the US Treaty, pp. 45-46, available at http://www.ffa.int/system/files/USA-PI%20States%20Treaty%20on%20Fish.pdf

renewed on two occasions, with the last renewal in 2003 and to run for 10 years until 2013. The US Treaty enables US purse seine fishing vessels to fish in the waters of the 16 Pacific Island Parties which are: Australia, Cook Islands, Federated States of Micronesia, Fiji, Kiribati, Marshall Islands, Nauru, New Zealand, Niue, Palau, Papua New Guinea, Samoa, Solomon Islands, Tonga, Tuvalu, and Vanuatu. 504

FFA administers and provides support for negotiations and meetings regarding the following fishing treaties and arrangements:

The Federated States of Micronesia Arrangement for Regional Fisheries Access (FSM Arrangement):

This arrangement was developed as a mechanism for domestic vessels of the PNA to access the fishing resources of other parties. It was signed on the 30 Nov 1994 and came into force on the 23 Sep 1995. Signatories are Federated States of Micronesia, Marshall Islands, Nauru, Palau, Papua New Guinea and Solomon Islands. Sep 1995. Revised version adopted by FSMA13 on 9 May 2008, Koror, Palau.

Nauru Agreement Concerning Cooperation in the Management of Fisheries of Common Interest:

This is a sub-regional agreement on terms and conditions for tuna purse seine fishing licences in the region. The Parties to the Nauru Agreement are Federated States of Micronesia, Kiribati, Marshall Islands, Nauru, Palau, Papua New Guinea, Solomon Islands and Tuvalu. It has 3 Implementing Arrangements which set out specific rules for fishing in these countries. 506

Niue Treaty on Cooperation in Fisheries Surveillance and Law Enforcement in the South Pacific Region:

The Niue Treaty is an agreement on cooperation between FFA members about monitoring, control and surveillance of fishing - it includes provisions on exchange of information (about where the position and speed of vessels at sea, which vessels are without licences) plus procedures for cooperation in monitoring, prosecuting and penalising illegal fishing vessels. 507

The Palau Arrangement for the Management of the Western Pacific Purse Seine Fishery:

This arrangement was developed by the Parties to the Nauru Agreement and entered into force in November 1995. The arrangement set a limit on the number of purse seine vessels that could be licensed by the Parties and allocated these licences by fleet. Signatories to the Palau Arrangement are Federated States of Micronesia, Kiribati, Marshall Islands, Nauru, Papua New Guinea, Palau, Solomon Islands, and Tuvalu. ⁵⁰⁸

Mandate/objective/scope

Corporate mission:

To enable Member Countries to manage, conserve and use the tuna resources in their Exclusive Economic Zones and beyond, through enhancing national capacity and strengthening regional solidarity. Vision statement:

http://www.ffa.int/taxonomy/term/441

http://www.ffa.int/system/files/FSM%20Arrangement 0.pdf; http://www.ffa.int/taxonomy/term/443

http://www.ffa.int/system/files/%252Fhome/ffaadmin/%252Ffiles/ffa/Nauru%20Agreement.pdf; http://www.ffa.int/nauru_agreement.http://www.ffa.int/system/files/%252Fhome/ffaadmin/%252Ffiles/ffa/Niue%20Treaty.pdf; http://www.ffa.int/taxonomy/term/451

http://www.ffa.int/system/files/%252Fhome/ffaadmin/%252Ffiles/ffa/Palau%20Arrangement.pdf; http://www.ffa.int/taxonomy/term/442

	"We, the Member Countries of the Forum Fisheries Agency, will enjoy the highest level of economic and social benefits that is compatible with
	sustainable use of our tuna resources."509
Geographic coverage	High seas and national waters in the South Pacific region. No precise definition of the FFA's area of competence. 510
Species/stocks coverage	Tuna and tuna-like species ⁵¹¹
Parties	Australia, Cook Islands, Republic of Fiji, Kiribati, Marshall Islands, Fed.States of Micronesia, Nauru, New Zealand, Niue, Palau, Papua New Guinea, Samoa, Solomon Islands, Tokelau, Tonga, Tuvalu, Vanuatu. 512
Secretariat	Located on Honiara, Solomon Islands. ⁵¹³ Approximately 80 staff supports their national contact points in departments of foreign affairs and fisheries in each member jurisdiction. ⁵¹⁴ Organized in 6 divisions, led by an executive management unit headed by a director. ⁵¹⁵
Institutional framework	The governing body is the Forum Fisheries Committee (FFC). The FFC meets at least once every year for a regular session. At the request of at least 4 parties a special session might be held at any time. 516
Decision-making	The FFC endeavours to take decisions by consensus. Where consensus is not possible each Party has one vote and decisions are to be taken by a two-thirds majority of the Parties present and voting. 517
Financial arrangements	The budget is to be financed by contributions according to the shares set out in the Annex to the Convention as follows: Australia 1/3 Cook Islands 1/30 Fiji 1/30 Gilbert Islands 1/30 Nauru 1/30 New Zealand 1/3 Niue 1/30 Papua New Guinea 1/30 Solomon Islands 1/30 Tonga 1/30

http://www.ffa.int/about http://www.fao.org/fishery/rfb/ffa/en http://www.fao.org/fishery/rfb/ffa/en 511

http://www.ffa.int/members

⁵¹³ Convention, Art. I.

http://www.ffa.int/about http://www.fao.org/fishery/rfb/ffa/en Convention, Art. IV. 515

Convention, Art. IV.

	Tuvalu 1/30
	Western Samoa 1/30
	The Annex is subject to review from time to time by the FFC. ⁵¹⁸ The current shares are unknown.
Expenditures	Unaudited Income and Expenditure statement, as at 30 May 2011 ⁵¹⁹
	Revised Annual Budget: Total Actual + Commitments
	Total income: 17,869,971 18,131,704
	Total expenditure: 17,869,971 12,091,910
Further information	http://www.ffa.int/
	http://www.fao.org/fishery/rfb/ffa/en

Inter-American Tropical Tuna Commission (IATTC)

Legal basis	Established by the Convention for the Establishment of an Inter-American Tropical Tuna Commission, signed by the Governments of the United
	States of America and Costa Rica in Washington on 31 May 1949, entered into force on 3 March 1950.
	In 2003 the Convention for the Strengthening of the Inter-American Tropical Tuna Commission Established by the 1949 Convention (Antigua
	Convention) was opened to signature, and entered into force on 27 August 2010. 520
Policy instruments	n/a
Cooperation	IATTC-WCPFC Memorandum of Cooperation on data exchange signed on 11 December 2009.
agreements/Moues	IATTC-WCPFC Memorandum of Understanding signed in June 2006. ⁵²¹
Mandate/objective/scope	To ensure the long-term conservation and sustainable use of the fish stocks covered by the Convention. 522
Geographic coverage	High seas of the Eastern Pacific Ocean.
	The Convention Area is defined in Art. III of the Antigua Convention as follows:
	The area of the Pacific Ocean bounded by the coastline of North, Central, and South America and by the following lines:
	i. the 50°N parallel from the coast of North America to its intersection with the 150°W meridian;
	ii. the 150°W meridian to its intersection with the 50°S parallel; and
	iii. The 50°S parallel to its intersection with the coast of South America. 523

 $^{{}^{518} \}quad FFA\ Convention,\ Art.\ 6\ and\ Annex\ \underline{ftp://ftp.fao.org/FI/DOCUMENT/RFB/ffa/FFA_Convention.pdf}$

FFA Annual Report 2010-2011, Part 2, pp. 64-65. Available at: http://www.ffa.int/system/files/Part 2 FFA Annual Report 2010-11 0.pdf

http://www.fao.org/fishery/rfb/iattc/en; http://www.iattc.org/IATTCdocumentationENG.htm

⁵²¹ http://www.iattc.org/IATTCDocumentsENG.htm Convention, Art. II.

Convention, Art. III; http://www.fao.org/fishery/rfb/iattc/en

Species/stocks coverage	Tunas and tuna-like species and other species of fish taken by vessels fishing for tunas and tuna-like species in the Convention Area.
Parties	Members: Belize, Canada, China, Colombia, Costa Rica, Ecuador, El Salvador, European Union, France, Guatemala, Japan, Kiribati, Korea,
	Mexico, Nicaragua, Panamá, Perú, Chinese Taipei, United States of America, Vanuatu, Venezuela.
	Cooperating Non-Member: Cook Islands. ⁵²⁴
Secretariat	Located in La Jolla, California, United States.
	The staffs include the Director, the Coordinator of Scientific Research and other administrative and scientific staff. 525
Institutional framework	The Commission is composed of national sections, each consisting of from one to four members, appointed by the governments of the respective
	high contracting parties. The Commission meets at least once each year. The Commission is responsible for pursuing the objectives of the
	Convention.
	The Antigua Convention established:
	-the Committee for the Review of Implementation of Measures adopted by the Commission; and
	-the Scientific Advisory Committee. ⁵²⁶
Decision-making	By consensus. 527
Financial arrangements	Each Member's contribution shall be calculated as follows:
	10% of the total budget, minus any special contribution, divided equally among all the Members (base contribution); the remaining 90% is shared
	among the Members, weighted by Gross National Income (GNI) category, as follows:
	i. An operational component (10%);
	ii. The catches by their flag vessels (70%);
	iii. Their utilization of tuna from the Convention Area (10%). 528
Expenditures	Information not available.
Further information	http://www.iattc.org/HomeENG.htm
	http://www.iattc.org/IATTCDocumentsENG.htm
	http://www.fao.org/fishery/rfb/iattc/en

International Pacific Halibut Commission (IPHC)

.

http://www.iattc.org/IATTCdocumentationENG.htm; http://www.iattc.org/HomeENG.htm, website last modified 13 June 2012.

http://www.iattc.org/StaffENG.htm; Convention, Art. XII, Art. XIII.

http://www.iattc.org/CommissionersENG.htm; Convention, Art. VI (2), Art. VIII (1), Art. X, Art. XI.

⁵²⁷ Convention, Art. IX.

Resolution C-12-04, Ad hoc financing for fiscal years 2013-2017 and beyond, p. 1, available at http://www.iattc.org/PDFFiles2/Resolutions/C-12-04-Financing-formula.pdf

Legal basis	Established by the Convention for the Preservation of the Halibut Fishery, signed in Washington, DC, the United States of America, on 2 March 1923, which "authorized the formation of the International Fisheries Commission (later renamed the International Pacific Halibut Commission). The Convention was amended in 1930 and 1937. A new Convention between Canada and the United States of America for the Preservation of the Halibut Fishery of the Northern Pacific Ocean and Bering Sea was signed in Ottawa, Canada, on 2 March 1953 and entered into force on 28 October 1953. When the two countries extended their fishery jurisdictions, a Protocol Amending the Convention was signed in Washington, DC, the United States of America, on 29 March 1979 and entered into force on 15 October 1980. 529
Policy instruments	n/a
Cooperation agreements/MoUs	n/a
Mandate/objective/scope	The preservation of the halibut fishery of the Northern Pacific Ocean and Bering Sea. The 1979 amendment (termed a "protocol") included a general mandate for controlling national fleets "to develop the stocks of halibut in the Convention waters to those levels which will permit the optimum yield from the fishery and to maintain the stocks at those levels". 530
Geographic coverage	High seas, national waters. The Convention's area of application is off the west coasts of Canada and the United States, including the southern and western coasts of Alaska, within those nations' maritime areas in which either Party exercises exclusive fisheries jurisdiction, including any applicable internal waters (e.g., Puget Sound). The Canadian and U.S. governments have preferred to retain control over domestic allocation of halibut quota among user groups. This is allowed by the Convention, which states that each country may implement domestic management measures that are in addition to, and more restrictive than, IPHC regulations. The convention of the conventio
Species/stocks coverage	Pacific halibut.
Parties	Canada, United States of America ⁵³³
Secretariat	Located in Seattle, United States of America. The Director and about 30 staff members at the secretariat are financially supported by Canada and the US. 534
Institutional framework	The IPHC has regulatory powers, and sets the total allowable catch of halibut in the Convention Area. Each year, the IPHC convenes an Interim Meeting in the late November to early December timeframe and an Annual Meeting in January. The purpose of the Interim Meeting is to present a preview of the stock assessment and a scan of research and financial status. The Annual Meeting centers on deliberations leading to decisions on catch limits, finalizing annual budgets, and confirming advice to member governments. Special topic-specific workshops, Commission

⁵

Performance Review of the IPHC (2012), p. 15, available at http://www.fao.org/fishery/rfb/iphc/en;, http://www.iphc.int/publications/techrep/tech0026.pdf

http://www.iphc.int/about-iphc.html

^{531 1979} Protocol amending the Convention, Art. I(3), available at http://www.iphc.int/publications/techrep/tech0026.pdf

Performance Review of the IPHC (2012), p. 15-16, available at http://www.iphc.int/documents/review/FINAL_IPHC_Performance_Review-April30.pdf

http://www.iphc.int/about-iphc.html

http://www.iphc.int/about-iphc.html

	retreats and more informal outreach by staff and Commissioners occur throughout the year.
	Under the current implementing legislation with the United States, the U.S. representatives must include an official from the National Oceanic and Atmospheric Administration, two individuals knowledgeable or experienced with the northern Pacific halibut fishery (one from Alaska, the other a non-resident of Alaska), and one of the three must also be a voting member of the North Pacific Fishery Management Council (NPFMC). Canadian Commissioners typically include a government representative and two non-government individuals. The non-government Commissioners may be individuals associated with the commercial fishing industry, First Nations or the recreational fishing sector. ⁵³⁵
	Conference Board: established in 1931. It includes representatives of commercial, recreational, subsistence, and First nations/native American harvesters. Members are designated by union and vessel owner organizations from both nations.
	Processor Advisory Group: established in 1996. It represents halibut processors Research Advisory Board: established in 1999. It consists of both fishers and processors and offers suggestions to the IPHC Director and staff on research studies that should be conducted. 536
	Seasonal-temporary employees are engaged each year to collect data on the landings and the fishery, and to participate in vessel research. The Commission also hires 20-25 samplers to go on about 15 vessels to complete the Standardized Stock Assessment surveys each year. The surveys occur between June and the end of August. 537
Decision-making	All decisions of the Commission shall be made by a concurring vote of at least two of the Commissioners of each Party. 538
Financial arrangements	The funding levels in Fiscal Year 2011 (October 2010 to September 2011) from the United States and Canada were \$3,243,500 and \$848,720, respectively. 539
Expenditures	Each Party shall pay the salaries and expenses of its own members. Joint expenses incurred by the Commission shall be paid by the two Parties in equal shares. However, upon recommendation of the Commission, the Parties may agree to vary the proportion of such joint expenses to be paid by each Party. Historically, the majority of appropriated funds have been used to cover staff salaries, commercial fisheries data collection, and research.
	Funding for annual stock assessment surveys is provided through a cost recovery program of selling fish which are caught and sampled, only to the level necessary to make the program cost-neutral over the long term. ⁵⁴¹
Further information	http://www.iphc.int/ http://www.fao.org/fishery/rfb/iphc/en

⁵³

Performance Review of the IPHC (2012), p. 15 http://www.iphc.int/documents/review/FINAL_IPHC_Performance_Review-April30.pdf

http://www.fao.org/fishery/rfb/iphc/en; http://www.iphc.int/about-iphc.html

Info sheet 'Who is the IPHC?', p. 2, available at http://www.iphc.int/documents/annmeet/2012/infosheets/4-WhoisIPHC.pdf

⁵³⁸ 1979 Protocol amending the Convention, Art. III(1), available at http://www.iphc.int/publications/techrep/tech0026.pdf

Info sheet 'Who is the IPHC?', p. 2, available at http://www.iphc.int/documents/annmeet/2012/infosheets/4-WhoisIPHC.pdf

⁵⁴⁰ 1979 Protocol amending the Convention, Art. III(1), available at http://www.iphc.int/publications/techrep/tech0026.pdf

Info sheet 'Who is the IPHC?', p. 2, available at http://www.iphc.int/documents/annmeet/2012/infosheets/4-WhoisIPHC.pdf

http://www.iphc.int/documents/review/FINAL_IPHC_Performance_Review-April30.pdf
http://www.fpic.mi/documents/review/PitvAL_FFTC_Ferrormance_Review-April 50.pdr

North Pacific Anadromous Fish Commission (NPAFC)

Legal basis	Established by the Convention for the Conservation of Anadromous Stocks in the North Pacific Ocean, signed in Moscow, Russian Federation, on 11 February 1992 and entered into force on 16 February 1993. It replaced the International Convention for the High Seas Fisheries of the
	North Pacific (INPFC), which had been in force since 1952. ⁵⁴²
Policy instruments	NPAFC Science Plan 2011-2015. ⁵⁴³
Cooperation	n/a
agreements/MoUs	
Mandate/objective/scope	To promote the conservation of anadromous stocks in the Convention Area. ⁵⁴⁴
Geographic coverage	High seas.
	The waters of the North Pacific Ocean and its adjacent seas, north of 33 degrees North Latitude beyond 200-miles zones of the coastal States.
	For scientific purposes the activities under the Convention may extend farther southward. 545
Species/stocks coverage	The anadromous fish covered by the Convention are as follows: chum salmon, coho salmon, pink salmon, sockey salmon, chinook salmon,
	cherry salmon and steelhead trout. ⁵⁴⁶
Parties	Canada, Japan, Republic of Korea, Russian Federation, United States of America. 547
Secretariat	Located in Vancouver, Canada.
	The 4 staff positions are: executive director, deputy director, administrative officer and secretary. 548
Institutional framework	The main body is the North Pacific Anadromous Fish Commission. Each party may appoint not more than three representatives, who may be
	accompanied at the meetings of the Commission by experts and advisers. The Commission meets at least once annually.
	There are currently 3 committees, a sub-committee, 6 working groups and 1 ad hoc working group. 549
Decision-making	By consensus on all important matters. By a simple majority of votes on all other matters. 550

http://www.fao.org/fishery/rfb/npafc/en; http://www.npafc.org/new/ipnfc.html

http://www.npafc.org/new/publications/Documents/PDF%202010/1255(2011-2015%20Science%20Plan).pdf

Convention, Art. VIII (2).

http://www.npafc.org/new/about_convention.html; 2010 Performance Review Panel Report, p. 9, available at http://www.npafc.org/new/about/Performance%20Review%20Report/Performance%20Review%20Report%20(Final).pdf

http://www.npafc.org/new/about convention.html; Convention, Art. II (1) and Annex (I).

http://www.fao.org/fishery/rfb/npafc/en

http://www.npafc.org/new/about_secretariat.html

http://www.npafc.org/new/about_structure.htm; Convention, Art. VIII.

Financial arrangements	Each party shall pay the expenses incurred by its representatives, experts and advisers.
	Expenses incurred by the Commission shall be paid by the Commission through contributions made by the parties. The current Schedule of
	contributions is unknown. ⁵⁵¹
Expenditures	The budget shall be divided equally among the parties. 552
Further information	Regional fishery body: http://www.npafc.org/new/index.html
	FAO fact sheet: http://www.fao.org/fishery/rfb/npafc/en
	2010 Performance review:
	http://www.npafc.org/new/about/Performance%20Review%20Report/Performance%20Review%20Report%20(Final).pdf

Pacific Salmon Commission (PSC)

Legal basis	In 1985, after many years of negotiation, the Pacific Salmon Treaty was signed, setting long-term goals for the benefit of the salmon and the two countries. The Pacific Salmon Commission is the body formed by the governments of Canada and the United States to implement the Pacific Salmon Treaty. In June of 1999, the United States and Canada reached a comprehensive new agreement (the "1999 Agreement") under the 1985 Pacific Salmon Treaty. Among other provisions, the 1999 Agreement established two bilateral Restoration and Enhancement funds. 553
Policy instruments	
Cooperation	
agreements/MoUs	
Mandate/objective/scope	The fundamental role of the Pacific Salmon Commission is two-fold:
	1. to conserve the Pacific Salmon in order to achieve optimum production:
	2. to divide the harvests so that each country reaps the benefits of its investment in salmon management. 554
Geographic coverage	The Commission itself does not regulate the salmon fisheries but provides regulatory advice and recommendations to the two countries. It has responsibility for all salmon originating in the waters of one country which are subject to interception by the other, affect management of the other country's salmon or affect biologically the stocks of the other country. In addition, the Pacific Salmon Commission is charged with taking into account the conservation of steelhead trout while fulfilling its other functions. 555
Species/stocks coverage	Pacific salmon.
Parties	Canada and United States

Convention, Art. VIII (10).

Convention, Art. XI (1) (2).

Convention, Art. XI (3).

http://www.psc.org/about.htm http://www.psc.org/about_role.htm

http://www.psc.org/about_role.htm

Secretariat	The Commission receives administrative support from its secretariat staff, headquartered in Vancouver, British Columbia.
	Secretariat staff members also provide technical information and advice concerning Fraser River sockeye and pink salmon harvest. The staffs are
	actively involved in the day-to-day regulation of sockeye and pink fisheries throughout the Fraser River Panel area of Jurisdiction. 556
Institutional framework	The Pacific Salmon Commission is a sixteen-person body with four Commissioners and four alternates each from the United States and Canada,
	representing the interests of commercial and recreational fisheries as well as federal, state and tribal governments. ⁵⁵⁷
Decision-making	Each country has one vote in the Commission. The agreement of both is required for any recommendation or decision by the Commission. 558
Financial arrangements	
Expenditures	
Further information	http://www.psc.org/

North Pacific Marine Science Organization (PICES)

Legal basis	Established by the Convention for a North Pacific Marine Science Organization (PICES), signed on 12 December 1990, entered into force on 24
	March 1992. ⁵⁵⁹
Policy instruments	PICES Strategic Plan, approved at the 2011 PICES Annual Meeting on 22 October 2011. ⁵⁶⁰
	PICES Strategy on Capacity Development, final report from the Study Group on PICES Capacity Building approved in November 2003. 561
Cooperation	None.
agreements/MoUs	
Mandate/objective/scope	To promote and coordinate marine research in the northern North Pacific and adjacent seas. And to promote the collection and exchange of
	information and data related to marine scientific research in the areas concerned. 562
Geographic coverage	High seas, national waters.
	The temperate and sub-Arctic region of the North Pacific Ocean and its adjacent seas, especially northward from 30°N. Activities of the PICES,
	for scientific reasons, may extend farther southward in the North Pacific Ocean, temperate and sub-Arctic region of the North Pacific Ocean and
	its adjacent seas. 563
Species/stocks coverage	All living resources in the area of competence. 564

http://www.psc.org/about org secretariat.htm http://www.psc.org/about organizational structure.htm 557

http://www.psc.org/about_org_commissioners.htm

http://www.pices.int/about/convention.aspx

http://www.pices.int/about/strategic_plan.aspx

⁵⁶¹ http://www.pices.int/capacity/capacity_main.aspx

Convention, Art. III.

http://www.fao.org/fishery/rfb/pices/en; Convention, Art II.

Parties	Canada, China, Japan, Republic of Korea, Russian Federation, United States of America.
Secretariat	Fisheries and Oceans Canada (DFO) hosts the PICES secretariat at the Institute of Ocean Sciences, Sidney, British Columbia, Canada. 565
	The 4 staff functions are: Executive Secretary, Deputy Executive Secretary, and Deputy Executive Secretary on Administration, Web and
	Database Administrator. 566
Institutional framework	The Governing Council, with scientific and administrative functions, is the main body of the PICES and meets annually. Each contracting party
	has member of the Council and can appoint up to 2 delegates, who may be accompanied by alternates, experts and advisers.
	The Science Board is an executive committee, which consists of the chairpersons of the scientific committees, technical committees, advisory
	panels of scientific programs, and a chairperson elected by the Science Board. At present, 4 scientific committees and 2 technical committees
	exist. In addition, several expert groups (sections, working groups, advisory panels, study groups, etc.) have been established as subsidiary
	bodies. Another executive committee is the Finance and Administration Committee. 567
Decision-making	On the basis of consensus. If consensus is not possible, Council decisions may be adopted by a three-quarter majority vote, except for the matters
	specified in Article VII (4). ⁵⁶⁸
Financial arrangements	The proposed budget for the fiscal year of 2012 is \$838,000. And it is proposed to set the 2012 fees at \$119,900 per Contracting Party. ⁵⁶⁹
Expenditures	See the Statement of the PICES financial position in the Report of the Finance and Administration Committee 2011. ⁵⁷⁰
Further information	http://www.pices.int/default.aspx
	http://www.fao.org/fishery/rfb/pices/en

Southeast Asian Fisheries Development Center (SEAFDEC)

Legal basis	Established by the Agreement Establishing the Southeast Asian Fisheries Development Center on 28 December 1967, and entered into force on
	the same date. The Agreement was amended on 13 January 1968 and 18 November 1994. 571
Policy instruments	SEAFDEC Program Framework, adopted in April 2009. ⁵⁷²

http://www.fao.org/fishery/rfb/pices/en

http://www.pices.int/contact/default.aspx

Convention, Art. VIII; http://www.pices.int/contact/staff.aspx; http://www.pices.int/contact/staff.aspx

Convention, Art. IV-VI; http://www.pices.int/about/organization structure 3.aspx

⁵⁶⁸ Convention, Art. VII (2) (3).

Report of the Finance and Administration Committee 2011, p. 6, available at http://www.pices.int/publications/annual_reports/Ann_Rpt_11/2011-FA.pdf

Report of the Finance and Administration Committee 2011, p. 11-21.

http://www.ecolex.org/ecolex/ledge/view/RecordDetails;document Agreement%20establishing%20the%20Southeast%20Asian%20Fisheries%20Development%20Center.html?DIDPFDSI?id=TRE-000587&index=treaties; http://www.fao.org/fishery/rfb/seafdec/en

http://www.fao.org/fishery/rfb/seafdec/en

	SEAFDEC Plan of Action on Sustainable Fisheries for Food Security for the Asian Region towards 2020, adopted 17 June 2011. 573
Cooperation	ASEAN-SEAFDEC Strategic Partnership (ASPP), formalized in November 2007 in Bangkok. The ASPP intends to enhance the technical
agreements/MoUs	cooperation that existed since 1998 under the regional ASEAN-SEAFDEC Fisheries Consultative Group Mechanism (FCG) framework. 574
	SEAFDEC has many MoUs, agreements and arrangements with research institutes, universities, FAO, the Ministry of Fisheries of Peru, etc. ⁵⁷⁵
Mandate/objective/scope	To develop and manage the fisheries potential of the region by rational utilization of the resources for providing food security and safety to the
	people and alleviating poverty through transfer of new technologies, research and information dissemination activities. 576
Geographic coverage	High seas, national waters, inland waters.
	Marine and inland waters of member countries in Southeast Asia and contiguous high sea areas. 577
Species/stocks coverage	All fishery resources. ⁵⁷⁸
Parties	Brunei Darussalam, Cambodia, Indonesia, Japan, Lao People's Dem. Republic, Malaysia, Myanmar, Philippines, Singapore, Thailand,
	Vietnam. ⁵⁷⁹
Secretariat	Located in Bangkok, Thailand.
	The Secretary-General coordinates the activities of the 4 technical departments and 3 coordination offices. ⁵⁸⁰
Institutional framework	The Council of Directors is the supreme organ of SEAFDEC and meets annually. Each member country is represented on the Council by one
	director. ⁵⁸¹
Decision-making	All matters before the Council are decided by majority voting, except for the Plan of Operation, the Working Programme and the manner of
	disposal, which are to be decided by unanimous voting. 582
Financial arrangements	The member countries provide SEAFDEC with an agreed amount of money, moveable assets and services. 583
	Information on the contribution from SEAFDEC member countries and other sources of funds is available in the annual reports. 584

⁵⁷³

http://www.seafdec.org/index.php/publications/finish/47-outputs-from-the-asean-seafdec-conference/176-resolution-and-plan-of-action-on-sustainable-

fisheries-for-food-security-for-the-asean-region-towards-2020

http://www.asspfisheries.net/

http://www.seafdec.or.th/partner/SEAFDEC_MOUs.pdf

http://www.seafdec.org/index.php/about

http://www.fao.org/fishery/rfb/seafdec/en

http://www.fao.org/fishery/rfb/seafdec/en

http://www.seafdec.org/about/

http://www.fao.org/fishery/rfb/seafdec/en; http://www.seafdec.org/index.php/about/staffs; http://www.seafdec.org/index.php/about/structure

Agreement, Art. 5-7.

⁵⁸² Agreement, Art. 7 (2) (3).

Agreement, Art. 11.

SEAFDEC Annual Report 2011, p. 73, available at http://www.seafdec.org/index.php/publications/finish/16-seafdec-annual-reports/701-annual-report-2011

Expenditures	2011 unaudited total revenues: 9,656,328 USD
_	2011 unaudited total expenditures: 8,719,544 USD ⁵⁸⁵
Further information	http://www.seafdec.org/
	http://www.fao.org/fishery/rfb/seafdec/en

Secretariat of the Pacific Community (SPC)

Legal basis	The South Pacific Commission was established under the Agreement establishing the South Pacific Commission (the Canberra Agreement),
	signed in Canberra, Australia, on 6 February 1947, entered into force on 29 July 1948, amended in 1952, 1954, 1964 and supplemented by
	Protocols of understanding in 1974 and 1976. The name, South Pacific Commission, was changed to the Pacific Community at the 50th
	anniversary conference in 1997 to reflect the organisation's Pacific-wide membership. ⁵⁸⁶
Policy instruments	Fisheries, Aquaculture and Marine Ecosystems (FAME) Division Strategic Plan 2010-2013. ⁵⁸⁷
Cooperation	MoU between SPC and the Secretariat of the Regional Environment Programme (SPREP) signed in June 2012, to facilitate the development of a
agreements/MoUs	regional strategy for disaster risk management and climate change by 2015. 588
Mandate/objective/scope	Main objective of SPC: To encourage and strengthen international cooperation in promoting the economic and social welfare and advancement
	of the peoples of the South Pacific region.
	Vision of SPC: A secure and prosperous Pacific Community, whose people is healthy and manages their resources in an economically,
	environmentally and socially sustainable way. ⁵⁸⁹
	Goal of FAME Division: The marine resources of the Pacific Islands region are sustainably managed for economic growth, food security and
	Environmental conservation.
	Goal of the Oceanic Fisheries Programme: fisheries exploiting the region's resources of tuna, billfish and related species are managed for
	economic and ecological sustainability using the best available scientific information.
	Goal of the Coastal Fisheries Programme: coastal fisheries, near shore fisheries and aquaculture in Pacific Island countries and territories are
	managed and developed sustainably. 590
Geographic coverage	High seas, national waters.
	The territorial scope of the Commission comprises:

⁵

SEAFDEC Annual Report 2011, p. 72, available at http://www.seafdec.org/index.php/publications/finish/16-seafdec-annual-reports/701-annual-report-2011

http://www.spc.int/en/about-spc/history/341-history-.html;

http://www.spc.int/fame/doc/corporate_docs/FAME_StrategicPlan.pdf

http://www.sprep.org/climate-change/sprep-and-spc-to-work-together-for-a-pacific-resilient-to-disasters-and-climate-change

http://www.fao.org/fishery/rfb/spc/en

FAME Division Strategic Plan 2010-2013, p. 15-17, available at http://www.spc.int/fame/doc/corporate docs/FAME StrategicPlan.pdf

	(a) all those territories in the Pacific Ocean which are administered by the participating Government and which are wholly or in part south of the
	Equator and east of and including the Australian Territory of Papua and the Trust Territory of New Guinea; and Guam and the Trust Territory of
	the Pacific Islands; and
	(b) all the territory of any State, the Government of which accedes to this Agreement pursuant to the provisions of Article XXI, paragraph 66. ⁵⁹¹
Species/stocks coverage	Reef, coastal and oceanic fishery resources including tuna species.
	The SPC's activities are not restricted to fisheries and also cover agriculture and plant protection, climate change, forestry, biosecurity and trade,
	genetic resources, human development, education, health information and cultural changes. ⁵⁹²
Parties	SPC programmes benefit 22 Pacific Island countries and territories: American Samoa, Cook Islands, Fed. States of Micronesia, Fiji, French
	Polynesia, Guam, Kiribati, Marshall Islands, Nauru, New Caledonia, Niue, Northern Mariana Is., Palau, Papua New Guinea, Pitcairn Islands,
	Samoa, Solomon Islands, Tokelau, Tonga, Tuvalu, United Kingdom, Vanuatu, and Wallis and Futuna.
	The 26 members of the Pacific Community include the above island countries and territories, plus the four remaining founding countries:
	Australia, France, New Zealand, and United States of America. 593
Secretariat	Located in Noumea, New Caledonia. 594
	The staffs consists of a director-general and 2 deputy directors-general, as well as staff at 6 technical divisions and other (programme, facility,
	working group, operation and management, etc.). This staff is located at the headquarter in Noumea and partly at Suva. Regional offices are
	located in Pohnpei, Federated States of Micronesia and in Honiara, Solomon Islands.
	The Fisheries, Aquaculture and Marine Ecosystems (FAME) Division is located in Noumea. It has 2 programmes, Coastal Fisheries (CFP) and
	Oceanic Fisheries (OFP), and is host to the Coral Reef Initiatives for the Pacific (CRISP) programme. ⁵⁹⁵
	In the last quarter of 2011 the FAME division had 86 staff: 7 at the director's office, 58 at OFP and 21 at CFP.
Institutional framework	The Conference of the Pacific Community, which is held every two years, is the governing body of SPC.
	The Committee of Representatives of Governments and Administrations (CRGA) meet annually, and in the years that the conference does not
	meet, is empowered to make decisions on the governance of SPC.
	The Secretariat is a consultative and advisory body to the participating governments in matters affecting the economic and social development of
	the countries and territories of the Pacific Islands, and the welfare and advancement of their peoples. All members are represented on the
	governing body, the Committee of Representatives of Governments and Administrations (CRGA), which meets annually, and the South Pacific
	Conference which meets every 2 years.
Decision-making	See Canberra Agreement, Art. V (majority voting, depending on the matter to be decided), but in practice usually by consensus. ⁵⁹⁶
Financial arrangements	The total revised budget for the FAME division for 2011 was 13,016,300 CFP units (equivalent to approximately USD 14.5 million

Canberra Agreement, Art. II (2). http://www.fao.org/fishery/rfb/spc/en http://www.spc.int/en/about-spc/members.html

⁵⁹⁴

http://www.spc.int/en/contact-us.html
http://www.spc.int/en/about-spc/structure.html; http://www.spc.int/fame/
http://www.spc.int/en/about-spc/history/341-history-.html 595

	at current exchange rates). The breakdown between the two programmes and the Director's office is: 2,258,200 (director); 7,220,400 (OFP); and 3,551,800 (CFP). ⁵⁹⁷
	The overall budget of the OFP in 2010 was approximately XPF 650 million (USD 7 million), with funding contributions from the SPC core budget (made up of the assessed contributions of SPC members), programme funding (made up of additional multi-year commitments made by the Governments of Australia, France and New Zealand) and by a range of projects. ⁵⁹⁸
Expenditures	Information not available.
Further information	http://www.spc.int/
	http://www.spc.int/fame/en/home-pages/fame
	http://www.fao.org/fishery/rfb/spc/en

South Pacific Regional Fisheries Management Organisation (SPRFMO)

Legal basis	Established by the Convention on the Conservation and Management of High Seas Fishery Resources in the South Pacific Ocean, open for signature at Wellington on 1 February 2010, entered into force on 24 August 2012. 599
Policy instruments	n/a
Cooperation	n/a
agreements/MoUs	
Mandate/objective/scope	The objective is, through the application of the precautionary approach and an ecosystem approach to fisheries management, to ensure the long-term conservation and sustainable use of fishery resources and, in so doing, to safeguard the marine ecosystems in which these resources occur. 600
Geographic coverage	1 The waters of the Pacific Ocean beyond areas of national jurisdiction in accordance with international law: (a) east of a line extending south along the 120° meridian of east longitude from the outer limit of the national jurisdiction of Australia off the south coast of Western Australia to the intersection with the 55° parallel of south latitude; then due east along the 55° parallel of south latitude to the intersection with the 150° meridian of east longitude to the intersection with the 60° parallel of south latitude; (b) north of a line extending east along the 60° parallel of south latitude from the 150° meridian of east longitude to the intersection with the 670 l6° meridian of west longitude;

SPC FAME Division, Annual Report 2011, p. 6, available at http://www.spc.int/OceanFish/en/about-ofp/the-oceanic-fisheries-programme
http://www.southpacificrfmo.org/status-of-the-convention/
Convention, Art. 2, available at http://www.southpacificrfmo.org/about-the-sprfmo/

	with 10° parallel of north latitude, then west along the 10° parallel of north latitude to its intersection with the outer limits of the national jurisdiction of the Marshall Islands, and then generally south and around the outer limits of the national jurisdictions of Pacific States and
	jurisdiction of the Marshall Islands, and then generally south and around the outer limits of the national jurisdictions of Pacific States and territories, New Zealand and Australia until it connects to the commencement of the line described in paragraph (a) above.
	2 The Convention shall also apply to waters of the Pacific Ocean beyond areas of national jurisdiction bounded by the 10° parallel of north latitude and the 20° parallel of south latitude and by the 135° meridian of east longitude and the 150° meridian of west longitude.
Species/stocks coverage	Fishery resources, meaning all fish within the Convention Area, including: molluscs; crustaceans; and other living marine resources as may be
	decided by the Commission; but excluding: (i) sedentary species in so far as they are subject to the national jurisdiction of coastal States pursuant to Article 77 paragraph 4 of the 1982 Convention;
	(ii) highly migratory species listed in Annex I of the 1982 Convention;
	(iii) anadromous and catadromous species; and
	(iv) marine mammals, marine reptiles and sea birds. ⁶⁰²
Parties	Australia, Belize, Republic of Chile, Cook Islands, Republic of Cuba, European Union, Kingdom of Denmark in respect of the Faroe Islands, Republic of Korea, New Zealand, Russian Federation, and Chinese Taipei. 603
Secretariat	The International Consultations on the Establishment of the SPRFMO have established an Interim Secretariat, which is located in Wellington, New Zealand. At present it consists of an Executive Secretary and a Data Manager. 604
Institutional framework	Each Contracting Party is a member of the Commission, which will meet annually. 605
ļ.	The first meeting of the Commission will take place from 28 January to 1 February 2013. 606
İ	
	Subsidiary bodies: the Scientific Committee, the Compliance and Technical Committee, the Eastern Sub-regional Management Committee, the
	Western Sub-regional Management Committee, the Committee, the Eastern Sub-regional Management Committee, the by the Commission taking into account cost implications. 607

Convention, Art. 5.

Convention, Art. 1(f).

http://www.southpacificrfmo.org/; http://www.southpacificrfmo.org/status-of-the-convention/http://www.southpacificrfmo.org/new-meetingpage-Contacts/

⁶⁰⁵

Convention, Art. 7(1) (3). http://www.southpacificrfmo.org/meetings/Convention, Art. 6(2), Art. 9(1).

	Except where this Convention expressly provides that a decision shall be taken by consensus, if the Chairperson considers that all efforts to reach a decision by consensus have been exhausted: (a) decisions of the Commission on questions of procedure shall be taken by a majority of the members of the Commission casting affirmative or negative votes; and (b) decisions on questions of substance shall be taken by a three-fourths majority of the members of the Commission casting affirmative or negative votes.
Financial arrangements	A budget to fund the Commission and its subsidiary bodies will be adopted at the Commission's first meeting.
	Each member of the Commission shall contribute to the budget. The amount of the annual contributions due from each member of the
	Commission shall be a combination of a variable fee based on its total catch of such fishery resources as may be specified by the Commission
	and a basic fee and shall take account of its economic status. ⁶⁰⁹
Expenditures	The Secretariat to be established shall be cost effective. The setting up and the functioning of the Secretariat shall, where appropriate, take into
_	account the capacity of existing regional institutions to perform certain technical secretariat functions and more specifically the availability of
	services under contractual arrangement. 610
Further information	http://www.southpacificrfmo.org/

Western and Central Pacific Fisheries Commission (WCPFC)

Legal basis	The WCPFC was established by the Convention for the Conservation and Management of Highly Migratory Fish Stocks in the Western and
	Central Pacific Ocean (WCPF Convention) open for signature as from 5 September 2000 and entered into force on 19 June 2004.
Policy instruments	WCPFC Strategic Research Plan of the Scientific Committee 2012-2016 ⁶¹¹
Cooperation	The WCPFC has concluded a number of Memoranda of Understanding with the:
agreements/MoUs	-Inter-American Tropical Tuna Commission (IATTC);
	-Commission for the Conservation of Southern Bluefin Tuna (CCSBT);
	-Indian Ocean Tuna Commission (IOTC);
	-Commission for the Conservation of Antarctic Marine Living Resources (CCAMLR);
	-Pacific Islands Forum Fisheries Agency (FFA);
	-Secretariat of the Pacific Community in respect of the Oceanic Fisheries Programme (SPC-OFP);
	-International Scientific Committee for Tuna and Tuna-like Species in the North Pacific Ocean (ISC);
	-Secretariat for the Pacific Regional Environment Programme (SPREP);
	-Agreement for the Conservation of Albatross and Petrels (ACAP);

Convention, Art. 16.

Convention, Art. 15(1) (2).
Convention, Art. 14(5).
http://www.wcpfc.int/node/600; http://www.wcpfc.int/node/600; http://www.wcpfc.int/node/600; http://www.wcpfc.int/node/600; http://www.wcpfc.int/node/600; http://www.wcpfc.int/node/600; http://www.wcpfc.int/relations-with-other-organisations

	-North Pacific Fish Commission (NPAFC). ⁶¹²
Mandate/objective/scope	To ensure, through effective management, the long-term conservation and sustainable use of highly migratory fish stocks in the western and
	central Pacific Ocean. 613
Geographic coverage	High seas, national waters.
	The Convention Area is defined in article 3 of the Convention and comprises all waters of the Pacific Ocean bounded to the south and to the east by a line drawn from the south coast of Australia due south along the 141° meridian of east longitude to its intersection with the 55° parallel of south latitude; thence due east along the 55° parallel of south latitude to its intersection with the 150° meridian of east longitude; thence due south along the 150° meridian of east longitude to its intersection with the 60° parallel of south latitude; thence due east along the 60° parallel of south latitude to its intersection with the 130° meridian of west longitude; thence due north along the 130° meridian of west longitude to its intersection with the 150° meridian of west longitude; thence due north along the 150° meridian of west longitude.
	Although the western boundary notionally extends to the east Asian seaboard, it is understood that the Convention Area does not include the South China Sea. In the east, the Convention Area adjoins, or overlaps, the area of competence of the Inter-American Tropical Tuna Commission. The southern boundary extends to 60 degrees south and the northern boundary extends to Alaska and the Bering Sea. 615
Species/stocks coverage	All stocks of highly migratory fish within the Convention Area except sauries. ⁶¹⁶
Parties	Members: Australia, China, Canada, Cook Islands, European Union, Federated States of Micronesia, Fiji, France, Japan, Kiribati, Republic of Korea, Republic of Marshall Islands, Nauru, New Zealand, Niue, Palau, Papua New Guinea, Philippines, Samoa, Solomon Islands, Chinese Taipei, Tonga, Tuvalu, United States of America, Vanuatu.
	Participating Territories: American Samoa, Commonwealth of the Northern Mariana Islands, French Polynesia, Guam, New Caledonia,
	Tokelau, Wallis and Futuna.
	Cooperating Non-member(s): Belize, Democratic People's Republic of Korea, Ecuador, El Salvador, Indonesia, Mexico, Senegal, St Kitts and
	Nevis, Panama, Thailand, and Vietnam. 617
Secretariat	Located on Kolonia, Federated States of Micronesia. 618
	The permanent Secretariat consists of an Executive Director, who also serves as the chief administrative officer of the Commission, and such
	other staff as the Commission may require. 619

Question 2 at http://www.wcpfc.int/frequently-asked-questions-and-brochures
Convention, Art. 2.

http://www.wcpfc.int/key-documents/convention-text; Convention, Art. 3(1).

Question 4 at http://www.wcpfc.int/frequently-asked-questions-and-brochures

Convention, Art. 3(3).

http://www.wcpfc.int/about-wcpfc; Status of the Convention, as at 7 November 2009, available at http://www.wcpfc.int/doc/wcpfc2-2005-07-rev2/statusconvention-34k

http://www.wcpfc.int/contact

Institutional framework	The governing body of the Convention is the Commission for the Conservation and Management of Highly Migratory Fish Stocks in the Western
	and Central Pacific Ocean. The Commission holds an annual meeting.
	The Commission is comprised of representatives from members, cooperating non-members and participating territories (collectively, CCMs).
	The Commission supports three subsidiary bodies; the Scientific Committee, the Technical and Compliance Committee, and the Northern
	Committee, that each meet once during each year. The meetings of the subsidiary bodies are followed by a full session of the Commission. The
	work of the Commission is assisted by a Finance and Administration Committee. 620
Decision-making	Decisions taken by the Commission are generally done by consensus. In cases where decisions have to be taken by vote, usually on substantive
	matters, a "two-chamber system" applies. The FFA members of the Commission comprise one chamber, while the non-FFA members form the
	other chamber. Decisions are taken by a three-fourths majority of those present and voting in each chamber and no proposal can be defeated by
	two or fewer votes in either chamber. 621
Financial arrangements	WCPFC is financed by annual dues from member countries, based on the following formula:
	-Base fee: all members pay the same base fee which accounts for 10% of the approved annual budget;
	-National wealth: comprises 20% of the budget and is based on the country's Gross Domestic Product, taking into account a member's ability to
	pay;
	-Variable fee: based on the total catch taken within the exclusive economic zone of each member, and beyond areas of national jurisdiction by
	flagged vessels. A discount factor is applied to catch taken by developing States or territories in their own exclusive economic zone or by vessels
	flying its flag. 622
Expenditures	See the auditor's report of 2010. 623
Further information	http://www.wcpfc.int/
	http://www.fao.org/fishery/rfb/wcpfc/en

c10

Convention, Art. 15(1)(3); http://www.fao.org/fishery/rfb/wcpfc/en

⁶²⁰ http://www.wcpfc.int/about-wcpfc; http://www.fao.org/fishery/rfb/wcpfc/en

Question 5 at http://www.wcpfc.int/frequently-asked-questions-and-brochures; WCPFC Rules of Procedure, as adopted at the Inaugural Session 9-10 December 2004, Rule 22, available at: http://www.wcpfc.int/frequently-asked-questions-and-brochures; WCPFC Rules of Procedure, as adopted at the Inaugural Session 9-10 December 2004, Rule 22, available at: http://www.wcpfc.int/doc/commission-01/rules-procedure

Question 7 at http://www.wcpfc.int/frequently-asked-questions-and-brochures; WCPFC Financial Regulations, update April 2012, Regulation 5.2, available at http://www.wcpfc.int/node/595

http://www.wcpfc.int/doc/wcpfc8-2011-fac5-04/auditors-report-2010-and-general-account-fund-financial-statement-2010

II.5 Trans-ocean and global

Commission for the Conservation of Antarctic Marine Living Resources (CCAMLR)

Legal basis	The Convention on the Conservation of Antarctic Marine Living Resources (CCAMLR) entered into force on 7 April 1982, as part of the Antarctic Treaty System (ATS), in pursuance of the provisions of Article IX of the Treaty.
	The Antarctic Treaty Consultative Meeting (ATCM) convened the Conference on the Conservation of Antarctic Marine Living Resources. That
	Conference resulted in the negotiation of the CAMLR Convention. The Convention forms an integral part of the Antarctic Treaty System. Provisions in the CAMLR Convention bind Contracting Parties to a range of obligations in the Antarctic Treaty. 625
Policy instruments	CCAMLR Secretariat Strategic Plan 2012-2014. ⁶²⁶
Cooperation agreements/MoUs	Cooperative arrangements have been established, but information is not available which of these are underpinned by written agreements and/or MoUs. 627
Mandate/objective/scope	The conservation of Antarctic marine living resources, including rational use. 628
Geographic coverage	High seas and national waters. The CCAMLR Convention area is located in the Southern Ocean, namely the area south of 60° South latitude and to the Antarctic marine living resources of the area between that latitude and the Antarctic Convergence which form part of the Antarctic marine ecosystem. Technical description of the Convention area: all waters bounded by the Antarctic Continent to the south, and to the north by a line starting at 50°S 50°W; thence due east to 30°E longitude; thence due north to 45°S latitude; thence due east to 80°E longitude; thence due south to 55°S latitude; thence due east to 150°E longitude; thence due south to 60°S latitude; thence due east to 50°W longitude; thence due north to the starting point.
Species/stocks coverage	Antarctic marine living resources, which are the populations of fin fish, molluscs, crustaceans and all other species of living organisms, including birds, found south of the Antarctic Convergence. Excluded are whales and seals, which are the subject of other conventions - namely, the 1946 International Convention for the Regulation of Whaling and the 1972 Convention for the Conservation of Antarctic Seals. 630
Parties	Members: Argentina, Australia, Belgium, Brazil, Chile, China, European Union, France, Germany, India, Italy, Japan, Namibia, New Zealand, Norway, Poland, Republic of Korea, Russian Federation, South Africa, Spain, Sweden, Ukraine, United Kingdom, United States of America,

-

http://www.ccamlr.org/en/organisation/about-ccamlr

http://www.ccamlr.org/en/organisation/relationship-antarctic-treaty-system; http://www.ccamlr.org/en/organisation/relationship-antarctic-treaty-system

http://www.ccamlr.org/en/document/organisation/ccamlr-secretariat-strategic-plan-2012-2014

http://www.ccamlr.org/en/organisation/cooperation-others

Convention, Art. 2(1)(2), available at http://www.ccamlr.org/en/organisation/camlr-convention-text

Convention, Art. 1(1)(4), available at http://www.fao.org/fishery/rfb/ccamlr/en; http://www.ccamlr.org/en/organisation/convention-area-technical-description

Convention, Art. 1(2) and Art. VI, available at http://www.ccamlr.org/en/organisation/camlr-convention-text

	Uruguay.
	States parties to the Convention but not members of the Commission: Bulgaria, Canada, Cook Islands, Finland, Greece, Mauritius,
	Netherlands, Pakistan, Peru, and Vanuatu. 631
Secretariat	Located in North Hobart, Tasmania, Australia. 632 The staffs consist of about 27 people. 633
Institutional framework	The Commission meets annually to, among other matters, adopt conservation measures and other decisions which apply to harvesting activities
	within the Convention Area. The Commission is also responsible for the financial affairs and administration of the organisation.
	The Scientific Committee meets annually immediately prior to the Commission. To facilitate its operation, the Scientific Committee has
	established 4 working groups and 1 specialist subgroup.
	Other subsidiary bodies are the Standing Committee on Implementation and Compliance (SCIC) and the Standing Committee on Administration
	and Finance (SCAF). ⁶³⁴
Decision-making	Decisions of the Commission on matters of substance are to be taken by consensus. The question of whether a matter is one of substance is
	treated as a matter of substance. Decisions on other matters are to be taken by a simple majority of the Members of the Commission present and
	voting. 635
Financial arrangements	Each Member of the Commission contributes to the budget. Until the expiration of 5 years after the entry into force of the Convention, the
9	contribution of each Member of the Commission was equal. Thereafter the contribution was determined in accordance with two criteria: the
	amount harvested and an equal sharing among all Members of the Commission. The Commission determines by consensus the proportion in
	which these two criteria apply. A Member of the Commission that fails to pay its contributions for two consecutive years does not, during the
	period of its default, have the right to participate in the taking of decisions in the Commission. 636
	period of its default, have the right to participate in the dataing of decisions in the Commission.
	Total income 2011: AUD 4,716,120 ⁶³⁷
Expenditures	Total expenditure 2011: AUD 4,559,444 ⁶³⁸
Further information	http://www.ccamlr.org/

http://www.ccamlr.org/en/organisation/membership; http://www.fao.org/fishery/rfb/ccamlr/en

http://www.ccamlr.org/en/document/organisation/status-convention;

http://www.fao.org/fishery/rfb/ccan

http://www.ccamlr.org/

http://www.ccamlr.org/en/organisation/staff-list; http://www.ccamlr.org/en/organisation/structure

http://www.ccamlr.org/en/science/scientific-committee; http://www.ccamlr.org/en/organisation/camlr-convention

Convention, Art. XII (1)(2), available at http://www.ccamlr.org/en/organisation/camlr-convention-text

Convention, Art. XIX(3)(6), available at http://www.ccamlr.org/en/organisation/camlr-convention-text

Report of the 30th Meeting of the Commission, 24 October-4 November 2011, p. 122, Appendix II, Revised budget for the year ended 2011, downloadable from http://www.ccamlr.org/en/meetings/26 (choose CCAMLR-XXX).

Report of the 30th Meeting of the Commission, 24 October-4 November 2011, p. 122, Appendix II, Revised budget for the year ended 2011, downloadable from http://www.ccamlr.org/en/meetings/26 (choose CCAMLR-XXX).

http://www.fao.org/fishery/rfb/ccamlr/en

Commission for the Conservation of Southern Bluefin Tuna (CCSBT)

Legal basis	On 20 May 1994 the then existing voluntary management arrangement between Australia, Japan and New Zealand was formalised when the Convention for the Conservation of Southern Bluefin Tuna, which had been signed by the three countries in May 1993, came into force. The
	Convention created the Commission for the Conservation of Southern Bluefin Tuna (CCSBT). 639
Policy instruments	-CCSBT Strategic Plan for the Commission for the Conservation of Southern Bluefin Tuna, August 2011. 640
	-CCSBT Compliance Plan, including a Three-Year Action Plan (2012-2014). ⁶⁴¹
Cooperation	MoU between CCSBT and the Western and Central Pacific Fisheries Commission (WCPFC). 642
agreements/MoUs	
Mandate/objective/scope	To ensure, through appropriate management, the conservation and optimum utilisation of southern Bluefin tuna. ⁶⁴³
Geographic coverage	High seas, national waters.
	The Convention does not define its area of competence. It applies to southern Bluefin tuna in all oceans, including the spawning ground south of
	Java, Indonesia. Where the CCSBT overlaps with other RFMOs, the CCSBT has had agreements or Memorandum of Understanding with these
	RFMOs which clarify that the CCSBT has primary competence for the management of SBT. 644
	Both the International Commission for the Conservation of Atlantic Tunas (ICCAT) and the Indian Ocean Tuna Commission (IOTC) have
	formally recognised that the CCSBT has competence to manage SBT.
	The CCSBT has been unable to agree on arrangements with the Commission for the Conservation of Antarctic Marine Living Resources
	(CCAMLR) concerning SBT fishing in CCAMLR's convention area. 645
Species/stocks coverage	Southern Bluefin tuna. 646
Parties	Members of the Extended Commission: Australia, the Fishing Entity of Taiwan, Indonesia, Japan, Republic of Korea and New Zealand.
	Cooperating Non-Members: the Philippines, South Africa and the European Union. 647
Secretariat	Located in Canberra, Australia. 648

http://www.ccsbt.org/site/origins_of_the_convention.php

http://www.ccsbt.org/userfiles/file/docs_english/operational_resolutions/CCSBT_Strategic_Plan.pdf

http://www.ccsbt.org/userfiles/file/docs_english/operational_resolutions/CCSBT_Compliance_Plan.pdf

http://www.wcpfc.int/doc/wcpfc-ccsbt-memorandum-understanding

http://www.ccsbt.org/site/; Convention, Art. 3, available at http://www.ccsbt.org/userfiles/file/docs_english/basic_documents/convention.pdf

http://www.fao.org/fishery/rfb/ccsbt/en; Report of the Performance Review Working Group, July 2008, p. 15, available at

http://www.ccsbt.org/userfiles/file/docs_english/meetings/meeting_reports/ccsbt_15/report_of_PRWG.pdf

Report of the Performance Review Working Group, July 2008, p. 83.

Convention, Art. 1, available at http://www.ccsbt.org/userfiles/file/docs english/basic documents/convention.pdf

http://www.ccsbt.org/site/

http://www.ccsbt.org/site/origins of the convention.php

	3 full-time staff, 3 part-time staff. ⁶⁴⁹ A full-time compliance officer will be appointed in 2012. ⁶⁵⁰
Institutional framework	Party shall be represented on the Commission by not more than 3 delegates who may be accompanied by experts and advisers. The Commission
	shall hold an annual meeting before 1 August each year.
	The Commission has created an Extended Commission, which provides for the participation of the Fishing Entity of Taiwan Province of China.
	The Extended Commission makes recommendations to the Commission for decision.
	The Scientific Committee has been established as an advisory body to the Commission. 651 Other subsidiary bodies are:
	-the Ecologically Related Species Working Group
	-the Finance and Administration Committee
	-the Compliance Committee, which meets annually immediately prior to the annual meeting of the Extended Commission. 652
Decision-making	Each Party shall have one vote in the Commission. Decisions of the Commission shall be taken by a unanimous vote of the Parties present at the
	Commission meeting. 653
Financial arrangements	The contributions to the annual budget from each Party are calculated on the following basis:
	(a) 30% of the budget shall be divided equally among all the Parties; and
	(b) 70% of the budget shall be divided in proportion to the nominal catches of southern Bluefin tuna among all the Parties. 654
	The CCSBT's arrangements do not require cooperating non-members to make a financial contribution which is often a barrier to participation by
	developing states in RFMOs. ⁶⁵⁵
Expenditures	Revised General Budget 2011: AUD \$1,800,886. 656
Further information	http://www.ccsbt.org/site/
	http://www.fao.org/fishery/rfb/ccsbt/en
	http://www.ccsbt.org/userfiles/file/docs_english/meetings/meeting_reports/ccsbt_15/report_of_PRWG.pdf

Latin American Organization for Fisheries Development (OLDEPESCA)

Legal basis The Constitutional Agreement of the Latin American Organization for Fisheries Development - OLDEPESCA - was signed on 29 October 1982,
--

Report of the Performance Review Working Group, July 2008, p. 17. http://www.ccsbt.org/site/recent_news.php

Convention, Art. 11(2).

Convention, Art. 6, Art. 9.

http://www.fao.org/fishery/rfb/ccsbt/en

Convention, Art. 7.

Report of the Performance Review Working Group, July 2008, p. 81.

Report of the 18th Annual Meeting of the Commission, 10-13 October http://www.ccsbt.org/userfiles/file/docs english/meetings/meeting reports/ccsbt 18/report of CCSBT18.pdf 2011, Annex I, available

	and entered into force on 2 November 1984, date on which its first conference of ministers was also held. ⁶⁵⁷
Policy instruments	Estrategias para el desarrollo de la acuicultura marina en la region. 658
Cooperation	-MoU between OLDEPESCA and the Intern-American Convention for the Protection and Conservation of Sea Turtles (IAC), signed on 19
agreements/MoUs	November 2004. 659
	-MoU between OLDEPESCA and the Secretariat for the Agreement on the Conservation of Albatrosses and Petrels (ACAP Secretariat) signed on 4 September 2009. 660
Mandate/objective/scope	To meet Latin American food requirements adequately, making use of Latin American fishery resource potential for the benefit of Latin
	American peoples, by concerted action in promoting the constant development of the countries and the permanent strengthening of regional
	cooperation in this sector. ⁶⁶¹
Geographic coverage	National waters, inland waters. 662
Species/stocks coverage	All sea and freshwater fishery resources. 663
Parties	Belize, Bolivia, Costa Rica, Cuba, Ecuador, El Salvador, Guyana, Honduras, Mexico, Nicaragua, Peru, Venezuela. 664
Secretariat	Located in Lima, Peru. 665
Institutional framework	The Conference of Ministers holds one annual meeting and expresses its will through Resolutions.
	The Governing Board is the technical body of OLDEPESCA, and its main task is to make recommendations to the Conference of Ministers.
	The Executive Management Board is the technical and administrative body of OLDEPESCA and is headed by an Executive Director. 666
Decision-making	The Resolutions by the Conference of Ministers are to be adopted by a majority of no less than two thirds of the Member Countries present in the
	cases set out in subparagraphs (a), (c), (f), (j), (m) of Article 11. In other cases Resolutions are to be adopted by a majority of no less than one

http://www.oldepesca.com/convenio;
http://eelink.net/~asilwildlife/OLDEPESCA.html

 $\underline{http://www.oldepesca.com/userfiles/file/Estrategias\%20para\%20el\%20desarrollo\%20de\%20la\%20Acuicultura\%20Marina\%20en\%20la\%20Regi\%C3\%B3}\\ \underline{n.pdf}$

http://www.iacseaturtle.org/eng-docs/MOU-OLDEPESCA.pdf

http://www.acap.aq/resolutions

http://www.oldepesca.com/node/6

http://www.oldepesca.com/convenio; http://eelink.net/~asilwildlife/OLDEPESCA.html

Agreement, Art. 4, available at http://eelink.net/~asilwildlife/OLDEPESCA.html

http://www.oldepesca.com/node/49

http://www.oldepesca.com/node/7

http://www.oldepesca.com/node/5; Agreement, Art. 9, Art. 12, Art. 15, available at http://www.eisil.org/index.php?sid=504212890&id=1826&t=link_details&cat=862

	half plus one of the Member Countries present.
	The Resolutions by the Governing Board are to be adopted by a majority of no less than one half plus one of the Members present. 667
Financial arrangements	The financial assets of OLDEPESCA consist of the initial contribution and annual dues of its Members and all the property and rights it may
	acquire whether by purchase or by gift. The contribution of its Members are to be in accordance with the scheme of the Latin American
	Economic System as determined by the Conference of Ministers and may be changed in accordance with its needs. OLDEPESCA seeks
	additional sources of funds to finance its operation. ⁶⁶⁸
Expenditures	The operations of OLDEPESCA shall be financed through annual contributions made by the Member Countries. 669
Further information	http://www.oldepesca.com
	http://www.fao.org/fishery/rfb/oldepesca/en

Central America Fisheries and Aquaculture Organization (OSPESCA)

Legal basis	Acta de San Salvador - Formalización de la Organización del Sector Pesquero y Acuícola del Istmo Centroamericano, signed on 18 December
	1995 in El Salvador, San Salvador. ⁶⁷⁰
Policy instruments	-Fisheries and Aquaculture Integration Policy for the Central American Isthmus.
	-The Central American Regional Fisheries Governance Model. ⁶⁷¹
Cooperation	About 15 Memoranda of Understanding with organizations such as WWF and Asociacón Mar Viva. A full list is available at:
agreements/MoUs	http://www.sica.int/busqueda/busqueda basica.aspx?idCat=25&idMod=3&IdEnt=47&Pag=1
	Some examples:
	-Belize Declaration on CRFM-OSPESCA Cooperation for Sustainable Development of Fisheries and Aquaculture Resources, 3-4 September 2012. 672
	-Memorandum of Understanding between the Central America Fisheries and Aquaculture Organization (OSPESCA) and The Caribbean
	Regional Fisheries Mechanism (CRFM), 4 September 2012. ⁶⁷³
	-Memorandum of Understanding between OSPESCA and el Centro de Agua para el Trópico Húmedo (CATHALAC). 674
Mandate/objective/scope	Mission: To encourage the development and the coordinated management of the regional activities of fisheries and aquaculture, helping to

Agreement, Art. 14 and Art. 19, available at http://eelink.net/~asilwildlife/OLDEPESCA.html

Agreement, Art. 27.

Agreement, Art. 26, Art. 27.

ftp://ftp.fao.org/FI/DOCUMENT/OSPESCA/legal/acta_de_san_salvador.pdf

http://www.fao.org/fishery/rfb/ospesca/en

http://www.caricom-fisheries.com/LinkClick.aspx?fileticket=alpXMfxnSf4%3D&tabid=37 ftp://ftp.fao.org/FI/DOCUMENT/OSPESCA/legal/crfm_ospesca_memorandum_en.pdf

http://www.cathalac.org/en/news-room/cathalac-news/lastest-news/497-cathalac-and-sica-ospesca-sign-memorandum-in-support

	strengthen the Central American integration process.
	Objective: To coordinate the design, implementation and monitoring of policies, strategies and projects linked to the regional policy framework
	that will lead to the sustainable development of fishery and aquaculture activities. ⁶⁷⁵
Geographic coverage	Inland waters and maritime zones of Member States, as well as any fishing vessel flying a Central American country flag. 676
Species/stocks coverage	Marine capture, inland capture and aquaculture fish stocks of Member States. ⁶⁷⁷
Parties	Members: Belize, Costa Rica, El Salvador, Guatemala, Honduras, Nicaragua, Panama.
	Associated State: Dominican Republic. 678
Secretariat	OSPESCA is a part of the SICA General Secretariat and has a Regional Unit within the Secretariat for the purpose of coordinating common
	regional fisheries and aquaculture issues. ⁶⁷⁹
Institutional framework	The Member State Ministers of Fisheries and Aquaculture comprise the highest level of decision-making.
	The executive level, with responsibility for the planning, implementation and monitoring of programs is comprised of a Committee of Deputy
	Ministers. Subsidiary bodies include:
	-Commission of Directors of Fisheries and Aquaculture (the scientific and technical body);
	-Working group comprised of the Fisheries Directors' assistants;
	-Working group comprised of Fisheries Administrations' legal advisers;
	-Regional Working Groups.
	The execution of regional projects is a joint exercise between OSPESCA and the International Regional Organization for Agricultural Health
	(OIRSA) as the latter body has administrative facilities in all OSPESCA member States. ⁶⁸⁰
Decision-making	Information not available.
Financial arrangements	Information not available.
Expenditures	Information not available.
Further information	http://www.sica.int/ospesca/
	http://www.fao.org/fishery/rfb/ospesca/en

-

http://www.fao.org/fishery/rfb/ospesca/en

http://www.fao.org/fishery/rfb/ospesca/en

http://www.fao.org/fishery/rfb/ospesca/en

http://www.sica.int/miembros/miembros.aspx?IdEnt=47

http://www.fao.org/fishery/rfb/ospesca/en

http://www.fao.org/fishery/rfb/ospesca/en

