







22 January 2015 Original: English

Second MED POL Focal Points Meeting on NAP Update

Barcelona, 18-19 December 2014

Report of the Meeting

For environmental and economic reasons, this document is printed in a limited number. Delegates are kindly requested to bring their copies to meetings and not to request additional copies.

Table of contents

Report of the meeting

Annex I List of participants

Annex II Agenda of the meeting

Annex III Conclusions and recommendations

Annex IV Complete Guidelines for Updating National Action Plans

Report of the Meeting

Introduction

The meeting of the MED POL Focal Points was held on 18 - 19 December 2014 in Barcelona at the premises of the Union for the Mediterranean (UfM).

The main objective of the meeting was to review the four technical annexes to the *Guidelines for Updating National Action Plans* (namely annexes on: a) criteria for hot spots and sensitive areas assessment; b) national budget of pollutants; c) indicators to assess the implementation of the Land-Based Sources, Dumping and Hazardous Waste Protocols, as well as LBS Regional Plans and NAPs; and d) cost-effectiveness/ cost-benefit analysis in selecting programmes of measures) and to provide strong impetus for the NAP update process at country level.

Participation

The meeting was attended by the following contracting parties: Albania, Bosnia and Herzegovina, Croatia, Cyprus, Egypt, France, Greece, Israel, Italy, Lebanon, Libya, Malta, Montenegro, Morocco, Slovenia, Spain, Tunisia and Turkey, as well as by Plan Bleu, SCP/RAC and UfM as observers. The UNEP/MAP Secretariat was represented by the Coordinating Unit through the MED POL Programme. A number of MED POL consultants also took part in the meeting.

The full list of participants is attached as Annex I to the present report.

Agenda item 1. Opening of the meeting

As the host country, Spain welcomed the meeting pointing out significance of efforts to address pollution of the Mediterranean Sea from land-based sources in a coordinated manner.

Mr. Habib El Habr, UNEP/ MAP Deputy Coordinator opened the meeting by stressing the importance of undertaking NAP update processes in a way that will ensure timely submission of robust, effective and compelling NAPs to COP 19. He informed the meeting of the progress achieved so far on the national level and within the Secretariat. Several countries have completed the institutional set-up and initial NAP update steps. The Secretariat has completed technical annexes to the NAP update Guidelines and ensured mobilisation of necessary expertise to support national processes, the latter partly through cooperation with Horizon 2020. The Secretariat remains a strong and reliable partner to countries in overcoming challenges of the process to identify and commit to concerted actions to achieve Good Environmental Status for pollution-related ECAP objectives in the framework of the LBS Protocol and its Regional Plans.

Agenda 2. Election of officers

In accordance with Rules of procedure for meetings and conferences of the Contracting Parties, the meeting elected a chair person, three vice chair persons and one rapporteur as follows:

- Chair: Mr. Ilias Mavroidis (Greece)
- Vice-Chair: Ms. Milena Batakovic (Montenegro)
- Vice-Chair: Mr. Mohammed Elbouch (Morrocco)
- Vice-Chair: Mr. Victor Escobar (Spain)
- Rapporteur: Ms. Ghada El-Sayed (Egypt)

Agenda item 3. Adoption of the Agenda and organization of work

(a) Adoption of the Agenda

The Provisional agenda contained in the document UNEP(DEPI)/MED WG.404/2 was adopted and appears as Annex II to the present report. Upon suggestion of the UfM representative, the meeting agreed to include presentation of the UfM project on priority investment projects for protecting the Mediterranean Sea (and related database) under *Any other business* agenda item.

(b) Organization of work

It was agreed that the meeting would be held in plenary with English and French simultaneous interpretation.

Agenda item 4.

Review of technical annexes to the Guidelines for Updating National Action Plans for the Implementation of the LBS Protocol and its Regional Plans in the Framework of the SAP-MED to Achieve Good Environmental Status for Pollution-Related ECAP Ecological Objectives (UNEP(DEPI)/MED WG. 393/10)

(a) Criteria to define hot spots and sensitive areas

The Secretariat presented document UNEP(DEPI)/MED WG. 404/3, highlighting the changes made compared to the 2003 methodology and rationale for the revision. The objectives were to consider impacts and pressures of hot spots to coastal environments and to take into account revised legal framework as well as findings of comparative studies for assessing hot spots and sensitive areas. The proposed methodology comprises the following steps: screening the potential list of hot spots and sensitive areas; assigning scores and multipliers for different categories/ criteria; and deriving the final score/ categorisation of assessed sites.

The meeting reviewed the proposed methodology discussing specific criteria and weights, expected challenges in the process of applying them as well as the implications the revised methodology will have for the NAP update process and for the initially (in 2003) established list of hot spots and sensitive areas. The following points were discussed in more detail:

- Countries that have already done work on hot spots assessment (based on principles and assumptions comparable to proposed methodology) can use such work *in lieu* of the NAP assessment while informing the Secretariat on the details of such work and sharing experiences with other countries.
- The need to add more quantified benchmarks to certain criteria to allow for comparability among the countries *vs.* the need to allow flexibility to apply criteria in a manner that suits national specificities.
- Screening criteria should be expanded to allow for assessment of pressures from hazardous waste; 'nutrients' category should be expanded to include biological status.
- Categorisation of hot spots and sensitive areas, including definition of sensitive areas and value added of having this and 'no hot spot' category in the assessment.
- Adjustments and further specification of criteria on wastewater collection and treatment, bathing water quality, marine litter and economics were agreed upon.
- Weighting factors/ multipliers were considered in light of agreed changes to some criteria/ categories of criteria.
- The Secretariat was asked to: a) support the countries in the analysis in particular with interpreting/ further quantifying criteria thus allowing for validation of methodology and criteria used; and b) organize a feedback process after the assessment of hotspots is completed to make the necessary corrections of the current methodology, as appropriate.

(b) National Budget Baseline (NBB) guidelines

The Secretariat presented document UNEP(DEPI)/MED WG. 404/4. The presentation covered objectives and scope of the guidelines, proposed methodology for calculation of national budget of pollutants, features of the information system developed to allow storing, analysis and use of NBB data, and relation between NBB and PRTR. Explanations were also provided on (potential) availability of data to public, what statistical/ graphical presentations of the data were possible, and similar. Validation of data uploaded by countries/ users will be done by National Focal Points, while as MED POL will adopt updates. Provisions will be made for users to define emissions factors (alternative would be to use pre-defined emission factors from the system). The data will be stored on INFO/RAC server.

The following questions and/ or points were discussed:

- Countries that have completed PRTRs should upload the data into the system themselves (existing PRTRs are not integrated in the system). The NBB reports submitted by the Contracting Parties in 2003 and 2008 are already in the system.
- The approach applied is to include data for respective administrative regions, while the intention is to move to a river basin approach when conditions allow.
- The meeting called for provision of assistance and capacity building for calculations of NBBs as well as for validation of national emission factors.
- It is important to avoid duplication in calculating pollution loads (e.g. possible double-counting of pollution coming from certain sources based on estimations and monitoring data) as well as duplication of reporting requirements (e.g. regular annual reporting to MED POL and NBB updates). Frequency of NBB reporting was also discussed; it was pointed out that that the ecosystem approach assessment cycle is every 6 years.
- Efforts should be made to streamline reporting requirements (e.g. MED POL, H2020, etc.).
- The system supports geo-referencing of data; to use this function, shape files of administrative regions/ river basins are needed.
- Decision on opening the data to the public will be brought at the Contracting Parties meeting.
- Attempts will be made to harmonise classification of industrial sectors and subsectors from the NBB information system with international standards for industrial classifications.
- Countries were invited to test the system by uploading fake data as of mid-January 2015; should the countries decide to run the test with real data, Secretariat should be informed. The Secretariat will provide technical support for the upload through a help desk established at INFO/RAC.

(c) Proposed NAP/ Regional Plans indicators

The Secretariat presented document UNEP(DEPI)/MED WG. 404/5 emphasising that the rationale was to identify indicators based on the legal requirements of pollution related Protocols to the Barcelona Convention (Dumping, Hazardous Waste and LBS Protocols) as well as of the LBS Regional Plans, and to propose a prioritised list for countries to consider for assessment of NAP implementation.

The meeting raised several questions/ made the following proposals:

- It is important to avoid repetitions and use the most relevant indicators.
- For indicators related to wastewater, units for collected and treated wastewater should be changed to population equivalents; relevant indicator should be expanded to allow for

- reporting on treated and reused wastewater (where applicable). Total loads of BOD and nutrients need to be reported for urban and industrial wastewater treatment separately.
- Ideally, all indicators should refer to the Mediterranean hydrological basin, however countries often opt for national level reporting; the main objective is to show developments/ progress with e.g. wastewater treatment.
- For waste related group of indicators, waste-to energy facilities need to be added to other recycling/ treatment options; timeframe for remediation of illegal waste dumps needs to be defined. Minor adjustments were agreed upon for marine litter indicators.
- It was agreed to streamline/ group better indicators on industrial pollution and to take into account accidents as well as the uptake of cleaner production and best available technologies.
- Modifications were proposed and agreed upon for indicators for Dumping (to reflect number
 of permits for industrial waste) and Hazardous Waste Protocols (expansion of disposal/
 recovery options to include waste-to-energy facilities; deletion of indicator on recovery of
 specific waste categories).

As a result from these discussions, list of potential common indicators was agreed upon to be used for NAP implementation monitoring. It was emphasised that work on the list needs to continue, in particular for the Secretariat to assess the level of maturity for each indicator and propose possible adjustments for the next MED POL Focal Points meeting.

The meeting also recommended that the Contracting Parties which faced difficulties in preparing reports to the Stockholm Convention should ask for support of SCP/RAC.

(d) Draft guidelines on cost-effectiveness and cost-benefit analysis

The Secretariat presented document UNEP(DEPI)/MED WG. 404/6. The overall goal of this guidance document was to assist the NAP update teams to perform cost-effectiveness and/ or cost-benefit analysis (or, alternatively, multi-criteria analysis) in prioritising and selecting the NAP programmes of measures to achieve Good Environmental Status for pollution-related ecological objectives under the ecosystem approach in the framework of the LBS Protocol and its Regional Plans.

The meeting stressed importance of economic analysis in the NAP update process. It was agreed that the Contracting Parties may use and build on results from other processes applying similar economic analysis methods and approaches to support NAP update. The meeting recommended that the Secretariat provide continued assistance and training for Contracting Parties in applying the appropriate economic analysis tools.

Agenda item 5. Progress on NAP update and next steps

All the Contracting Parties informed on the steps already undertaken and/or planned to carry out NAP update, including the countries that are working on preparation of the Programmes of Measures under the EU Marine Strategy Framework Directive.

The Secretariat informed on the efforts to mobilise funding to support the NAP update. In collaboration with H2020 (Capacity Building Component) as well as through MedPartnership project and bilateral assistance resources have been secured for recruitment of regional and national expertise to facilitate the process and ensure application of methodological approaches outlined in the Guidelines. The efforts will continue to provide training and financial assistance to countries as necessary.

The meeting agreed that the Secretariat will work, in cooperation with UfM and within H2020 framework, on preparation of criteria for NAP project prioritisation. Proposed criteria will be discussed at the next MED POL Focal Points meeting.

The Secretariat was requested to prepare a road map for MAP related activities up to the next COP and to enhance its support to countries for NAP update.

Agenda item 6. Any other business

The need to report monitoring data was pointed out by the Secretariat. The countries were asked for their support in filling in the questionnaires on lube oil and tanneries in order to allow for completion of relevant guidelines (to be considered at the next MED POL Focal Points meeting).

The UfM presented database on priority investment projects for protecting the Mediterranean Sea and invited MED POL Focal Points to test it (after being granted the access to the tool).

Agenda item 7. Conclusions and recommendations

The participants reviewed draft conclusions and recommendations of the meeting and adopted them after proposing some revisions. The final version of conclusions and recommendations is presented as Annex III to the present report.

Agenda item 8. Closure of the Meeting

The Vice-Chair in his closing remarks thanked the participants for their significant contribution to the meeting, which resulted in very constructive discussions, improvements of the proposed methodologies and final endorsement of the reviewed annexes to the NAP update Guidelines (Annex IV of this report), as well as in important decisions to guide the forthcoming work in 2015.

The Vice-Chair declared the meeting closed at 16:30 on Friday, 19 December 2014.

Annex I

LIST OF PARTICIPANTS

ALBANIA	Mr. Redi Baduni
ALBANIE	Director of Environment
ADDAME	Ministry of Environment
	Rruga e Durresit no 27
	Tirana
	Albania
	Tel: +355 42 2224572
	Fax: +355 672042259
	E-mail: redi.baduni@moe.gov.al
	E-man. redi.baddin@moc.gov.ar
	Ms. Ornela Shoshi
	Head of Sea, EIA, Industrial Pollution and
	Environmental Standards Unit
	Ministry of Environment
	Rruga E Durresit, Nr 27
	Tirana
	Albania
	Tel: +355 42256113
	Fax: +355 672052822
	Email: Ornela.Shoshi@moe.gov.al
BOSNIA	Mr. Selma Cengic
BOSNIE	Executive Director
	Hydro-Engineering Institute
	Stjepana Tomica Street 1
	P.O Box 405
	Sarajevo
	Bosnia and Herzegovina
	Tel: +38733 207949
	Email: selma.cengic@heis.ba
CROATIA	Ms. Nevia Kruzic
CROATIE	Head, Unit for Sea and Coast
CROSSIL	Department for Sea and Coast Protection
	Ministry of Environment and Nature Protection
	Uzarska 2/1
	51000 Rijeka
	Croatia
	Tel: +385 51 213499
	Email: nevia.kruzic@mzoip.hr
	Emaii. nevia.krazice inzoip.in

CYPRUS	Neoklis Antoniou
CHYPRE	Department of Environment (D.E)
CHIFKE	
	Ministry of Agriculture, Natural Resources and Environment
	20-22 28 th Octovriou Ave
	2414, Nicosia, Cyprus
	Tel: +357 22408936
	Fax: +357 22774945
	Email: nantoniou@environment.moa.gov.cy
EGYPT	Ms. Ghada El-Sayed
ÉGYPTE	Egyptian Environmental Affairs Agency (EEAA)
	OmZeghio Road
	Km 21 connection
	Alexandria
	Egypt
	Tel: +203 020691
	Fax: +203 3024477
EDANCE	Email: ghada_am@yahoo.com
FRANCE	Mr. Nicolas Rouyer
France	Head of International Coordination
	Ministry of Environment, Water, Marine and
	Biodiversity Directorate
	Paris
	France
	Tel: +33 1 40813723
	Email: nicolas.rouyer@developpement-
	durable.gouv.fr
GREECE	Mr. Ilias Mavroidis
GRECE	Senior Scientific Expert
	Ministry of Environment, Energy and Climate
	Change
	15 Amaliados Street
	11532 Athens
	Greece
	Tel: 30 210 6426531
	Email: i.mavroidis@prv.ypeka.gr
ISRAEL	Mr. Rani Amir
ISRAEL	Director
	Marine and Coastal Environment Division
	Ministry of Environmental Protection
	Pal-Yam 15a
	P.O Box 811
	31007 Haifa
	Israel
	Tel: +972 4 8633503
	Fax: +972 4 8633520
ITALY	Email: rani@sviva.gov.il Ms. Anna Maria Cicero
ITALIE	ISPRA – National Institute for Environmental
HALIE	Protection and Research
	Via Brancati 48
	Rome 00144

	Tr. 1
	Italy 2006 50074700
	Tel: +3906 50074700
LEBANON	Email: annamaria.cicero@isprambiente.it
LEBANON	Ms. Olfat Hamdan
LIBAN	Head, Department of Urban Environmental
	Protection
	Tel: +961 3998334
	Email: o.hamdan@moe.gov.lb
	Mr. Hassan Hoteit
	MED POL Focal Point
	1,222 1 02 1 0 0 1 0 1 1
	Ministry of Environment Service of Urban
	Environment
	Lazarieh Building
	P.O. Box 11-2727
	Beirut
	Lebanon
	Tel: +961 1 976555 ext 477
	Email: hhoteit@moe.gov.lb
LIBYA	Mr. Nassir Bsher Madi Mohamed
	MED POL Focal Point
	Environment General Authority
	Alkeran Janzor
	Tripoli
	Tel: +218 91 3900171
	Email:nassirega@gmail.com
MALTA	Mr. Franck Lauwers
	Senior Environment Protection Officer
	Multilateral Affairs Team
	Director's Office
	Environmental Protection Directorate
	St. Francis Ravelin
	P.O Box 200 MRS 1000, Floriana
	Malta
	Tel: +356 2290 7201
	Fax: +356 2290 2295
	Email: Franck.Lauwers@mepa.org.mt
MONTENEGRO	Ms. Milena Batakovic
	Senior Advisor
	Environmental Protection Agency of Montenegro
	IV Proleterske no. 19
	Podgorica Crna Gora
	Montenegro
	Tel: +38220618256
	Email: milena.batakovic@epa.org.me
	Ms. Ana Misurovic
	President of the Board, CETI
	· · · · · · · · · · · · · · · · · · ·
	Ministry of Sustainable Development and Tourism
	Put Radomira Ivanovica 2
	81000 Podgorica
	1 X 11 III I POOTOOTOO
	Montenegro

	Tel: +382 020 623437
	Email: anajuceti@t-com.me
MOROCCO	Mr. Mohammed Elbouch
MAROC	Chef de Division du Laboratoire National des
Mikoc	etudes et de Surveillance de la Pollution
	Tel: + 212 5 37 57 0118
	Mob: +212 637082936
	Email: elbouch21@yahoo.fr
SLOVENIA	Ms. Valentina Turk
SLOVENIE	National Institute of Biology
	Marine Biology Station
	SI 6330 Piran
	Fornace 41
	Slovenia
	Tel: +386 59 232916
	Email: Valentina.Turk@mbss.org
SPAIN	Mr. Victor Escobar
ESPAGNE	Head of International Marine Affairs
ESTAGNE	Division for the Protection of the Sea
	Tel: +3491 5976038
	Email: vaescobar@magrama.es
	Eman. vaescoom e magrama.es
	Ms. Marta Martinez-Gil Pardo de Vera
	Head of Unit for Pollution and Human Activities
	Division for the Protection of the Sea
	Ministry of Agriculture, Food and the
	Environment
	Pza San Juan de la Cruz
	28071 Madrid
	Spain
	Tel: +34 91 5975590
	Email: mmgil@magrama.es
	Linui : imigire magrana.cs
TUNISIA	Mr. Sami Kaabi
TUNISIE	Chef de Departement
	Agence Nationale de Protection de
	l'environnement – ANPE
	3, rue de Kenya 1002 Tunis
	Tunisie
	Tel: +216 71845006
	Email: dt.ctl@anpe.nat.tn
TURKEY	Ms. Gulsen Avaz
	Chief Senior Researcher
	TUBITAK
	P.O Box 21
	41470 Gebze
	Turkey
	Tel: +90 262 6772946
	Email: gulsen.avaz@tubitak.gov.tr
	Ms. Eda Bayar
	Assistant Expert
	Ministry of Environment and Urbanisation
	,

	Ehlibeyt Mah 1271
	Sokak No. 13
	Balgat, Ankara
	Turkey
	Tel: +90 312 5863278
	Email: eda.bayar@csb.gov.tr
UNEP/MAP	Mr. Habib N. El Habr
	Deputy Coordinator
	Tel: +30 210 7273126
	Email: habib.elhabr@unepmap.gr
	Ms.Tatjana Hema
	MED POL Programme Officer
	Tel: +30 210 7273115
	Email: tatjana.hema@unepmap.gr
	Ms. Shelley Farrington Gavalas
	MedPartnership and MED POL Assistant
	Tel: +30 210 7273135
	Email: shelley.farrington@unepmap.gr
	United Nations Environment Programme
	Mediterranean Action Plan
	48 Vassileos Konstantinou
	11635 Athens
	Greece
SUSTAINABLE PRODUCTION ACTIVITY	Mr. Enrique Villamore
CENTRE (SCP/RAC)	Director
	Tel: +34 93 553 87 92
	Email: evillamore@scprac.org
	Mr. Frederic Gallo
	Chemical Engineer
	Project manager
	Tel. +34 93 553 87 78, +34 93 553 87 90
	ext 101
	Fax: +34 93 553 87 95
	e-mail: fgallo@cprac.org
	Sustainable Production Activity Centre
	(SCP/RAC)
	United Nations Environment Programme -
	Mediterranean Action Plan
	Regional Centre Under the Stockholm
	Convention on Persistant Organic Pollutants
BLUE PLAN	Mr. Jean Pierre Giraud
	Mr. Jean Pierre Giraud
PLAN BLEU	
PLAN BLEU	Blue Plan Regional Activity Centre
PLAN BLEU	Blue Plan Regional Activity Centre 15 Rue Beethoven
PLAN BLEU	Blue Plan Regional Activity Centre 15 Rue Beethoven Sophia Antipolis
PLAN BLEU	Blue Plan Regional Activity Centre 15 Rue Beethoven Sophia Antipolis 06560 Valbonne
PLAN BLEU	Blue Plan Regional Activity Centre 15 Rue Beethoven Sophia Antipolis 06560 Valbonne France
PLAN BLEU	Blue Plan Regional Activity Centre 15 Rue Beethoven Sophia Antipolis 06560 Valbonne France Tel: +33 492 387144
PLAN BLEU UFM	Blue Plan Regional Activity Centre 15 Rue Beethoven Sophia Antipolis 06560 Valbonne France

	Senior Advisor for Environment and Water
	Secretariat of the Union for the Mediterranean
	Tel: +34 93 5214100
	Email: francois.guerber@ufmsecretariat.org
	Alessandra Sensi
	Senior Programme Manager
	Secretariat of the Union for the Mediterranean
	Palau de Pedralbes
	Pere Duran Farell, 11
	08034 Barcelona
	Spain
	Tel:+34 93 5214165
	Email: alessandra.sensi@ufmsecretariat.org
CONSULTANTS	Ms. Lihie Iuclea
	Email: lihie@dhvmed.com
	Ms. Claudette Spiteri
	Email: Claudette.spiteri@deltares.nl
	•
	Mr. Marco Montuori
	Email: marco.montuori@gmail.com
	Ms. Susanna Casanovas
	Email:susanna.casanovas@amphos21.com
	•
	Mr. Mohammed Kayyal
	Email:Mohamad.kayyal_extern@kfw.de
	Ms. Marina Markovic
	Email: marina.markovic@unepmap.gr

Annex II

Provisional Agenda

18 December 2014

- 1. Opening of the Meeting
- 2. Election of Officers
- 3. Adoption of the Agenda and Organisation of Work
- 4. Review of technical annexes to the *Guidelines for Updating National Action Plans for the Implementation of the LBS Protocol and its Regional Plans in the Framework of the SAP-MED to Achieve Good Environmental Status for Pollution-Related ECAP Ecological Objectives* (UNEP(DEPI)/MED WG. 393/10)
 - a) Criteria to define hot spots and sensitive areas
 - b) National Budget Baseline (NBB) guidelines
 - c) Proposed NAP/ Regional Plans indicators
 - d) Draft guidelines on cost-effectiveness and cost benefit-analysis

19 December 2014

- 5. Progress on NAP update and next steps
- 6. Any other business
- 7. Conclusions and recommendations
- 8. Closure of the Meeting

Annex III

Conclusions and Recommendations

On 18 and 19 December 2015, and at the kind invitation of the Spanish Government, the MED POL Focal Points held their Second Meeting on the NAP Update in Barcelona, Spain at the Premises of the UFM Secretariat, the main objectives of which were to:

- Review proposed updated criteria for hotspots and sensitive areas assessment;
- Draft guidelines on national budget of pollutants (NBB) assessment;
- Agree on proposed indicators to assess the implementation of the LBS, Dumping and Hazardous Waste Protocols (HW), LBS Regional Plans and NAPs; and
- Draft guidelines on the cost-effectiveness and cost-benefit analysis of measures.

The meeting was briefed on efforts made by the Secretariat and contracting parties with regards to the NAP update process. The meeting delivered the following conclusions and recommendations:

Criteria and methodology to assess hotspots and sensitive areas

- The meeting reviewed the proposed methodology, and pointed out that for some countries that have already started the process of assessing the hotspots and sensitive areas, the methodology should provide more flexibility in building on comparable processes including pressures and impact analyses and environmental status assessments. In this context, these countries will share with the Secretariat the reports of the assessed hotspots and sensitive areas.
- The meeting made several proposals and suggested amendments addressing the following issues:
 - Requesting more clarifications in step 1 of the methodology related to screening criteria in order to limit any subjectivity in defining the potential list of hotspots based on the scale of sources/activities.
 - O Strengthening the environmental status and pressure criteria with additional sub-criteria on biological status.
 - Pointing out the need for a more quantifiable approach in assessing the difference between significant and non-significant deviations from GES or significant increase/increase of inputs related to severe and moderate effects. In this respect, the meeting requested the Secretariat to support the countries with technical assistance in the quantifiable analysis of hotspots and therefore validation of methodology and criteria used.
- After reviewing the revised version, the meeting approved the guidelines as presented in Appendix 1 to the conclusions and recommended their use by the countries with support from the Secretariat in the current exercise of the hotspot assessment.
- In addition, the meeting requested the Secretariat to organize a feedback process after the evaluation of hotspots with a view to make the necessary corrections as appropriate for the consideration of the MED POL Focal Point meeting in 2015/2016.

National Budget Baseline (NBB)

- The meeting reviewed the proposed methodology for NBB calculation and appreciated the proposed practical guidance addressing different data sources.
- The meeting requested that in future, the geographical scope of the NBB should not focus only on administrative regions but on river-basins. However, it was agreed that the countries that are currently preparing the third NBB reporting can use the administrative region approach.
- The meeting also requested the Secretariat to undertake capacity building activities related to the calculation of the NBB as well as to the establishment and validation of national emission factors, as appropriate.

- With regards to the NBB information system presented, the meeting appreciated the effort to develop a user friendly system, and in particular the fact that the NBB reports submitted by the contracting parties in 2003 and 2008 are already in the system.
- The meeting acknowledged that the NBB info-system has been designed to be open to the public taking into account that the decision to allow public access to the data has to be taken by the contracting parties meeting in due course. In addition, the data related to Horizon 2020 on industrial emissions based on the commitments taken by the counties in the framework of the Horizon 2020 initiative, will be open to the public once the system is fully operational.
- The meeting requested that the NBB information system should take into account the need for avoiding reporting duplication from several data sources including monitoring data, PRTR data, etc. The contracting parties were assured by the Secretariat that the system has already taken it into account and is designed in a manner that avoids any reporting duplication.
- The NBB info-system will be ready for testing after mid January 2015, and all countries are invited to test the system by not using real data; however, in case the country wishes to use real data, they should inform the Secretariat with a view to ensure that input data are not lost. In addition, if the country has difficulty in uploading the data into the system, the Secretariat will provide technical support through a help desk established at INFO/RAC.
- The meeting recommended that further analysis should be made by the Secretariat with a regard to the frequency of NBB reporting and in particular to make sure that the NBB reports and the pollutants' inventory in the framework of the MAP reporting system should be streamlined and all other organizations should feed out of these database. However, the contracting parties, which have a PRTR system are encouraged to use the same annual reporting frequency.
- The meeting requested the Secretariat to ensure that industrial sectors and subsectors of the NBB Infosystem are in line with the related international standards for industrial classifications.
- The meeting recommended that the Secretariat should make a proposal related to the frequency of the NBB assessment keeping in mind that the ecosystem approach assessment cycle is every 6 years.
- Finally after reviewing the revised version of the NBB Guidelines and its related information system, as
 presented in the document attached to these conclusions, recommended their use by the Contracting
 Parties in preparing and submitting the NBB.

NAP/Regional Plans Indicators

- The meeting reviewed the proposed integrated list of indicators to assess the implementation of the NAPs, Regional Plans and pollution-related Protocols of the Barcelona Convention and made several proposals and amendments addressing in particular the need for streamlining some of the indicators and clarifying their geographical scope.
- After reviewing a revised version, the meeting pointed out the importance of identifying this list of common indicators for the Mediterranean as presented in the document attached to these conclusions, and requested the Secretariat to work further on assessing the level of maturity for each indicator, for consideration at the forthcoming meetings of the MED POL Focal Points, and as appropriate by other MAP bodies. The importance of the updated NAPs referring to the common list of indicators once it is agreed upon at the regional level was highlighted.
- Following the remark raised by the Secretariat that not all Contracting Parties have reported to the Stockholm Convention, which has made it difficult for the Secretariat to access information and assess the status of implementation of the Regional Plans on the POPs adopted in the framework of the LBS Protocol of the Barcelona Convention, the meeting recommended that the Contracting Parties which face difficulties in preparing such reports can benefit from and ask the support of SCP RAC.

CEA and CBA Guidelines

■ The draft Guidelines were reviewed and the meeting acknowledged the importance of economic analysis in the NAP update process. It was recommended that the Secretariat provide continued assistance and practical training to the Contracting Parties in applying appropriate tools – CEA or CBA – to ensure NAP measures are effective and financially sustainable.

Progress on NAP update

- All CPs took the floor providing information on efforts made to start the NAP update process, including some countries that have already started preparations of PoMs in line with requirements of other policy frameworks (such as the EU MSFD).
- The meeting acknowledged the work of the Secretariat on mobilizing resources to support countries and requested that training sessions on prioritization of issues and measures as well as application of economic analysis tools (cost-effectiveness and cost-benefit analysis), etc. In response, the Secretariat informed that there are ongoing efforts, in collaboration with H2020, to provide for necessary training sessions and financial support for NAP implementation. Regional expertise to support the process has been already mobilized with the assistance from the Capacity Building Component of the H2020 and for the economic aspects through the MedPartnership project. Mobilization of national expertise is ongoing in the same framework.
- Within the H2020 framework and in cooperation with UfM, the Secretariat will work on preparation of criteria for NAP project prioritization with the objective to draft a proposal of the criteria to be discussed at the next MED POL FP meeting in June 2015.
- Finally, the Secretariat thanked the countries that have provided financial and other contributions and invited all the countries to assist the process further to the extent possible.

Next steps

- The meeting requested the Secretariat to prepare a road map with benchmarks and timetables for MAP related activities from now to the next COP.
- The meeting asked the Secretariat to enhance its support to the Contracting Parties to accelerate NAP update process and deliver the updated NAPs by the next COP.

Any other business

- The Secretariat brought to the attention of Contracting Parties the need to report monitoring data and asked for their support in completing the questionnaires related to lube oil and tanneries sectors in order to finalize, in collaboration with SCP/ RAC, the draft guidelines for the consideration at the next MED POL FP Meeting.
- The UfM presented the tool for NAP project database and invited MED POL FPs to test it after being granted the access.

Table of contents

Report of the meeting

Annex I List of Participants

Annex II Agenda of the meeting

Annex III Conclusions and recommendations

Annex IV Guidelines for updating National Action Plans

Report of the Meeting

Introduction

The meeting of the MED POL FP was held on 26-28 March 2014 in Athens, Greece, at the Athens Gate Hotel.

The main objective of the meeting was to review draft guidelines prepared by the Secretariat on the NAP update as well as a number of documents addressing NAP and Regional Plans implementation:

Participation

The meeting was attended by the following contracting parties: Albania, Algeria, Bosnia, Cyprus, Egypt, France, Greece, Israel, Italy, Lebanon, Libya, Malta, Monaco, Montenegro, Morocco, Slovenia, Spain, Tunisia, and the following observers EEA, INFO/RAC, RAC/Blue Plan and MIO-ECSDE, Ufm, University of Perpignan, University of Trieste. The UNEP/MAP Secretariat was represented by the Coordinating Unit through the MED POL Programme,

The full list of participants is attached as Annex I to the present report.

Agenda item 1. Opening of the meeting

Mr. Habib El Habr, UNEP/MAP Deputy Coordinator and MED POL OiC opened the meeting with stressing the importance of updating the LBS NAPs, and noting progress made by CPs in the MED region, with the Secretariat support, in the implementation of the initial NAPs adopted in 2004-2005.

Agenda item 2. Election of officers

In accordance with Rules of procedures for meetings and conferences of the Contracting parties, the meeting elected a chair person, three vice-chair persons and one rapporteur as follows:

- Chair: Mr. Ahmed Abou Elseoud (Egypt)
- Vice-Chair: Mr. Youssef Zidi (Tunisia)
- Vice-Chair: Ms. Valentina Turk (Slovenia)
- Vice-Chair: Mr. Philippe Antognelli (Monaco)
- Rapporteur: Ms. Ornela Shosi, (Albania)

Agenda item 3. Adoption of the agenda and organization of work

(a) Adoption of the Agenda

The Provisional agenda contained in document UNEP(DEPI)/MED WG. 393/2 was adopted and appears as Annex II to the present report.

(b) Organization of work

It was agreed that the meeting would be held in plenary with English and French simultaneous interpretation, with the consideration of smaller working groups for reviewing in depth, completing and discussing the table related to pollution indicators.

Agenda item 4. Third NBB reporting cycle, 2013 (NBB update)

- (a) NBB methodology
- (b) Emission factors
- (c) Links NBB/e-PRTR
- (d) On line NBB reporting system

The Secretariat presented the document UNEP (DEPI)/MED WG. 393/3 that addresses the Web based NBB reporting system specification requirements.

A presentation was made by the Secretariat noting that it has launched a new Institutional Development project: the NBB Info System. The aim of the system is to design, develop and implement a web platform to store, manage, analyze the national baseline budget (NBB) of the Contracting Parties. The purpose of this system is to offer a more efficient NBB uploading procedure, to integrate the NBB data with other MED POL datasets and provide visualization tools to each CP and better link NBB and PRTR tools.

The presentation addressed aspects related to URD of the NBB Information System, user specifications, capability requirements, constraint requirements, adaptability, availability, portability, security and safety of the system

Afterwards, the meeting embarked a discussion on the new NBB system. The main points raised by the meeting were the following:

- Need to promote PRTR implementation in the MAP system as a tool to report pollution reduction from industrial sector.
- Countries which have a solid PRTR system should report the third cycle of the NBB by end of 2014/beginning 2015 through PRTR taking into account the need to provide supplementary data to cover all the sources.
- Countries which to not have a PRTR system will continue to report the NBB as previously done and upload the data in the new web based NBB system under development.

The draft user requirement specifications for the web based NBB info system were found generally suitable.

Agenda item 5. Summary of reporting requirements of the LBS regional plans elements for a reporting format

The Secretariat presented the document UNEP/DEPI/(MED WG.393/5 "Summary of reporting requirements of the LBS regional plans elements for a reporting format". The presentation entailed different parts of the document and a brief description of each section and reviewed the proposed elements for reporting regarding the implementation of the regional plans.

The main points raised by the meeting were the following:

Page 3

The analysis made was quite basic and as such it requested the Secretariat to carry out a more detailed analysis taking into account the following:

- a. With regards to regional plans on the POPS, the secretariat should use the information provided to Stockholm convention which is submitted on line and is open to the public
- b. The list of indicators should be narrowed down prioritizing:
 - i. the indicators related to those measures of the regional Plans which are legally binding over those that are not strictly legally binding.
 - ii. Relevant ECAP monitoring indicators
 - iii. Sources indicators
 - iv. Management actions indicators

The Secretariat recognized that there are a large number of existing indicators which need to be shortlisted in 10 to15 priority NAP indicators. A task force group with the aim of defining this shortlist of indicators was created with the participation of France, Spain, Morocco and Slovenia.

Agenda item 6. Review of draft guidelines/best practices on mercury decontamination

The Secretariat introduced the document UNEP/(DEPI)/MED WG.393/6 "Guidelines on best environmental practices for the environmental sound management of mercury contaminated sites." These Guidelines have been commissioned by MED POL and the Regional Activity Center for Sustainable Consumption and Production (SCP/RAC) of the Mediterranean Action Plan (MAP/UNEP) to the Spanish National Technological Center for Mercury Decontamination (CTNDM), which counts with a vast technological experience in mercury management and offers scientific and technological support to eliminate the hazards related to the presence of mercury in products, emissions and wastes.

The presentation elaborated on the international legal framework, identification of mercury-contaminated sites, identification of environmental impacts, environmental characterization of mercury-contaminated sites, risk assessment, and remediation of mercury-contaminated sites.

Most countries agreed on the quality of the document and recognized that the Mediterranean region needs to be in advance with respect to Minamata Convention, which has not entered into force yet, in order to tackle the two main mercury issues identified within the Mediterranean: chlor-alkali plants and old mines.

Agenda item 7. NAP/SAP evaluation reports: general findings and results

The Secretariat introduced the document UNEP/(DEPI)/MED.WG.393/Inf.3 "Evaluation of SAP/NAP implementation regional synopsis" and gave a presentation on the general findings and results obtained from the evaluation reports. In this regard, the following comments were made by the meeting:

- The document is a good exercise; however, there is a need for consistent and homogeneous data in order to obtain reliable trends and conclusions at the regional level.
- There is inconsistency of data due to the lack of coordination between countries, e.g. Spain submitted records from all hydrological basin areas discharging into the Mediterranean while other countries only reported on coastal areas.
- The scope of sectors covered was too large; a prioritization of sectors is needed.
- Capacity building activities need to be assessed in view of their effectiveness to achieve intended goals from these activities.
- An assessment exercise would be useful if conducted on the individual country level.
- Emphasizing the different situations amongst the Mediterranean countries, assessments should focus on two groups of Countries, well differentiated due to different speeds and means (EU countries and the rest) in SAP/NAP implementation.

Concerning the UFM investment portfolio project, which was included in the document UNEP/(DEPI)/MED.WG.393/Inf.4 "Update priority investment projects for protecting the Mediterranean Sea from pollution (evaluation of NAP investment portfolio – regional analysis), a presentation was made focusing on project background and objectives, implementation, methodology and constraints, main results, funding constraints and recommendations for the Mediterranean countries and for the UFM.

Most countries showed concern about whether country reports would be published prior to validation, particularly that some country reports were already presented in the H2020 Steering Committee.

The Secretariat clarified that all the country reports need to be validated by the countries before being published.

Agenda item 8. Review of draft guidelines on LBS NAP update

The Secretariat introduced the document UNEP/(DEPI)/MED.WG.393/Inf.4 "Draft guidelines for updating LBS NAPs".

Following discussions and in depth review, the meeting agreed on the final version of the main body of the guidelines as presented in Annex IV of the document.

Agenda item 9. Next steps

Under this agenda item, the Secretariat explained the next steps to launch and successfully conclude the NAP update process.

Agenda item 10. Other business

The secretariat briefed the MED POL focal points on the two forthcoming meetings to be organized in the framework of H2020 SEIS project on PRTR and Pollution indicators as well as on a meeting of the Mediterranean desalination experts organized by the EU SWIM project to review a draft policy paper on the desalination sector as well as an assessment report on impact of mega desalination plant on marine and coastal environment. Both meetings would be held in June 2014 respectively in Ankara, Turkey and Brussels, Belgium. The Secretariat pointed out that the outcome of both meetings will be presented at the formal MED POL FP meeting to be held in late Spring 2015.

Agenda item 11. Conclusions and recommendations

The participants reviewed the draft conclusions and recommendations of the meeting and adopted them as amended. The final version of the conclusions and recommendations are presented as Annex III to the present report.

Agenda item 12. Closure of the meeting

The Chair in his closing remarks thanked the participants for their great contribution to the meeting, which resulted in very constructive decisions in view of the follow-up work and its submission to the MED POL FP meeting in late autumn/early winter 2014.

The Chair declared the meeting closed at 17:00 on Friday 28 March 2014.

Annex I

LIST OF PARTICIPANTS

ALBANIE	Ms. Ornela Shoshi Head of Sea, EIA, Industrial Pollution and Environmental Standards Unit Ministry of Environment Rruga E Durresit, Nr 27 Tirana Albania Tel: +355 42256113 Fax: +355 672052822 Email: Ornela.Shoshi@moe.gov.al
	Ms. Etleva Canaj Expert Abdyl Frasheri Street, No. 10/4/30 Tirana Albania
	Tel: +355 422244802 Fax: +355 69 8403591 Email: canaj.etleva@yahoo.com
ALGERIE ALGERIA	Ms. Nadjia Ghernati Direction Générale de l'Environnement Ministère de l'Aménagement du Territoire, et de l'Environnement Rue des Quatre Canons 16000 Alger Algeria
	Tel: +213 21 432875 Fax: +213 21 432884 E-mail: nzaouigh@yahoo.fr
	Mr. Ghernati Hadj Mekki Professeur de Chimie à l'Université des Sciences de Bab Ezzouar (U.S.T.H.B)
	Tel: +213 0556313975 Fax: +213 21306474 Email: hghernati@yahoo.fr
BOSNIA BOSNIE	Ms. Melina Dzajic-Valjevac MSC Leading Researcher Hydro Engineering Institute Sarajevo Bosnia

1	
	Tel/Fax: +387 33212466
	Email: Melina.dzajic-valjevac@heis.com.ba
CYPRUS	Neoklis Antoniou
CHYPRE	Environment Officer
	Department of Environment
	Ministry of Agriculture, Natural Resources
	and Environment
	20-22 28 th Oktovrion Avenue
	2414, Egkomi
	Nicosia, Cyprus
	Tel: +357 22408936
	Fax: +357 22774945
	E-mail:
	nantoniou@environment.moa.gov.cy
EGYPT	Mr. Ahmed Abou Elseoud
ÉGYPTE	Secretary General
	Egyptian Environmental Affairs Agency
	(EEAA)
	30 Misr-Helwan El-Zyrae Road
	P.O Box 11728 Maadi, Cairo
	Egypt
	T-1, ,000 05050400
	Tel: +202 25253123
	Fax: +202 25256272
FRANCE	Email: Aahmed_hm@yahoo.com Ms. Lea Gerard
FRANCE	Chargé de missions 'pollutions telluriques et
TRANCE	substances'
	Substances
	Tel: +33 1 40813382
	1 1 C L +33 1 400 1330/
	Fax: 331 40818641
	Fax: 331 40818641 Email: <u>lea.gerard@developpement-</u>
	Fax: 331 40818641 Email: lea.gerard@developpement- durable.gouv.fr Mr. Ralid Ajabboune
	Fax: 331 40818641 Email: lea.gerard@developpement- durable.gouv.fr
	Fax: 331 40818641 Email: lea.gerard@developpement- durable.gouv.fr Mr. Ralid Ajabboune Engineer
	Fax: 331 40818641 Email: lea.gerard@developpement- durable.gouv.fr Mr. Ralid Ajabboune Engineer Tel: +33 1 40818637
	Fax: 331 40818641 Email: lea.gerard@developpement- durable.gouv.fr Mr. Ralid Ajabboune Engineer Tel: +33 1 40818637 Fax: 33 1 40818641
	Fax: 331 40818641 Email: lea.gerard@developpement- durable.gouv.fr Mr. Ralid Ajabboune Engineer Tel: +33 1 40818637 Fax: 33 1 40818641 Email: Ralid.ajabboune@developpement-
	Fax: 331 40818641 Email: lea.gerard@developpement- durable.gouv.fr Mr. Ralid Ajabboune Engineer Tel: +33 1 40818637 Fax: 33 1 40818641
	Fax: 331 40818641 Email: lea.gerard@developpement- durable.gouv.fr Mr. Ralid Ajabboune Engineer Tel: +33 1 40818637 Fax: 33 1 40818641 Email: Ralid.ajabboune@developpement- durable.gouv.fr
	Fax: 331 40818641 Email: lea.gerard@developpement- durable.gouv.fr Mr. Ralid Ajabboune Engineer Tel: +33 1 40818637 Fax: 33 1 40818641 Email: Ralid.ajabboune@developpement-
	Fax: 331 40818641 Email: lea.gerard@developpement- durable.gouv.fr Mr. Ralid Ajabboune Engineer Tel: +33 1 40818637 Fax: 33 1 40818641 Email: Ralid.ajabboune@developpement- durable.gouv.fr Bureau des milieux marins, Direction de l'eau et de la biodivirsité
	Fax: 331 40818641 Email: lea.gerard@developpement- durable.gouv.fr Mr. Ralid Ajabboune Engineer Tel: +33 1 40818637 Fax: 33 1 40818641 Email: Ralid.ajabboune@developpement- durable.gouv.fr Bureau des milieux marins, Direction de l'eau
	Fax: 331 40818641 Email: lea.gerard@developpement- durable.gouv.fr Mr. Ralid Ajabboune Engineer Tel: +33 1 40818637 Fax: 33 1 40818641 Email: Ralid.ajabboune@developpement- durable.gouv.fr Bureau des milieux marins, Direction de l'eau et de la biodivirsité Ministère de l'ecologie, du developpement
	Fax: 331 40818641 Email: lea.gerard@developpement- durable.gouv.fr Mr. Ralid Ajabboune Engineer Tel: +33 1 40818637 Fax: 33 1 40818641 Email: Ralid.ajabboune@developpement- durable.gouv.fr Bureau des milieux marins, Direction de l'eau et de la biodivirsité Ministère de l'ecologie, du developpement durable et de l'énergie
GREECE	Fax: 331 40818641 Email: lea.gerard@developpement- durable.gouv.fr Mr. Ralid Ajabboune Engineer Tel: +33 1 40818637 Fax: 33 1 40818641 Email: Ralid.ajabboune@developpement- durable.gouv.fr Bureau des milieux marins, Direction de l'eau et de la biodivirsité Ministère de l'ecologie, du developpement durable et de l'énergie Arche Sud, 92055 La Defense Cedex
GREECE	Fax: 331 40818641 Email: lea.gerard@developpement- durable.gouv.fr Mr. Ralid Ajabboune Engineer Tel: +33 1 40818637 Fax: 33 1 40818641 Email: Ralid.ajabboune@developpement- durable.gouv.fr Bureau des milieux marins, Direction de l'eau et de la biodivirsité Ministère de l'ecologie, du developpement durable et de l'énergie Arche Sud, 92055 La Defense Cedex France
GREECE	Fax: 331 40818641 Email: lea.gerard@developpement- durable.gouv.fr Mr. Ralid Ajabboune Engineer Tel: +33 1 40818637 Fax: 33 1 40818641 Email: Ralid.ajabboune@developpement- durable.gouv.fr Bureau des milieux marins, Direction de l'eau et de la biodivirsité Ministère de l'ecologie, du developpement durable et de l'énergie Arche Sud, 92055 La Defense Cedex France Ms. Stamouli

	Greece
ISRAEL	Mr. Rani Amir Director Marine and Coastal Environment Division Ministry of Environmental Protection Pal-Yam 15a P.O Box 811 31007 Haifa Israel
	Tel: +972 4 8633503 Fax: +972 4 8633520 Email: rani@sviva.gov.il
	Ms. Lihie luclea Environmental Expert and Project Manager DHV Med Consultants Natanya, Gad Manela 1 Israel
	Tel: 972 543300142 Email: lihie@dhvmed.com
ITALY ITALIE	Ms. Anna Maria Cicero Research Director, Head of Marine Environment Quality Department Tel: +39 06 50074700 Fax: +39 06 50072916
	Email: annamaria.cicero@isprambiente.it Ms. Elena Romano Researcher
	Tel: +39 06 50074096 Fax: +39 06 50072916 Email: <u>elena.romano@isprambiente.it</u>
	Ms. Antonella Ausili Researcher
	Tel: +39 06 50074019 Fax: +39 06 50072916 Email: antonella.ausili@isprambiente.it
	ISPRA – National Institute for Research and Environmental Protection Via Brancati 48 Rome 00144 Italy

LEBANON	Mr. Hassan Hoteit
LIBAN	MED POL Focal Point
	Ministry of Environment
	William of Environment
	Tel: +961 1 976555 ext. 477
	Fax: +961 1 976530
	Email: hhoteit@moe.gov.lb
	Ms. Sabine Ghosn
	Agricultural Engineer
	Ministry of Environment
	Tel: +961 1 976555 Ext: 519
	Fax: +961 1 976530
	Email: s.ghosn@moe.gov.lb
	Email: 6.gnoon@moc.gov.ib
	Lazarieh Centre - 7th floor
	P.O. Box 11-2727
	Beirut
	Lebanon
LIBYA	Mr. Nuri Almezughi
	Technical Advisor
	Environmental Emergency Department
	Tripoli
	Libya
	T-1 :040 04 407
	Tel: +218 21 487
	Fax: +218 21 4871590
MALTA	Email: almezughi@yahoo.com Mr. Franck Lauwers
WALIA	Multilateral Affairs Team
	Director's Office
	Environment Protection Directorate
	Malta Environment and Planning Authority
	St. Francis Ravelin, Floriana
	P.O. Box 200, Marsa MRS 1000
	Malta
	Tel: +356 2290 7201
	Fax: +356 2290 2295
	Email: unep-map.malta@mepa.org.mt
MONACO	Mr. Philippe Antognelli
	Head of Section
	Principality of Monaco
	3, avenue de Fontvieille
	98000 Monaco
	Tel : +377 98984680
	Fax +377 90904000
MONTENEGRO	Email : pantognelli@gouv.mc Mr. Pavle Djuraskovic
MONTENEGRO	Head
	i icau

	Department for Environmental Protection
	Hydrometeorological Institute
	Proleterska 19
	81000 Podgorica
	Montenegro
	Tel: +382 20 655365
	Fax: +382 20 655197
	E-mail: pavle.djuraskovic@meteo.co.me
MOROCCO	Mr. Khalid Lalami
MAROC	Adjoint du Directeur de la Surveillance et de
	la Prévention des Risques
	Ministère délégué chargé de l'Environnement Maroc
	Tel : + 212 670469733
	Fax: +212 5 37 576643
	Email: lalami@environnement.gov.ma
	Mr. Mohammed Chaoui
	Chef de la Division de la Surveillance et de la
	Recherche
	Ministère délégué chargé de l'Environnement Maroc
	Walde
	Tel: +212 537 570589/670469733
	Fax: +212 537 567645
	Email: chaoui@environnement.gov.ma,
	mohamedchaoui2@yahoo.fr
SLOVENIA	Ms. Valentina Turk
SLOVENIE	National Institute of Biology Marine Biology Station
	SI 6330 Piran
	Fornace 41
	Slovenia
	Tel: +386 59 232916
	Email: Valentina.Turk@mbss.org
SPAIN	Mr. Victor Escobar
ESPAGNE	Head of Unit
	Division Proteccion del Mar
	MAGRAMA
	Tel: +3491 5976038
	Email: vaescobar@magrama.es
	Ms. Ana Garcia
	Ms. Ana Garcia Head of Unit
	Head of Unit SG. Calidad del Aire y m.a. industrial
	Head of Unit

	Email: agonzalez@magrama.es
TUNISIA	Mr. Samir Kaabi
TUNISIE	Head of Department
	Tel: +216 71 905388
	Fax: +216 71 905995
	Email: dt.ctl@anpe.nat.tn
	Mr. Youssef Zidi
	Deputy Director
	Tel: +216 70 728644
	Fax: +216 70 728655
	Email: josephzidi@yahoo.fr
	Ministry of Equipment, Land Use and
	Sustainable Development
	Centre Urbain Nord
	Boulevard de la Terre
	1080 Tunis
	Tunisie

OTHER ORGANISATIONS

EEA	Ms. Cecile Roddier Quefelec European Environment Agency Partnerships and Networks Kgs. Nytorv 6 1050 Copenhagen K Denmark Tel: +45 33435941 Fax: +45 33367100 Email:Cecile.Roddier- Quefelec@eea.europa.eu
MIO-ECSDE	Mr. Michael Scoullos Mediterranean Information Office for Environment, Culture and Sustainable Development (MIO-ECSDE) 12, Kyrristou Str., 10556 Athens, Greece Tel: +30 210 3247490, 3247267 (ext.200) Fax: +30 210 3317127 E-mail: secretariat@mio-ecsde.org, info@mio-ecsde.org

UNITED NATIONS ENVIRONMENT PROGRAMME MEDITERRANEAN ACTION PLAN

UNEP/MAP Mr. Habib El Habr

UNEP/MAP Deputy Coordinator

Tel:+30 210 7273126, Fax: +30 210 7253196/7

Email: habib.elhabr@unepmap.gr

Ms. Tatjana Hema

MED POL Programme Officer

Tel: +30 210 72 73 115 Fax: +30 210 7253196-7 E-mail: thema@unepmap.gr

Mr. Lorenzo Galbiati

MedPartnership Programme Officer

Tel: +30 210 7273106 Fax: +30 210 7253196-7

Email: lorenzo.galbiati@unepmap.gr

Ms. Virginie Hart

Marine Expert, MedPartenrship

Tel: +30 210 7273122, Fax: +30 210 7253196-7

Email: virginie.hart@unepmap.gr

Ms. Gyorgyi Gurban

Ecosystem Approach Project Manager

Tel: +30 210 7273105 Fax: +30 210 7253196-7

Email: gyorgyi.gurban@unepmap.gr

Mr. Driss Habboudane

SWITCH Project Manager

Tel: +30 210 7273132 Fax: +30 210 7253196-7

Email: dris.habboudane@unepmap.gr

Mr. Giorgos Petridis

Administrative Assistant, MedPartnership

Tel: +30 210 7273125 Fax: +30 210 7253196-7

Email: giorgos.petridis@unepmap.gr

Shelley Farrington

MED Partnership/MED POL Assistant

Tel: +30 210 7273135
Fax: +30 210 7253196-7

Email: shelley.farrington@unepmap.gr

REGIONAL ACTIVITY CENTRES

REGIONAL ACTIVITY CENTRE FOR SUSTAINABLE CONSUMPTION AND PRODUCTION (RAC/SCP)

Mr. Frederic Gallo

Chemical Engineer Project manager

Regional Activity Centre for Sustainable

Consumption and Production

Tel: +34 93 553 87 78,

Tel: +34 93 553 87 90, ext 101

Fax: +34 93 553 87 95 e-mail: fgallo@scprac.org Skype: fredericgallo

Ms. Magali Outters

Team Leader

Tel: +34 93 5541666 Fax: 34 93 5538795

Email: policy.switchmed@cprac.org

Carrer d'Anglí, 31, 3rd floor. 08017

Barcelona (Catalunya)

Spain

CONSULTANTS

Consultants

Ms. Susanna Casanovas

UNEP/MAP Consultant

Email: susanna.casanovas@amphos21.com

Mr. Maurizio Fermeglia

University of Trieste

Email: Maurizio.fermeglia@units.it

Mr. François Guerber

Union for the Mediterranean Secretariat

rance

Email: francois.guerber@ufmsecretariat.org

Mr. Mohamad Kayyal

UNEP/MAP Consultant

Syria

Email: kayyalm@scs-net.org

Mr. Marco Montuori

UNEP/MAP Consultant

Italy

Email: marco.montuori@gmail.com
Mr. Michael Vassilopoulos UNEP/MAP Consultant Email: mv180273@yahoo.com
Mr. Ludwig Wolfgang University of Perpignan France Email: ludwig@univ-perp.fr

Annex II

Agenda of the meeting

Agenda item 1. Opening of the Meeting

Agenda item 2. Election of Officers

Agenda item 3. Adoption of the Agenda and Organization of Work

Agenda item 4. Third NBB reporting cycle, 2013 (NBB update)

- a) NBB methodology
- b) Emission factors
- c) Links NBB/e-PRTR
- d) On line NBB reporting system

Agenda item 5. Summary of Reporting requirements of the LBS regional Plans Elements for a reporting format

Agenda item 6. Review of draft guidelines/best practices on mercury decontamination

Agenda item 7. NAP/SAP Evaluation reports: General Findings and Results

Agenda item 8. Review of draft guidelines on LBS NAP update

Agenda item 9. Next steps

Agenda item 10. Other business

Agenda item 11. Conclusions and recommendations

Agenda item 12. Closure of the meeting

Proposed Timetable:

26 June Agenda items 1, 2, 3, 4, 5

27 June Agenda items 6, 7, 8

28 June Agenda items 9, 10, 11, 12

Annex III

Conclusions and recommendations

The meeting of the MEDPOL FP held on 26-28 March 2014 in Athens, Greece, at the Athens Gate Hotel reviewed the working documents prepared by the Secretariat, and following discussions and deliberations agreed on the following conclusions and recommendations:

NBB update and PRTR

- There is a need to promote PRTR implementation in the MAP system as a useful tool
 to support NBB reporting system with a view to report pollution reduction from
 industrial sector. The Secretariat should support the concerned countries and make
 efforts to mobilize external resources for this purpose.
- 2. Countries which have a solid PRTR system should report the third cycle of the NBB by the end of 2014/beginning 2015 at the latest through PRTR, taking into account the need to provide as much as possible the supplementary data to cover all the pollution sources and not only those reported through PRTR.
- 3. Countries which do not have a PRTR system should continue to report the NBB by the end of 2014/beginning 2015, at the latest, while every effort should be made to take into account the river basin approach where appropriate in order to ensure a harmonized geographical coverage of pollutant loads and to enhance comparison at the regional level.
- 4. The NBB data should be uploaded in the new web-based NBB system, currently under development. The NBB update should include also an assessment of existing hotspots with the view to report progress achieved in their improvement or elimination. The Secretariat will provide also support to countries to consider reporting pollutant loads from diffuse sources.
- 5. The draft user requirement specifications for the web-based NBB info system presented in document UNEP(DEPI) MED WG 393/3 were generally found to be suitable. The meeting highlighted the need to align, to the extent possible, the NBB and PRTR infrastructure in a cost effective manner.
- 6. Additional comments on the user requirements document UNEP(DEPI) MED WG 393/3 should be sent to the Secretariat by 15 and 30 April 2014, at the latest, including the code list for the administrative region and river basin.
- 7. The timeframe for the web-based NBB info system development is between April 2014 and January 2015. The system will be piloted by September 2014 and will be made available to Countries to upload data by November-December 2014 or January 2015, at the latest. Countries are encouraged to participate in the testing exercise of the web-based NBB in order to provide their inputs with the view to ensure a user friendly NBB info system.
- 8. NBB information system shall be designed to provide public visibility/downloaded data-based on SEIS principles, as agreed by COP 18. Pending relevant specific Decision of the UNEP/MAP decision making bodies, the specific subset of data may

not be made available to others. The meeting asked the Secretariat to contact EEA to inquire about their experiences regarding policies for accessibility of aggregated data to all users and the confidentiality level applied concerning disaggregated data.

Regional reporting requirements of Regional Plans

- The meeting reviewed the proposed elements for reporting regarding the implementation of the regional plans presented in document UNEP(DEPI) MED WG 393/5.
- 10. The meeting requested the Secretariat to conduct an in-depth analysis of the reporting requirement and submit a proposal for discussion and agreement. The proposal should have a list of ranked reporting indicators based the following elements:
 - The indicators related to those measures of the Regional Plans which are legally binding over those that are not strictly legally binding.
 - Relevant ECAP monitoring indicators
 - Sources indicators
 - Management action indicators
- 11. With regards to the regional plans on the POPs, the Secretariat should use the information provided to the Stockholm Convention which is submitted online by its Contracting Parties and is open to the public. The SCP RAC should play a central role in accessing and analyzing these reports in cooperation with the Secretariat. With regards to the Regional Plan on Mercury, there is a need to ensure coherence with the Minamata Convention once in force in order to streamline the regional and global requirements as appropriate.
- 12. The Secretariat should develop a paper on how the reports and the information provided by the countries will be used to enhance and tailor the technical assistance to the Countries in need to overcome any difficulties faced during the implementation of the regional plans.
- 13. The Secretariat should also include in the above analysis the reporting requirements regarding the other pollution-related Protocols of the Barcelona Convention in particular the Dumping Protocol that is expected to enter soon into force.
- 14. The indicators addressing the bathing water quality criteria should consider Ecoli and Intestinal Enterococci parameters.
- 15. Finally the meeting requested the Secretariat to streamline the Regional Plan reporting indicators with the NAP follow-up and reporting indicators to the extent possible. A task force composed of representatives from France, Spain, Morocco and Slovenia will lead the work of the Secretariat to define a restricted list of aggregated indicators to serve reporting on both the NAPs and Regional Plans.

Mercury and decontamination best practices guidelines

16. The meeting appreciated the work done for the preparation of this document (UNEP(DEPI) MED WG 393/7) to facilitate the implementation of the Regional Plan on mercury adopted by COP 17 in 2012, Paris, France that reflected the discussion held at the 2013 MED POL FP meeting.

- 17. The meeting agreed that in spite of the current and expected further developments within Minamata Mercury Convention, it is important to start the implementation of measures provided for in the Regional Plan as most are legally binding and should be complied with by 2020, at the latest, by a considerable number of Contracting Parties. In this respect, the utilization of draft guidelines for this purpose would be a step in the right direction, in particular with regards to two main mercury issues identified in the Mediterranean: chlor-alkali plants and old mines.
- 18. The meeting also agreed that in case relevant global standards are agreed in the framework of Minamata Convention, including the materials under preparation by the governments of Japan and Spain, before the UNEP/MAP mercury guidelines are submitted officially to MEDPOL FP meeting in 2015, the Secretariat will work to revise them in order to ensure harmonization as appropriate.

Mid term evaluation of NAP/SAP implementation

- 19. The Meeting appreciated the efforts made to assess the implementation of NAP/SAP, in spite of data and information gaps. However, it expressed concern and highlighted the need for consistent and homogeneous data in order to obtain reliable trends and conclusions at the regional level.
- 20. Attention was drawn with regards to some data used by the Secretariat concerning solid waste for one country. The use on priority basis of national sources of information, and as appropriate, the direct contact with respective MEDPOL Focal Points was strongly recommended including data which are not collected and reported in the framework of UNEP/MAP-MEDPOL programme.
- 21. The meeting generally appreciated the report addressing policy/regulatory and technical aspects of SAP/NAP implementation, and highlighted the need to revisit its recommendations and conclusions more in depth in the future regional meetings, such as:
 - Inconsistency of data due to the lack of coordination between countries, e.g. some countries report data covering all hydrological basin areas discharging into the Mediterranean while other countries only reported regarding coastal areas.
 - The need to prioritize the sectors and substance with the view to focus on those which are the most problematic and show an increase on pollution trends.
 - The need to assess the effectiveness of capacity building activities in the future to achieve intended goals and outcome oriented.
- 22. The meeting, while emphasizing the shortcomings of the assessment due to data gaps, recommended that in the future such assessment should be conducted by the Countries with support from the Secretariat.
- 23. Finally the meeting acknowledged the immense progress made compared to 10-15 years ago with regards to the national legal/regulatory/policy framework and reporting capabilities on pollution reduction and control in the southern and eastern Mediterranean Countries taking into account that the starting point was not the same for all Mediterranean Countries and to draw the attention of the Secretariat to the fact that concrete pollution reduction measures in the Mediterranean area is presented in

- an unbalanced manner among the northern, eastern and southern countries and requested the Secretariat to highlight this progress in a particular manner in the report
- 24. The meeting thanked the UFM representative for the presentation and the reports prepared on the midterm evaluation of the implementation of the investment portfolio of the NAPs (UNEP(DEPI)MEDWG393/Inf 4) highlighting that this is the first effort made to assess the extent to which projects identified in the NAPs have secured funding and implementation.
- 25. Acknowledging the very good cooperation between UfM and UNEP/MAP following the endorsement by COP 18 of the MoU signed by both Secretariats, the meeting pointed out that there is room for further synergy, and highlighted the need to better streamline the work of UFM with UNEP/MAP as the regional policy making body on marine and coastal pollution prevention and control. In that sense UNEP/MAP being responsible for the policy on reporting should be coordinating any reporting requirement and assessment with other organizations.
- 26. Several Countries requested additional time for validating and clearing the reports prepared by UfM stressing that no publication should be made if such reports were not cleared by the respective countries. It was agreed to send inputs and comments to UfM Secretariat by 15 April 2014, at the latest.

NAP Update guidelines

- 27. The meeting reviewed the proposed draft guidelines, and following general discussions, the Secretariat prepared a revised version taking into account the following elements:
 - A closer linkage between ECAP-GES and Regional Plans targets in the framework of SAP-MED.
 - The need to take into account the specificities of Countries that are in different phases for the preparation of programmes of measures for all 11 ECAP ecological objectives.
 - The need to better link the capacity building programmes and investment needs components of NAPs implementation, which require important external resources, with the work carried out in the framework of H2020 Initiative and UfM.
 - The need for Inputs and comments with regards to Annexes on criteria for assessment of hotspots, NAP follow-up and reporting indicators, NBB guidelines, prioritization of sectors and pollutants criteria, which should be sent to the Secretariat by 15 April 2014. Based on inputs received, the Secretariat should prepare revised versions of Annexes for consideration at future meetings of MED POL FP according to the timetable presented below.
- 28. Following conclusions of discussions on NAP update guidelines, the meeting generally endorsed the guidelines in principle, with the view to support the countries to start the process of NAP update as early as possible. The annexes to the guidelines will be sent to the countries once approved by the focal points, hopefully before the end of 2014.
- 29. The Secretariat should prepare an Annex to the guidelines to provide information on potential timetable of activities at regional and national levels for updating the NAPs.

30. The Secretariat should prepare a glossary of all the terms used in the NAP update quidelines.

Next steps - Timetable

31. Based on the proposal by the Secretariat, the following calendar of activities at national and regional levels has been generally agreed:

At the national level

- The Secretariat should send the guidelines for updating the NAPs in English and French to all the countries.
- The countries in consultation with the MED POL Focal Points should start the work and undertake the steps to formally initiate the NAP update process between April to June 2014 and inform the Secretariat accordingly.
- Based on the above, and in parallel, the Secretariat should prepare the ToRs for financial and technical assistance directly to the countries, as appropriate, and the ToRs for recruiting the regional experts to support countries in the implementation of different aspects of the guidelines. Efforts will be made by the Secretariat to mobilize external resources for this purpose. The new full-time expert post will provide direct assistance to the countries during the process for updating the NAPs, in particular with regards to project fiches.

At regional level

- The Secretariat should continue the work for finalization of regional criteria on hotspots, and sensitive areas, prioritization of sector/contaminants/NBB update, cost benefit analysis, indicators and criteria for project prioritization.
- In view of the above, the following regional meetings will be held:
 - 16-17 June 2014, Ankara: Meeting to be held in the framework of the SEIS project will offer good opportunities to address issues related to NBB/PRTR (geographical coverage, provide/check the data to design the web based NBB system based on user requirement specifications agreed in principle by the current meeting) and above all on the list of common indicators.
 - October/November 2014: Meeting to be organized in the framework of the MedPartnership project to be used to address the hotspots and sensitive areas list, priority sectors and priority contaminants as well as project priority criteria.
 - February/May 2015: There are two possible options:(i)Adhoc meeting to exchange experience regarding NAP update process and midterm outcome; or (ii) allocate a full day at the MED POL FP meeting to discuss this matter (April/May 2015). The latter meeting will formally approve as appropriate the NAP update guidelines together with the annexes. The meeting could also recommend that this guidelines could be used by the entire MAP system as a model (with the necessary specifications and adjustment to fit the subject) to prepare the programmes of measures for the other ecological objectives in the future.
 - Regarding cost benefit of measures analysis, the Secretariat should link its work with the work undertaken by Blue Plan which has established an

- interaction with the countries as well as with the related deliverables under the MSFD WG on socio economic analysis.
- After the MAP FP Meeting a final workshop on NAP update will be held to conclude and share experiences.
- Side event at COP and poster publications on updated NAPs.
- 32. The meeting recommended using INFOMAP groupware system to create the opportunity to the countries to share whatever information and experiences they might have regarding NAP update and/or programmes of measures. Details on how to use the system will be sent by the Secretariat to the countries.
- 33. The meeting requested the Secretariat to present at the next MED POL FPs Meeting the indicative cost of meetings and other activities, including consultancies at regional level, as well as the planned budget to support the Contracting Parties where appropriate to update the NAPs.

ANNEX IV

GUIDELINES

FOR

UPDATING NATIONAL ACTION PLANS

FOR THE IMPLEMENTATION OF
THE LBS PROTOCOL AND ITS REGIONAL PLANS
IN THE FRAMEWORK OF SAP-MED
TO ACHIEVE GOOD ENVIRONMENTAL STATUS
FOR POLLUTION-RELATED ECAP ECOLOGICAL OBJECTIVES

TABLE OF CONTENTS

MED	DITER	RANEAN ACTION PLAN	1
	E-mai	l: nantoniou@environment.moa.gov.cy	2
ABB	BREVI	ATIONS	2
NOT	E BY	THE SECRETARIAT	4
1.		BACKGROUND	6
	1.1 1.2 1.3 1.4	The Strategic Action Programme to Combat Pollution from Land- Based Sources	6 6
2.		THE NAP UPDATING PROCESS	10
3.		INSTITUTIONAL SET-UP OF THE NAP UPDATING PROCESS	12
	3.1 3.2 3.3	Institutional Arrangements	12
	3.4 3.5	and Processes Timeline for Completion Approval and Endorsement	14
4.		METHODOLOGY FOR THE NAP UPDATING PROCESS	15
	4.1 4.2 4.3	Assessing the NAP Midterm Implementation Benchmark Defining Quantifiable Objectives, and as appropriate, Operational Targets Identifying Gaps/Issues	19 20
	4.4 4.5 4.6 4.7	Prioritizing Issues and Identifying Potential Measures Selecting the Programme of Measures for Pollution Prevention and Control. Developing the NAP Implementation Follow-up and Reporting Plan Drafting the NAP	21 23
5.		TECHNICAL ASPECTS OF THE NAP UPDATING PROCESS TO BE DEVELOPED IN CONSULTATION WITH THE CONTRACTING PARTIES	
ANN	IEX A	28	
	Requir	rements of the Ecosystem Approach targets and Regional Plans in the framework of SAP-MED	28
ANN	IEX F	36	
	Inform	ation for Developing and Drafting the NAP	36
ANN	IEX G	41	
	Refere	nce information on technical guidelines produced by UNEP/MAP for selecting management options for pollution prevention and control	41

ABBREVIATIONS

ACCOBAMS Agreement on the Conservation of Cetaceans in the Black Sea

Mediterranean Sea and Contiguous Atlantic Area

BAT Best Available Techniques
BEP Best Environmental Practices
BOD₅ Biochemical Oxygen Demand
COP Conference of the Parties

DDT Dichlorodiphenyltrichloroethane

ECAP Ecosystem Approach

EEA European Environment Agency

E-PRTR The European Pollutant Release and Transfer Register
EU MSFD European Union Marine Strategy Framework Directive

FAO Food and Agriculture Organization

GEF Global Environment Facility
GES Good Environmental Status

GFCM General Fisheries Commission for the Mediterranean

GPA Global Programme of Action

H2020 Horizon 2020 initiative

ICZM Protocol Protocol on Integrated Coastal Zone Management in the

Mediterranean

LBS Protocol Protocol for the Protection of the Mediterranean Sea against Pollution

from Land-Based Sources and Activities

MAP Mediterranean Action Plan

MEHSIP Mediterranean Partnership Programme
MEAs Multilateral Environmental Agreements

NAPs National Actions Plans

NBB National (Baseline) Budget of Pollutants

NGO Non-Governmental Organization
NIPs National Implementation Plans
NSC National Steering Committee
PoM Programme of Measures
POPs Persistent Organic Pollutants
RACs Regional Activity Centres

SAICM Strategic Approach to International Chemicals Management

SAP BIO Strategic Action Plan for the Conservation of Biological Diversity in the

Mediterranean

SAP MED Strategic Action Programme to combat pollution from land-based

sources

SCP Sustainable Consumption and Production
SEIS Shared Environmental Information System

TC Technical Committee

TDA Transboundary diagnostic analysis

TPB Toxic, Persistent and Liable to Bioaccumulate

UfM Union for the Mediterranean

WWTP

Wastewater treatment plant

Note by the Secretariat

The formulation, for the first time in 2004-2005, of National Actions Plans for protection of the Mediterranean Sea from land-based sources marked a significant step by the Contracting Parties towards the implementation of the LBS Protocol and the Barcelona Convention and the respective Strategic Action Programme to combat pollution from land-based sources (SAP-MED).

The process for preparation of the NAPs was supported by a set of guidelines, presented as part of a regional training workshop organized in Izmit, Turkey in 2004. These documents addressed several aspects including preparation of national baseline budget of pollutants; introduction of institutional arrangements for preparation of the NAPs; promotion of public participation and development of economic instruments.

Further to COP 18 Decisions in Istanbul, Turkey in 2013, and as a follow-up to Decision IG 18/X adopted by COP 16 in Almeria, Spain in 2008, the Contracting Parties were requested to initiate the process of updating their NAPs with the view to achieve good environmental status through implementation of the LBS Protocol and Regional Plans.

In order to ensure, to the extent possible, coherence and harmonization of structures and contents of the updated NAPs, and in view of supporting the sound identification of priorities and realistic selection of national measures, and where appropriate national targets, it is recommended to put in place processes and approaches to guide all Countries in a harmonized manner. In this context, there is a need to revisit the NAP guidelines that were discussed and approved in Izmit, Turkey in 2004, and to update them taking into account new developments in particular the adoption of GES and ecological objectives 5, 9 and 10 targets related to pollution and marine litter as well as the 10 regional plans adopted in the framework of Article 15 of the LBS Protocol. The updated guidelines can be also used as an opportunity to use up-to-date principles as well as tools of policy analysis and prioritization.

The "Guidelines for Updating National Action Plans for the Implementation of the LBS Protocol and its Regional Plans in the Framework of the SAP-MED to Achieve Good Environmental Status for Pollution-Related ECAP Ecological Objectives" represents a further substantive development of the 2004-Izmit Guidelines. It attempts to reflect and capture the new spirit and dimensions stemming from the important momentum that MAP and the Region are experiencing through stronger regional governance and intensified efforts by several actors towards pollution prevention and control of the Mediterranean Sea. Specifically, the new Guidelines consider:

- i) The findings of the midterm evaluation of NAP/SAP- MED implementation (2005-2012), and lessons learned, which demonstrate great successes as well as serious gaps towards achieving 2010 and 2025 SAP-MED/NAP and H2020 initiative to "de-pollute the Mediterranean by 2020".
- ii) Additional commitments of binding and non-binding measures taken by the Parties at global, regional and national levels such as the 10 LBS Protocol regional plans adopted in 2009, 2012 and 2013 by COP 16, 17 and 18, ECAP targets, new Mercury Convention, UNEP/GPA, H2020, EU-MSFD, SAICAM, New POPs under the Stockholm Convention, UNEP/MAP Barcelona Offshore Action Plan and SAP BIO update.
- iii) Several ongoing policy preparation processes at national level addressing pollution prevention and control such as NIPs (Stockholm Convention), SCP

Action Plans, ICZM national plans (ICZM Protocol) and enhanced national coordination for hazardous wastes and chemicals recently promoted by UNEP, as well as the process related to preparation of programmes of measures under EU directives with a particular focus on MSFD and the Water Framework Directive.

iv) The specificities of each Contracting Party to be captured in individually-tailored NAPs that meet the needs of the Party; building on existing relevant work and assessments and not in isolation of existing social, economic and environmental policies and actions. This is in particular valid for a considerable number of Contracting Parties that reached an advanced phase of formulating programmes of measures covering all 11 ECAP ecological objectives vis-à-vis the three ecological objectives targeted by the NAPs.

The updated NAPs will constitute a powerful national marine pollution control and prevention policy tool that will promote strategic planning for sustainable development. The NAPs' endorsement by COP 14 drew the attention of other major actors and several donor agencies. Its implementation was the main driver for establishing the Mediterranean Partnership Programme (MEHSIP), UfM/former EuroMed H2020 initiative to de-pollute the Mediterranean by 2020, and GEF UNEP/MAP Medpartnership Project. Therefore, it is of utmost importance that the updated NAPs are developed utilizing effective participatory processes, taking into consideration the recently adopted binding measures and achieving the respective good environmental targets adopted by COP 18.

The present guidelines address in an integrated manner various aspects of the NAP preparation process such as institutional, legal, technical, follow-up and reporting, investment needs, capacity building and public participation. Specific in-depth analyses are also presented in the accompanying annexes with a view to provide technical guidance to the Countries for identification of potential measures and formulation of a programme of measures. The annexes are complemented with examples, where appropriate, addressing among others:

- i) Specific obligations and implementation timetables under the 10 Regional Plans and ECAP (Ecological Objectives 5, 9 and 10).
- ii) Updated criteria to define hotspots and sensitive areas.
- iii) Prioritization criteria of environmental issues (sectors, substances or other considerations) to be addressed in the NAP.
- iv) NBB key principles; PRTR vis-à-vis NBB
- v) Proposed set of potential indicators to follow-up and report on NAP implementation in accordance with Article 13 of the LBS Protocol.

This version of the NAP update guidelines contains the full text of annexes A, F and G. The remaining annexes (B, C, D and E) are under finalization pending review and approval by MEDPOL Focal Points meeting to be held by the end of 2014.

Guidance on cost benefit analysis and cost effectiveness of programme of measures will be developed and provided also to the Countries by the end of 2014.

1. BACKGROUND

1.1 The Strategic Action Programme to Combat Pollution from Land-Based Sources

In 1975, the Mediterranean Countries recognized the importance of protecting the Mediterranean Sea from pollution and adopted the Mediterranean Action Plan. One year later, the Barcelona Convention was endorsed. These two instruments were expanded and strengthened in 1980 with the adoption of the LBS Protocol and its amendments in 1996. These developments led in 1997 to the adoption of the Strategic Action Programme to address Pollution from Land-Based Activities (SAP-MED) funded by GEF to support the long term implementation of the LBS Protocol. The SAP-MED identified priority target categories of polluting substances and activities to be eliminated or controlled by the Mediterranean Countries through a planned timetable of pollution prevention and control measures and interventions. It is an action-oriented initiative translating the objectives of the 1995-Global Programme of Action (GPA) of UNEP into regional specific activities. The key activities addressed in the SAP-MED are linked to urban environment and to industrial activities, targeting those responsible for the release of toxic, persistent and bioaccumulative substances into the marine environment, giving special attention to persistent organic pollutants (POPs). The reduction and phasing-out of targets are formulated to take into account the needs and specificities of the region, and as appropriate, in coherence with global and regional commitments under relevant international Conventions and Programmes.

1.2 The National Action Plans

The NAPs were prepared during 2004-2005 by all Mediterranean Countries through a participatory approach in accordance with Article 5 of the LBS Protocol and aimed at operationalizing the objectives of the SAP-MED nationally. The NAPs considered the environmental and socio-economic issues, policy and legislative frameworks, and the management, institutional and technical infrastructure available in the country. The NAPs described the policies and actions on the ground that each country intended to undertake to reduce pollution in line with SAP- MED targets. They incorporated mechanisms for information exchange, technology transfer and promotion of cleaner technology, public participation and sustainable financing. Their fundamental goal was to develop and implement concrete pollution prevention and control projects that enhance economic, technological, and social development at the local level; thus making a concrete contribution towards sustainable development. The NAPs were formally endorsed by the Contracting Parties to the Barcelona Convention in the 14th Contracting Parties' meeting in Slovenia in 2005 (COP 14).

1.3 The 2004 Guidelines for Preparation of National Action Plans

In order to assist the Mediterranean Countries to elaborate National Action Plans that comply with SAP-MED commitments, UNEP/MAP-MED-POL programme developed in 2004 the "Guidelines for Preparation of National Action Plans for the Reduction of Pollution of the Mediterranean From Land-Based Sources". This guidance document was presented in March 2004 in Izmit, Turkey, as part of a workshop for preparation of Sectoral Plans and National Action Plans in the framework of the SAP- MED. It comprised four guidelines:

- i) Guidelines for preparation of National Action Plans for the Reduction of Pollution of the Mediterranean from land-based sources:
- ii) Guidelines for the preparation of the baseline budget of pollutants releases for the Mediterranean region;
- iii) Public participation in the National Action Plans (NAPs) for the strategic Action programme (SAP-MED) to address pollution from land-based activities in the Mediterranean; and
- iv) Guideline for economic instruments for the preparation of the SAP-MED/NAP to address marine pollution from land-based activities in the 12 GEF eligible countries.

The 2004 NAP guidelines presented a phase-by-phase approach for formulating the NAPs based on six steps:

- i) Undertaking national diagnostic analysis and baseline budget.
- ii) Developing national/administrative region(s) issue/impacts matrix.
- iii) Setting-up of administrative region(s) plan.
- iv) Setting-up of national sectoral plans.
- v) Formulating national action plans.
- vi) Setting-up of the national list of priority actions for 2010.

These guidelines were instrumental in developing the 2004-2005 NAPs. Their key aspect was the methodology proposed for elaborating the NAPs based on National Diagnostic Analysis designed to identify the nature and severity of problems. They also presented a system for assessing the relative importance of different impacts on the coastal areas and marine environment based on a process for scoring environmental issues with potential adverse effects on human health, marine environment, socio-economic losses and the global environment. The results of this assessment were used to help in selecting the priority issues at national and administrative region(s) levels for the final preparation of the NAP.

1.4 Rationale for Updating the NAP Guidelines

In 2008, the Contracting Parties to the Barcelona Convention adopted Decision IG 17/8 regarding NAP implementation in Almeria (Spain). This Decision, which marked ten years after the adoption of the SAP-MED and three years after endorsing the NAPs, requires Countries to "continue the implementation of NAPs endorsed in 2005 to the greatest possible extent foreseeing their revision in 2011."

Although the aforementioned obligation constitutes the basis for updating the NAPs; however, the main reason is the further development of the Barcelona Convention system. This entails implementation of the ecosystem approach with the view to achieve Good Environmental Status as well as the adoption of new legally binding measures consisting of the regional plans adopted in the context of the implementation of Article 15 of the LBS Protocol. The updated NAPs will provide the Countries with a unique opportunity for streamlining the new commitments by taking into account the following aspects:

 Streamlining ECAP objectives and targets into the updated NAPs leading to the achievement of Good Environmental Status.¹

Decision IG.20/10 "Adoption of the Strategic Framework for Marine Litter Management".
Decision IG.21/3 "on the Ecosystems Approach including Adopting Definitions of Good Environmental Status (GES) and Targets".

- Ensuring that the updated NAP includes, where appropriate, in accordance with country specificities, commitments and obligations of the regional plans and legally binding standards adopted by the Meetings of the Contracting Parties in 2009, 2012 and 2013.²
- Providing some basic principles and technical guidance for assessing existing measures vis-à-vis ECAP-GES and Regional Plans targets in the framework of SAP-MED; identification of gaps; and formulation of programme of measures and their implementation.
- Providing common updated criteria for assessing pollution hotspots and sensitive areas.
- Providing the main elements for follow-up and reporting on NAP implementation and its effectiveness through a restricted set of potential indicators with a view to undertake periodical assessments of NAP implementation on national and regional levels.
- Better promoting the NAP as an important sectorial policy tool fully reflected in the Parties' development policies, at national, regional and local levels.
- Ensuring better complementarities between NAP priorities/targets and implementation under UNEP/MAP-Barcelona Convention and its Protocols with similar commitments and obligations under relevant MEAs, and as well as, where appropriate, in synergy with relevant EU Directives, with a particular focus on EU MSFD, water-related and waste directives.
- Promoting a clear structure of the NAP covering selected priority sectors of the LBS Protocol and legally binding measures implementation (i.e. policy, regulatory, pollution prevention, control and phase-out measures, hotspot elimination, pollution monitoring, pollution assessment, enforcement, effectiveness, capacity building and investment needs).
- Ensuring a sustained participatory process of relevant stakeholders and other relevant policy processes, in particular the Horizon 2020 initiative.

These aspects present new elements which can be incorporated into the process for updating the NAPs, as far as possible, and in a coherent manner by the Countries.

² Decision IG.19/7 "Regional Plan on the Reduction of BOD₅ from Urban Wastewater".

Decision IG.19/8 "Regional Plan on the Elimination of Aldrin, Chlordane, Dieldrin, Endrin, Heptachlor, Mirex and Toxaphene".

Decision IG.19/9 "Regional Plan on the Phasing Out of DDT".

Decision IG.20/8.1 "Regional Plan on the Reduction of Inputs of Mercury".

Decision IG.20/8.2 "Regional Plan on the Reduction of BOD₅ in the food sector".

Decision IG.20/8.3.1 "Regional Plan on the Elimination of Alpha hexachlorocyclohexane; Beta

hexachlorocyclohexane; Hexabromobiphenyl; Chlordecone; Pentachlorobenzene; Tetrabromodiphenyl ether and Pentabromodiphenyl ether; Hexabromodiphenyl ether and Heptabromodiphenyl ether; Lindane;

Endosulfan, Perfluorooctane sulfonic acid, its salts and perfluorooactane sulfonyl fluoride".

Decision IG.20/8.3.2 "Regional Plan on the Phasing out of Lindane and Endosulfan

Decision IG.20/8.3.3 "Regional Plan on the Phasing out of Perfluorooctane, Sulfonic Acid, its salts and Perfluorocotane Sulfonyl Fluoride

Decision IG.20/8.3.4 "Regional Plan on the Elimination of Alpha hexachlorocyclohexane, Beta

hexachlorocyclohexane, Chlordecone, Hexabromobiphenyl, Pentachlorobenzene

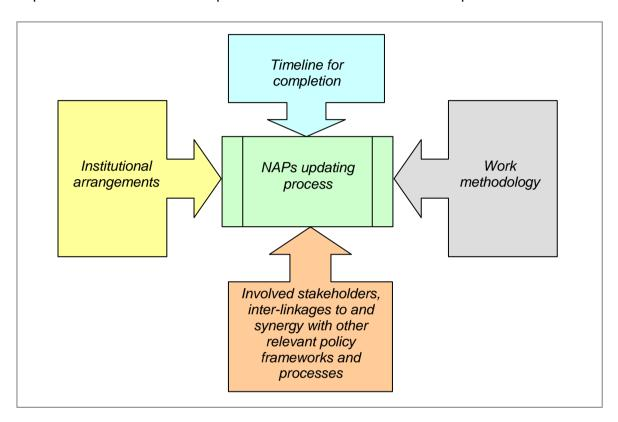
Decision IG.21/7 "Regional Plan on Marine Litter Management in the Mediterranean".

Decision IG.20/9 "Criteria and Standards for bathing waters quality".

UNEP/(DEPI)/MED WG.393/7 Annex IV Page 9

2. THE NAP UPDATING PROCESS

The principal objective of the NAP update is to identify and prioritize national programmes of measures to achieve Good Environmental Status with regard to pollution-related ecological objectives under ECAP. This update can also provide an opportunity for the Countries to develop a concrete NAP structure that covers a variety of policy, regulatory, institutional, pollution prevention, control and phase-out measures, investment needs, hotspot elimination, monitoring, enforcement, follow-up, reporting and NAP implementation cost. These aspects constitute a framework for the updated NAP.



The NAP updating process consists of a series of tasks, with clearly defined responsibilities to implement a well-defined work methodology, empowered by selected stakeholders, governed by special institutional arrangements to accomplish the updated NAP in a fixed timeframe, as shown in the following illustration.

The NAP updating guidelines address two key aspects in the development of the NAP auideline document:

- i) The "institutional" aspects of the NAP updating process consisting of:
 - Institutional arrangements.
 - Work methodology.
 - Stakeholders involved and synergy with other relevant policy processes.
 - Timeline for completion of work.
 - Mechanism for approval and endorsement.
- ii) The "methodological" aspects, or tasks and responsibilities, for undertaking the NAP updating process including:
 - Assessing the midterm implementation benchmark.

- Defining quantifiable objectives, and where appropriate, operational targets to be achieved with a view to comply with ECAP-GES and Regional Plans targets in the framework of SAP-MED.
- Identifying gaps and issues between the assessed midterm baseline and SAP- MED targets.
- Updating list of hotspots, prioritizing issues and identifying potential measures.
- Selecting specific and integrated pollution prevention and control measures to be addressed by the NAP on national, regional and local levels based on cross-cutting analyses, environmental impact, implementation timetable and cost effectiveness.
- Preparing a prioritized list of investment needs.
- Developing a NAP implementation follow-up and reporting plan.
- Developing a capacity building plan.
- Drafting the NAP document.

Details of the institutional and methodological aspects for accomplishing the NAP update are presented in the following sections. Countries formulating relevant integrated programmes of measures for implementation of the 11 ECAP ecological objectives may submit their integrated programmes of measures being the NAPs. In that respect, it is expected that all Mediterranean Countries will be in a position to prepare National Action Plans covering all 11 ecological objectives under the UNEP/MAP-Barcelona system in the future. In fact, the NAPs can be viewed as the first step for preparing programmes of measures by all Mediterranean Countries for pollution prevention and control in line with the ECAP ecological objectives and targets. To facilitate this aim, the Secretariat will organize consultations in the course of the NAPs updating process among all the Countries to promote exchange of information, carry out consultations, and where appropriate, to agree on common measures.

3. INSTITUTIONAL SET-UP OF THE NAP UPDATING PROCESS

In order to update the NAPs, a number of institutional measures need to be established by the Country in order to successfully develop a proper NAP document that captures the critical issues of relevance. In case the institutional set-up is not developed or is not adequate in the Country, the following measures are recommended.

3.1 Institutional Arrangements

Institutional arrangements are crucial elements to ensure proper coordination and organizational development of the planned activities for updating the NAP. It is recommended to build on relevant existing processes, as appropriate, in order to avoid duplication and overlapping.

The following elements regarding the institutional arrangements for the NAP updating process are recommended:

- i) A national lead agency, possibly a ministry or government agency of equivalent level, which hosts the MAP and/or MED POL Focal Point functions, would be officially assigned the "primary responsibility" for managing the NAP updating process. This agency would be given the authority to establish or activate a multi-stakeholder coordinating and stakeholder input mechanism, provide it with administrative support and ensure the integration of substantive work, as appropriate.
- ii) A high level stakeholder review committee or a national steering committee (NSC). The NSC would be responsible for planning how public and stakeholder awareness should be raised, how stakeholders will be consulted, how information should be communicated and how questions and concerns should be managed. It is recommended that the MED POL focal point is assigned either the post of secretary or of co-chair of this committee.
- iii) An executive unit or a technical committee (TC) responsible for managing the process and for carrying out the preparation and coordination work. The TC would be also responsible for identifying and establishing "thematic groups" to take the lead on technical issues, and for ensuring that links are made to existing programmes and initiatives that affect the implementation of the NAP.
- iv) Thematic groups and experts who would be brought into the project for technical tasks identified by the TC.

3.2 Work Methodology

The recommended work methodology for updating the NAP is based on the following four steps:

- i) A meeting of key Government Departments and agencies is initiated by the NAP national lead agency to establish the TC. The outcomes of this meeting would be the expected membership of the TC; an agreed strategy for stakeholder involvement; and an outline of an initial national steering committee (NSC) or equivalent body including its composition and chair.
- ii) The first meeting of the TC is convened to agree on the rules for updating the NAP. Technical aims and objectives are outlined; responsibilities for areas of NAP updating are assigned; a mechanism for stakeholder involvement is agreed; establishment of the NSC is initiated; and a project outline plan is

- developed along with estimated resources required and key players that must be involved.
- iii) Periodic briefings and meetings of the TC could be used to ensure that all members are aware of the progress being made by the thematic groups, and to review the aims and findings as they progress.
- iv) The first meeting of the NSC or initiation workshop is held to brief stakeholders on the NAP and its information requirements, rationale and objectives. The project plan for NAP updating is presented. Feedback is gathered on composition of the NSC, interests and aims of stakeholders and issues that need to be addressed. Proposed project plan for the development of the NAP is presented to the TC, finalized and communicated back to the NSC and wider stakeholder group as appropriate.

3.3 Involved Stakeholders; Inter-linkages to and Synergy with other Relevant Policy Frameworks and Processes

Many of the governmental bodies and nongovernmental organizations that had participated in the development of the initial NAP may also be involved in the NAP update process. In principle, all interested parties, including the ECAP responsible officials, should be given the opportunity to participate and to gain free access to information. The following lists some of the main groups to consider:

- Policy makers needed to ensure that the issues raised by the NAP are accorded appropriate priority in their sectoral policies, strategies and plans, and to seek further commitment from legislative bodies. In that respect, it is advisable to encourage politicians with responsibility for international environmental agreements to participate in the process in order to enhance coordinated implementation with other relevant international environmental agreements.
- Government officials needed to ensure that key staff are communicating and coordinating the necessary inputs and facilitating the implementation of actions produced by the NAPs. Consideration should be given to officials representing municipalities, environment agencies, public utilities (wastewater and solid waste), industry, agriculture and local authorities.
- Representatives from industry and commerce including trade associations and professional bodies. Examples include manufacturing industry, the agricultural sector, the power sector, the waste management industry, and other industrial concerns affected by potential measures to be included in the NAPs.
- Representatives of the private sector needed to mobilize new and additional financial resources to address priority pollution and degradation problems in partnership with public agencies.
- Community representatives including NGO groups representing civil society, including MAP partners, in order to ensure that their communities' concerns are taken on board.
- Academic and research institutions needed to address environmental issues of highly technical nature that may require specialist knowledge.
- Focal points of international conventions and initiatives needed to ensure programmatic linkages, where appropriate, to focal points of the relevant MEAs and to other Protocols of the Barcelona Convention, in particular the Dumping and Hazardous Wastes Protocols. Also needed are focal points of initiatives and institutions/organizations such as the Horizon 2020 network, Union for the Mediterranean (UfM), European Environment Agency (EEA), the SEIS Project, UNEP/MAP Regional Activity Centres (RACs), FAO, GFCM, ACCOBAMs, representatives of pollution monitoring institutions, and members of ECAP correspondent group, etc.

3.4 Timeline for Completion

The Contracting Parties should transmit their updated NAPs by COP 19.

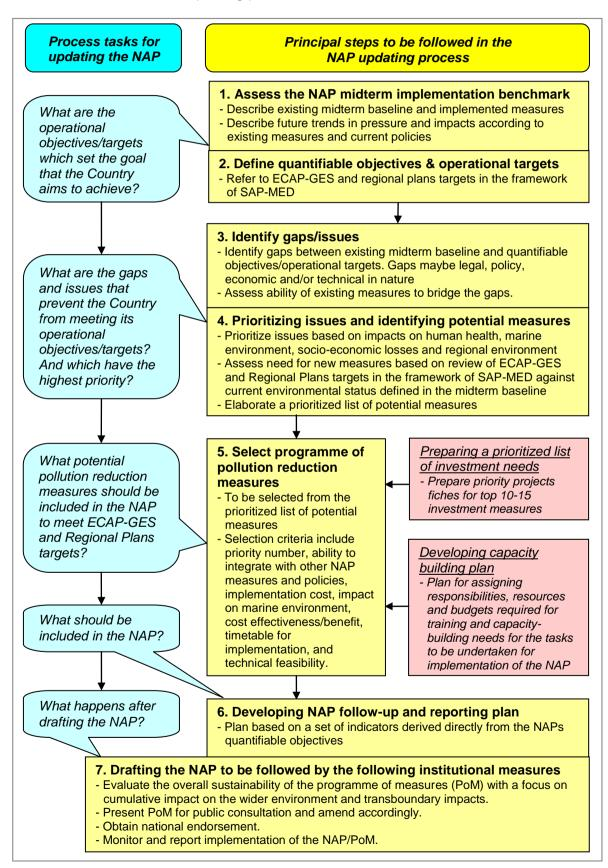
3.5 Approval and Endorsement

Once the draft NAP document has been completed, it should be endorsed by the NSC. With the view to enhance public and decision makers' awareness on the importance of the NAP and its added value, it is recommended to carry out the following tasks:

- Producing suitable communication and public relations materials which convey the contents, intentions and need for and benefits of the NAP for stakeholders.
- Establishing a consultation mechanism, with suitable commentary and explanation if necessary, to ensure that stakeholders within and outside Government are made aware of the NAP, and to gather feedback for assessment.
- Reviewing the feedback from the consultation process and adopting the NAP.
- Submitting the final version of the NAP for endorsement by the relevant national authorities (government ministers, heads of agencies, etc).
- Publishing the official version of the NAP in on the MAP and Environmental Ministry/Agency websites.
- Submitting the NAP to the Secretariat and to the Meeting of the Contracting Parties for endorsement.

4. METHODOLOGY FOR THE NAP UPDATING PROCESS

The following flow chart recommends the process tasks, principal steps and key issues to be considered in the NAP updating process.



The recommended NAP updating methodology consists of the following steps:

- 1. Assess the state of play of existing measures and the current status of marine and coastal pollution, referred to as the NAP midterm baseline.
- 2. This is followed by the performance of a gap analysis to evaluate the need for implementing additional actions to fill the gap between existing measures and status of the marine pollution with reference to the defined ECAP–GES and regional plan targets in the framework of the SAP-MED.
- 3. Gap analysis would lead to prioritization of issues and identification of potential new measures, as appropriate.
- 4. The potential prioritized measures are assessed for their technical feasibility and analyzed in an integrated manner taking into account their resulting impacts on the marine environment, implementation cost, cost effectiveness/benefit, duration for implementation with the view to develop an integrated programme of measures for inclusion in the NAP.

A practical example illustrating the process for developing pollution prevention and control measures for marine litter, including a description of the quantifiable targets, midterm baseline, gaps and the selected measures to be included in the NAP, is presented in Annex F.

Details of the recommended methodology for the NAP updating process are presented in the following sections.

4.1 Assessing the NAP Midterm Implementation Benchmark

The midterm baseline³ captures the outcomes of actions taken by the Contracting Parties in the framework of SAP- MED/NAP implementation since the initiation of this process in 2004-2005 until 2013. There is a need for the Contracting Parties to evaluate the effectiveness of these actions and existing measures vis-à-vis the long-term provisions of the SAP-MED; the legally binding provisions of the 10 Regional Plans and their timetables for implementation standards, and the GES targets of ECAP Ecological Objective 5 on eutrophication, Objective 9 on contaminants and Objective 10 on marine litter.⁴ Furthermore, there is a need to describe future trends in pressures and impacts according to the present national budget of pollutants (NBB), existing policies and measures, and their effect on the current status of the identified hotspots.

Proposed tasks and responsibilities for the thematic groups

It is expected that the main effort for assessing the midterm baseline would be the responsibility of the thematic groups. The technical committee (TC) would form these groups. However, the participation of key stakeholders in the process would be essential for obtaining reliable results. It is therefore important for the TC to identify those groups and individuals and to ensure their involvement. The following table proposes the formation of eight thematic groups to be established as appropriate in line with the specificities of each Country, and illustrates their contribution to addressing the SAP-MED sectors/pollutants.

³ The term "Midterm" is introduced as the Countries are presently half way, time wise, towards the SAP-MED targets set for the year 2025 since the adoption of the NAPs in 2005.

⁴ UNEP(DEPI)/MED ID.21/9. Decision IG.21/3 on the Ecosystems Approach including adopting definitions of Good Environmental Status (GES) and targets.

Pollutants/sectors included in	Thematic groups on municipal/urban		Thematic groups on industrial			o on Iture	on oring	
Annex (I) of the LBS Protocol	Waste water	Solid waste	Air pollution	Waste water	Solid waste	Air pollution	Group on agriculture	Group on monitoring
Urban municipal wastewater								
Urban Solid waste and marine litter								
Air pollution in urban areas								
Toxic, Persistent and Liable to Bioaccumulate (TPB)								
Heavy metals								
Organohalogen compounds (halogenated aliphatic and aromatic hydrocarbons, Chlorinated phenolic compounds and organohalogenated pesticides)								
Radioactive substances								
Nutrients and suspended solids from the food industry, livestock farming, and other industrial activities								
Hazardous wastes (obsolete chemicals, luboil and batteries)								

Members of the thematic groups may consist of legal, policy and technical experts in their fields (wastewater, solid waste and air pollution in urban or industrial setting), in addition to marine environment experts. For the agricultural thematic group, technical experts should be qualified in best environmental practices in agriculture.

Regarding the marine environment monitoring group, it may be composed of monitoring experts from the other seven groups. It is highly recommended that members of the group coordinate with the experts of the correspondence monitoring group under ECAP. The monitoring group applies an integrated approach to examine the monitoring issue vis-à-vis the sectoral approach used by the other groups. The marine environment monitoring group should fully take into account the ongoing work for preparation of the

integrated monitoring programme based on the agreed ecosystem approach indicators on eutrophication, contaminants and marine litter. The monitoring group also follows-up and reports on NAP implementation prior to presentation to the NSC for final approval.

Each thematic group describes the midterm baseline in terms of aspects related to existing legal, policy, and technical measures, in addition to the state of marine and coastal pollution as described below:

i) Legal Measures (national laws and regulations) that support:

- Implementation of measures for the prevention and control of priority substances.
- Implementation of measures provided for in the 10 Regional Plans.
- Ecosystem approach targets, monitoring requirements and any related measures.
- Phasing out inputs of substances included in Annex (I) of the LBS Protocol from land-based sources.
- Authorization and regulation of point source discharges.
- Establishment of inspection system to assess compliance.
- Application of sanctions in event of non-compliance.
- Established legal and institutional structures that support:
 - Monitoring and inspection of the inputs of the priority pollutants to the Mediterranean environment.
 - Authorization and regulation of discharges of wastewater and air emissions from industrial and urban installations.
 - Public participation in decision-making processes.
 - Public access to information.
 - Reporting of measures taken and results achieved.

ii) Economic Measures

 Use of incentive policy tools such as economic and financial instruments in support and combination with traditional pollution control and command tools.

iii) Policy Measures (National and regional policy frameworks) consisting of:

- Strategies and action plans addressing treatment and disposal of municipal sewage; reduction, recycling and composting of urban solid waste; control of levels of air pollutants in cities; reduction of point source discharges and air emissions from industrial installations; disposal of hazardous wastes; safeguarding the ecosystem and maintaining the integrity and biological diversity of species and habitats.
- Strategies that promote sustainable development, ICZM and integration of environmental protection into national development policies.
- National strategies that promote:
 - Raising public environmental awareness and supporting educational activities.
 - Capacity building to improve the scientific base, environmental policy formulation, professional human resources, institutional capacity and capability.

iv) Technical measures

 Pollution prevention, control and phase-out schemes regarding releases of SAP- MED priority substances and groups of pollutants; BAT, BEP, SCP, etc. In that respect, the National Budget (NBB) reports for 2008 and 2013 (latter in progress), which include data on pollution loads for priority substances, should be evaluated in relation to:

- The extent to which a comprehensive inventory of the existing pollution sources in each river basin/administrative region in the coastal zone has been performed:
- Classification of pollution sources into sectors according to Annex (I) of the LBS protocol;
- Identification of the potential pollution sources (point versus diffuse sources) of each pollutant targeted by the SAP;
- Quantification/estimation of the emissions/releases on the basis of the river basin/administrative region approach; and,

General guidelines on the preparation of 2013 national baseline budget of pollutants are presented in Annex B.⁵

- Use of PRTR for reporting purposes.
- Status of hotspots and sensitive areas:
 - The Contracting Parties had recognized in 2003 the list of pollution hotspots and sensitive areas in the Mediterranean. They were listed in the NAPs as priority areas for which interventions should be targeted.
 - There is a need for assessing the hotspots and sensitive areas against the updated criteria included in Annex C⁵ which fully take into account GES targets.

The thematic groups are strongly recommended to refer to the midterm evaluation of SAP- MED/NAP implementation report⁶; country profiles and fact sheets completed by UNEP/MAP MED POL with contribution from the Contracting Parties; the national country and regional reports prepared by the UfM with regards to the investment portfolio of NAP implementation⁷; national state of the environment reports prepared during the period 2003-2013; Mediterranean state of environment reports for 2009, 2011 and 2012; ECAP sub-regional reports on pollution prepared by UNEP/MAP MEDPOL in 2010-2011; the initial integrated assessment report elaborated under ECAP in 2011; the joint report EEA-UNEP/MAP on the progress of H2020; In addition to the UNEP/MAP transboundary analysis report and hotspot reports, information on pollutants' releases and trends can be found in the initial assessment, GES and targets reports prepared in the framework of the EU Marine Strategy Directive by the respective EU member countries, as well as through EPRTR.

4.2 Defining Quantifiable Objectives, and as appropriate, Operational Targets

In line with the NAP midterm baseline assessment, the Contracting Parties need to establish a set of "quantifiable objectives" and as appropriate "operational targets" for land-based sources. The aim is to achieve the ECAP–GES and Regional Plans targets in the framework of the SAP-MED. In this regard, it is noted that the SAP- MED objectives are defined based on the TDA 2003 baseline.

⁵ Presently being revised based on inputs to be provided by the Countries.

⁶ UNEP(DEPI)/MED WG.393 inf.3. Midterm Evaluation of SAP/NAP Implementation.

⁷ UNEP(DEPI)/MED WG.393 inf.4. Final Report on Update Priority Investment Projects for Protecting the Mediterranean Sea from pollution.

A comprehensive list of key commitments and obligations stipulated in the ECAP–GES and regional plans targets in the framework of the SAP-MED has been compiled in Annex A for indicative purposes and with the view to facilitate the work of the Parties (i.e. the thematic groups) when elaborating their specific quantifiable objectives and where appropriate operational targets. These requirements are classified according to policy frameworks, legal/institutional structures and pollution prevention and control measures. For each of these three headings, commitments and obligations are highlighted based on SAP- MED sector/substance, along with deadlines for achievement. In referring to these requirements, it is possible for each thematic group to define the specific quantifiable objectives and operational targets needed for the NAP updating process.

4.3 Identifying Gaps/Issues

A gap analysis is performed to define the gaps between the existing baseline,⁸ which reflects the current situation, and the desired targets that constitute the aim. This process is referred to as "baseline mapping".

Based on the list of quantifiable objectives, and where appropriate operational targets, and with reference to the elaborated midterm baseline, the thematic groups would investigate and assess the gaps between the midterm baseline and the requirements of the binding measures. This analysis would focus on:

- i) Description of the gaps and issues at the policy/legal/regulatory levels, in addition to other pollution prevention and control measures and monitoring/reporting aspects.
- ii) Description of information gaps and issues for optimal monitoring required under the ecosystem approach for Objective 5 regarding eutrophication, Objective 9 dealing with contaminants, and Objective 10 on marine litter and other LBS Protocol requirements.
- iii) Evaluation of hotspots based on the updated criteria included in Annex C⁵ with the aim to reclassify hotspots as appropriate whereby each newly classified hotspot is an issue on its own that needs to be addressed in the updated NAP.

Hence, the outcome of the gap analysis is a list of issues of legal, policy or technical nature. Since it is not possible to address all issues at the same time in the NAP, some sort of prioritization to rank from most to least important is required. Prioritization of issues and identification of potential measures derived from the gap analysis is presented in the next step.

4.4 Prioritizing Issues and Identifying Potential Measures

In this step, a systematic methodology for ranking issues and hotspots, which were identified through the gap analysis and for identifying potential measures, is presented. In principle, each sector/substance has its own gaps or issues, which maybe legal, policy or technical in nature. Different administrative region(s)/river basins will have different issues for the same sector/substance. The degree of importance of each issue will depend on its impact and the significance of that impact on aspects such as human health, the marine environment, socio-economic loss and the global environment. For the purpose of ranking issues, the revised criteria of the 2004 Guidelines are proposed in Annex D.⁹ An

⁸ With an extrapolation up to 2025 and population and economic growth.

⁹ To be revised in order to take into account regional priorities.

issue/impact matrix can be utilized in order to make the preliminary assessment of the relative importance of the different impacts on the coastal areas including marine environment. The derived issues are scored in the matrix according to their relevance to the national socio-economic and environmental priorities taking into consideration the legally binding measures, the ECAP GES targets, the SAP targets and the requirements of the regional plans. The thematic groups are encouraged to agree on the weights assigned to different sector/substances with a view to ensure consistency is assessing the required impacts

Following the prioritization process, potential measures are identified/prioritized. These measures and their programme consist of possible actions for the management of land-based activities in order to meet commitments under the ECAP-GES and Regional Plans targets in the framework of SAP-MED. The measures may take several modes of action such as technical, legislative/regulatory, economic and policy-driven. Actions that may indirectly and only over long timeframes affect environmental status, such as research activities, should be considered as supplementary and contributing to specific measure implementation.

The TC coordinates with the thematic groups for identifying appropriate programme of measures to be included in the NAP. The TC also coordinates between all actors for common intervention areas such as policy and legal issues, monitoring, enforcement and reporting. In developing the management options, the TC should focus on the SAP- MED sectoral programmes, namely:

- i) Municipal wastewater collection and treatment.
- ii) Municipal solid waste and marine litter.
- iii) Air pollution.
- iv) Toxic, Persistent and Liable to Bioaccumulate (TPB).
- v) Heavy metals.
- vi) Organohalogen compounds.
- vii) Radioactive substances.
- viii) Industrial wastewater treatment including food industry.
- ix) Agricultural activities including livestock and farming.
- x) Hazardous wastes.

The prioritized lists of potential measures are first developed on the regional level. These are collected by the TC and combined into a single list, for each region/river basin, and for all SAP sectors/substances. The regional lists are subsequently combined by the TC into a single national priority list of potential measures for all sectors/substances.

4.5 Selecting the Programme of Measures for Pollution Prevention and Control

The key objective of this phase is to select the programme of measures for pollution prevention and control from the single combined national priority list of potential measures. The purpose of this exercise is to identify the specific and integrated measures to be included in the NAP. This is accomplished by conducting cross-cutting analyses for the potential measures of national priority. Measures need to be evaluated based ability to integrate with other NAP measures and policies, implementation cost, impact on marine environment, cost effectiveness/benefit, timetable for implementation, and technical feasibility. Some of these measures will require investment projects; implementation of BAT and BEP, SCP tools; others will need updates of legal instruments, institutional structures, policy frameworks, a major revision in a national sectoral strategy, some specific actions in hotspots, improved monitoring and enforcement legislation and institutional arrangements, or even new strategies for public

participation and reporting. Reference information on these actions or management options can be found in the technical guidelines produced by UNEP/MAP and listed in Annex G.

The following factors should be considered when selecting the appropriate pollution prevention, control and phase-out and elimination measures:

- i) Details of the principal requirements under the ECAP-GES and Regional Plans targets in the framework of SAP-MED. These constitute a time-tabled list of actions that should be addressed in the NAP. These requirements (tabulated in Annex A) should be examined on a case-by-case basis. Some of these actions have past deadlines and should have been accomplished in the initial NAP. Others do not have a fixed date (as per the SAP- MED); hence the Country has some freedom in specifying a suitable deadline. Actions may be policy, legal, institutional or technical in nature. Some require substantive investment and need additional preparatory work in order to develop its investment portfolio.
- ii) Links should be made, when appropriate, to relevant national initiatives to eliminate duplication or conflict and maximize efficiency (e.g. chemicals management, waste management and disposal, pollution prevention and control, sustainable development, etc.).
- iii) Improved complementarities should be achieved between NAP implementation under the Barcelona Convention with similar commitments and obligations under other relevant MEAs.
- iv) The administrative requirements for implementation of NAP actions should be considered. For actions requiring institutional and regulatory strengthening measures, it is recommended to address mechanisms for adoption into local law, and responsibilities for implementation. Therefore, it is proposed to develop a detailed "road map" to show what measures will be required, what actors are needed and what resources are necessary. The roles and responsibilities of key players should be detailed, along with a mechanism for implementation. The role and inputs required of international organizations and financial and technical resources required should also be detailed.
- v) A sustained participatory process of relevant stakeholders should be ensured.

In order to facilitate the implementation of critical measures that require significant investments, Countries are recommended to refer to the UfM study on midterm evaluation of the implementation of the investment portfolio of NAP⁷. The study contains recommendations regarding potential investment needs in the Mediterranean Countries to comply with Regional Plans obligations and targets and as appropriate with SAP MED 2025 targets. For that purpose, Countries are recommended to (i) update the list of projects identified in the UfM study with the main information attached to each of them (i.e. location, state of progress and funding, capacity and estimation of pollutants loads or costs) and (ii) develop projects' fiches for the top 10 to 15 priority national investment projects. Each fiche should include:

- i) Project rationale.
- ii) Clear de-pollution objectives.
- iii) Investment needs.
- iv) Potential internal/external financial resources for implementation.
- v) Link to national public investment policy.
- vi) Identification of key partners (including private sector).

It is also strongly recommended that roundtable or partnership meetings with representatives from key sectors and financial institutions be convened in order to involve them as stakeholders from the outset and promote the investment process. It is the responsibility of the NSC to undertake this task. The Secretariat will collaborate with relevant partners to provide the necessary support to Countries for the selection of priority investment needs and projects' fiches development based on common and environmental sound criteria. UfM has developed a number of criteria in cooperation with UNEP/MAP⁷ that require further analysis and finalization. These will be provided to the Countries for consideration at a later stage following discussion and agreement by the MEDPOL FPs.

It has to be noted that the existing Horizon 2020 Initiative is entering into a new phase 2015-2020 which will provide funding for capacity building, technical assistance and investments to support the implementation of the NAPs. Every effort should be made at national and regional levels to maximize the effectiveness of funding for the implementation of the NAPs.

In addition, it is recommended that Countries (i.e. technical committees) formulate a plan that assigns responsibilities, resources and budgets required for implementation of the NAP programme of measures. The plan should be presented and approved by the NSC.

It is recommended that the capacity building plan addresses the following issues:

- Formation of task teams composed, whenever possible, of existing specialized institutions and agencies already appointed by relevant ministries to perform specific tasks. Representatives of academia and various other sectors may also be involved.
- ii) Identification of priority areas where current capacity and capability need to be strengthened to implement the NAP. Priorities based on the need to meet obligations and country-priority issues would be highlighted.
- iii) Timetable for implementation of training plan summarizing the principal targets contained in the training strategy, outlining specific targets, milestones and performance and outcome indicators to allow progress to be reviewed and monitored.
- iv) Cost for implementation including projected costs of training measures. Incremental costs for measures would be identified and potential sources of funding for both incremental costs and baseline costs would be noted.

4.6 Developing the NAP Implementation Follow-up and Reporting Plan

The purpose of the NAP follow-up and reporting plan is to track performance of NAP implementation; to inform stakeholders and the Secretariat on work progress and achievements made; assess effectiveness of measures taken including capacity building and technical assistance activities/plans; and propose corrective measures as appropriate.

The Secretariat will assess the information provided by the Countries on NAP implementation to identify progress made and difficulties related to NAP implementation, and to tailor country-driven assistance to overcome challenges. In addition, the Secretariat will undertake regional synopsis for contributing to the preparation of the State of the Mediterranean Environment Report.

The outcome of the NAP follow-up and reporting plan is a set of time-bound performance indicators derived from: (i) ECAP pollution monitoring indicators in accordance with Article 12 of the Convention, Article 8 of the LBS Protocol, and (ii) the sources and management actions taken. It is recommended to streamline the regional plan indicators with NAP indicators to the extent possible.

It is the responsibility of the monitoring thematic group to develop the appropriate plan needed to follow-up performance of NAP implementation. This is achieved by means of follow up indicators whereby each indicator provides a measure of the level of performance of the corresponding objective. The follow-up and reporting plan consists of:

- i) Details on type of information and data that need to be collected for each indicator (indicator fact sheet).
- ii) Frequency for collecting the relevant information and data that can assist in evaluating performance of NAP implementation.
- iii) Responsibility for collecting and analyzing collected information and data.
- iv) Responsibility for reporting the findings on the indicators.
- v) The Parties to whom the results of the indicators should be provided, with specific details on:
 - Public access to NAP implementation indicators.
 - National information system established or updated based on the SEIS principles.

The monitoring group derives the indicators from approved targets, and incorporates the state indicators already developed for the ECAP operational objectives. The monitoring group provides guidance for each indicator regarding:

- i) The required data and information;
- ii) Where this information can be found; and
- iii) Responsibility for data collection and analysis.

The monitoring group obtains approval of the TC and the NSC for the follow-up and reporting plan. The monitoring group coordinates with the Lead Agency for approval of the guidance notes for collection and analysis of information needed for the indicators. The monitoring group also coordinates with the Lead Agency for the development of the reporting mechanism on work progress and achievements made.

A proposed list of restricted indicators to be used for NAP implementation follow-up and reporting to the Secretariat is included in Annex E.¹⁰ The Lead Agency is delegated with the responsibility for information collection and data analysis. The reporting frequency is yearly with a midterm evaluation in 2020 and final evaluation in 2025.

4.7 Drafting the NAP

The objective of this step is to produce a draft NAP document which is ready for distribution and discussion with relevant stakeholders. The TC is responsible for drafting the NAP document and for coordinating with the NSC for review and approval. The TC could draw on assistance from consultants, external experts and organizations if necessary.

The following points need to be considered during the drafting of the NAP document:

- i) The NAP should be presented as a policy tool at national, regional and local levels, fully reflected in the national policy documents.
- ii) The NAP should be developed as a solid communication tool for reach out to government officials and the public.
- iii) It is useful to present a clear structure of the NAP covering all aspects of implementation of the LBS protocol (i.e. policy, regulatory, pollution prevention,

Annex E is being revised in cooperation with a task force composed of some Contracting Parties and narrowed down in order to develop a list of restricted set of indicators including inter alia relevant ECAP pollution and litter monitoring indicators as well as regional plans reporting indicators.

- control and phase-out measures, hotspot elimination, monitoring, assessment and enforcement), and regionally legally binding measures to achieve Good Environmental Status.
- iv) A logical framework matrix may be useful to show clearly what steps must be taken to implement a proposed option, and what actions and resources are needed to make them possible. The log frame, illustrated in Annex F, should address the following points:
 - Quantifiable objective/operational target and timetable for implementation.
 - SAP- MED area(s) where reduction will take place linked to the ECAP objectives and targets, and the relevant Regional Plan/Standards.
 - Measure/activity cost.
 - Leading institution and other stakeholders/partners and institutions involved.
 - The reduction tracking method/monitoring (NBB, PRTR, and marine pollution monitoring).
 - Capacity building needs.
 - Indicators to measure performance.
 - Monitoring tracking method.
 - Risks and assumptions.
- v) A NAP document may include the following main topics:
 - Summary of achievements made in the initial NAP and challenges facing implementation of the updated NAP.
 - Assessment of the midterm implementation benchmark.
 - Quantifiable objectives or national targets.
 - Gaps analysis and identification and prioritization of issues.¹¹
 - Priority measures/programmes of measures for the National Action Plan and timetable for implementation of measures.
 - Capacity building and technical assistance plan.
 - NAP implementation financial sustainability plan.
 - NAP implementation follow-up and reporting system plan.
 - Public information, awareness raising and education plan.
 - Revised list of hotspots and sensitive areas.
 - List of investment needs with analysis of coherence between them and ECAP, regional plans and, as appropriate, SAP targets, and with 10 to 15 summary project fiches on priority investment measures.

Annex F contains detailed outline and guidance information for drafting the updated NAP.

¹¹ In case of past legally binding targets not met, more detailed actions to get in conformity will be described

UNEP(DEPI)/MED WG.393/7 Annex IV Page 26

5. TECHNICAL ASPECTS OF THE NAP UPDATING PROCESS TO BE DEVELOPED IN CONSULTATION WITH THE CONTRACTING PARTIES

Updating of some of the technical aspects of the NAPs will require further elaboration in consultation with all Contracting Parties. These include:

- Criteria for selection and validation of identified hotspots and sensitive areas.
- Criteria proposed for prioritizing sectors, substances and other environmental considerations.
- Considerations for future regional plans in the framework of art. 15 of the LBS Protocol.
- UfM developed a number of criteria in cooperation with UNEP/MAP with regards to project prioritization.⁷ Such criteria require further analysis and finalization by the Contracting Parties.
- Guidelines/criteria for NBB development from point and diffuse sources.
- Guidelines on cost benefit analysis of measures.
- Common indicators for NAP follow up and reporting.

The above criteria/guidelines/indicators will be developed by the Secretariat and submitted for consideration and approval by the MEDPOL Focal points as early as possible for use in the NAP updating process.

ANNEX A

Requirements of the Ecosystem Approach targets and Regional Plans in the framework of SAP-MED

This Annex includes a list of the requirements and obligations to be fulfilled by the Contracting Parties for implementation of their National Action Plans (NAPs).

These requirements were derived from the following measures:

- a) Strategic Action Programme (SAP-MED), 1997.
- b) Decision IG.19/7 "Regional Plan on the Reduction of BOD₅ from Urban Wastewater".
- c) Decision IG.19/8 "Regional Plan on the Elimination of Aldrin, Chlordane, Dieldrin, Endrin, Heptachlor, Mirex and Toxaphene".
- d) Decision IG.19/9 "Regional Plan on the Phasing Out of DDT".
- e) Decision IG.20/8.1 "Regional Plan on the Reduction of Inputs of Mercury".
- f) Decision IG.20/8.2 "Regional Plan on the Reduction of BOD5 in the food sector".
- g) Decision IG.20/8.3.1 "Regional Plan on the Elimination of Alpha hexachlorocyclohexane; Beta hexachlorocyclohexane; Hexabromobiphenyl; Chlordecone; Pentachlorobenzene; Tetrabromodiphenyl ether and Pentabromodiphenyl ether; Hexabromodiphenyl ether and Heptabromodiphenyl ether; Lindane; Endosulfan, Perfluorooctane sulfonic acid, its salts and perfluorooactane sulfonyl fluoride".
- h) Decision IG.20/8.3.2 "Regional Plan on the Phasing out of Lindane and Endosulfan
- i) Decision IG.20/8.3.3 "Regional Plan on the Phasing out of Perfluorooctane, Sulfonic Acid, its salts and Perflourocotane Sulfonyl Fluoride
- Decision IG.20/8.3.4 "Regional Plan on the Elimination of Alpha hexachlorocyclohexane, Beta hexachlorocyclohexane, Chlordecone, Hexabromobiphenyl, Pentachlorobenzene
- k) Decision IG.20/9 "Criteria and Standards for bathing waters quality".
- Decision IG.20/10 "Adoption of the Strategic Framework for Marine Litter Management".
- m) Decision IG.21/3 on the Ecosystems Approach including Adopting Definitions of Good Environmental Status (GES) and Targets.
- n) Decision IG.21/7 "Regional Plan on Marine Litter Management in the Mediterranean".

The requirements are categorized into three groups:

- a) Policy framework.
- b) Legal instruments and institutional arrangements.
- c) Pollution prevention and control measures.

For each of these groups, the requirements are further classified into the following SAP-MED sectors, along with its origin in [brackets]:

- a) Urban environment
- b) Industrial development
- c) Physical alterations and destruction of habitats
- d) Monitoring and inspection
- e) Capacity building
- f) Public participation
- g) Reporting.

	ctor tance	Policy Requirements of ECAP and Regional Plans Targets in the framework of the SAP-MED	Timetable
	ent	Promotion of separate collection of rain waters and municipal wastewaters [SAP- MED Requirement]	Not specified ¹²
	Treatme	Promotion of reuse of treated effluents for the conservation of water resources [SAP- MED Requirement]	Not specified ¹²
	Municipal Wastewater Treatment	Limit concentrations of key nutrients in the marine environment to levels which are not conducive to eutrophication ¹³ [ECAP Requirement]	2015
	cipal Wa	Prevention of direct and indirect effects of nutrient over- enrichment in the marine environment [ECAP Requirement]	2015
	Muni	Ensuring that water quality in bathing waters and other recreational areas does not undermine human health [Regional Plan Requirement]	2015
onment		Minimization of impacts related to properties and quantities of marine litter in the marine and coastal environments ¹⁵ [Regional Plan Requirement]	2015
Urban Environment		Control of impacts of litter on marine life to the maximum extent practicable [Regional Plan Requirement]	2015
Urba	ıste	Reduction of fraction of plastic packaging waste that goes to landfill or incineration [Regional Plan Requirement]	2019
	Solid Waste	Ensuring adequate urban sewer systems, WWTP and waste management systems to prevent run-off and riverine inputs of Marine Litter [Regional Plan Requirement]	2020
		Application of cost effective measures to prevent any marine littering from dredging activities [Regional Plan Requirement]	2020
		Urban solid waste management is based on reduction at source with the following waste hierarchy: prevention, re-use, recycling, recovery, and environmentally sound disposal [SAP- MED Requirement]	2025
	Air Pollution	Promotion of traffic management that prioritize the use of public transport [SAP- MED Requirement]	Not specified ¹²

12 Deadline is not specified in the SAP.

¹³ Concentrations based on local hydrological, chemical and morphological characteristics of the un-impacted marine region.

¹⁴ Based on concentrations of intestinal enterococci.

¹⁵ Measured based on trends in amounts of litter in the water column, including micro-plastics, and on seafloor

¹⁶ Measured based on trends in the amount of litter ingested by or entangling marine organisms, especially mammals, marine birds and turtles.

	ctor tance	Policy Requirements of ECAP and Regional Plans Targets in the framework of the SAP- MED (continued)	Timetable	
ment	ls (Hg, etallic	Application of BAT and BEPs for environmentally sound management of POPs [Regional Plan Requirement]	Deadline passed ¹⁷	
evelop	Heavy Meta o), Organom Compounds	Concentration of priority ¹⁸ contaminants in biota, sediment or water is kept within acceptable limits [SAP- MED Requirement]	Not specified ¹²	
Industrial Development	POPs, Heavy Metals (Hg, Cd, Pb), Organometallic Compounds	Minimization of effects of released contaminants to the marine environment such as not to give rise to acute pollution events [ECAP Requirement]	2015	
lno	POF Cd	Prevention of acute pollution events and minimization of their impacts [ECAP Requirement]	2015	
Alteration	ction of	Safeguard of the ecosystem function and maintenance of the integrity and biological diversity of species and habitats [SAP- MED Requirement]	Not specified ¹²	
Con	Support, promotion and facilitation of programmes of assistance in pollution control and reduction in the area of scientific, technical and human resources [SAP- MED Requirement]		Not specified ¹²	
Capacity Building		Support, promotion and facilitation of capacities to apply, develop and manage access of cleaner production technologies as well as Best Available Techniques (BAT) and Best Environmental Practices (BEP) [SAP- MED Requirement]	Not specified ¹²	
		Facilitation of public access to scientific knowledge and activities for protection and management of the environment [SAP- MED Requirement]	Not specified ¹²	
		Mobilization, participation and involvement of major actors concerned in protection and management of the environment (local and provincial communities, economic and social groups, consumers, etc.) [SAP- MED Requirement]	Not specified ¹²	
	Enhancement of public awareness and education of po and involvement of various stakeholders with regard to litter management including activities related to prevent promotion of sustainable consumption and production [Regional Plan Requirement]		2015	
		Seek direct cooperation with other Contracting Parties, with assistance of the MEDPOL or competent international and regional organizations, to address trans-boundary marine litter cases [Regional Plan Requirement]	As appropriate	
		Provision of information to the public about bathing water quality and implemented management measures [Regional Plan Requirement]	2016	
Reporting provi		Application of a unified reporting system for implementing the provisions of the Barcelona Convention, the Protocols, the SAP-MED, the Regional Plans and ECAP objectives [SAP-MED Requirement]	Not specified ¹²	

¹⁷ Deadline specified in the binding measure precedes the date of this document.
18 Priority contaminants as listed under the Barcelona Convention and LBS Protocol.

Sec Subs		Legal Requirements of the Regional Plans in the framework of the SAP- MED	Deadline
	Municipal Wastewater Treatment	Adopt emission limit values (ELV) for BOD5 in urban wastewater after treatment in accordance with the requirements of the "regional guideline on the reduction of BOD5 from urban waste water" [Regional Plan Requirement]	2015 or 2019 ¹⁹
nment	Municipal Trea	Enforce the adopted ELVs by monitoring discharges from municipal wastewater treatment plants into the environment [Regional Plan Requirement]	2015 or 2019 ¹⁹
Urban Environment	Vaste	Adopt preventive measures to minimize inputs of plastic in the marine environment ²⁰ [Regional Plan Requirement]	2017
Ď	Solid Waste	Enforce measures to combat illegal dumping including littering on beaches and illegal sewage disposal in coastal zones and rivers [Regional Plan Requirement]	2020
	Air Pollution	Improve processes for inspection and maintenance of vehicles and renovation of the oldest vehicles [SAP- MED Requirement]	Not specified ¹²
	Pb), s	Prohibit and/or take legal and administrative measures necessary to eliminate the production and use, import and export of POPs and their wastes [Regional Plan Requirement]	Deadline passed ¹⁷
Industrial Development	Metals (Hg, Cd, Pb), tallic Compounds	Prohibit the installation of new Chlor alkali plants using mercury cells and vinyl chloride monomer production plants using mercury as a catalyst [Regional Plan Requirement]	Deadline passed ¹⁷
Industrial D	POPs, Heavy Me Organometalli	Adopt National ELVs for mercury emissions based on values included in the "regional plan on the reduction of inputs of mercury" from other than Chlor Alkali industry ²¹ [Regional Plan Requirement]	2019
	PO	Cease releases of mercury from the activity of Chlor alkali plants [Regional Plan Requirement]	2020

_

¹⁹ Depending on national circumstances and respective capacities.

Measures may include "Extended Producer Responsibility", "Sustainable Procurement Policies", "Voluntary Agreements with Retailers and Supermarkets", fiscal and economic instruments", establishment of [mandatory] deposits, return and restoration systems, and establishment of procedures and manufacturing methodologies.

Chemical industries using mercury catalysts, batteries industry, non-ferrous metal industry, waste treatment, incineration plants.

Sector Substance	Legal Requirements of the Regional Plans in the framework of the SAP- MED (continued)	Deadline
	Establish a monitoring programme of the inputs of priority pollutants identified in the SAP- MED and of the quality of the marine environment [SAP- MED Requirement]	Deadline passed ¹⁷
	Establish systems of inspection to ensure compliance with conditions laid down in the authorizations and regulations [SAP- MED Requirement]	Deadline passed ¹⁷
	Establish a permanent river water quality/quantity register [SAP- MED Requirement]	Deadline passed ¹⁷
Monitoring and Inspection	Monitor releases of mercury into water, air and soil in order to verify compliance with the requirements [Regional Plan Requirement]	2015
	Monitor discharges from municipal wastewater treatment plants and take necessary measures to enforce national regulations [Regional Plan Requirement]	2015 or 2019 ¹⁹
	Monitor bathing water quality ²² [Regional Plan Requirement]	2016
	Design National Monitoring Programme on Marine Litter [Regional Plan Requirement]	2017
Public Participation	Provide to the public access to information available on the state of the environment of the Mediterranean and its evolution, and of the measures taken to improve it [SAP- MED Requirement]	Not specified ¹²
	Collect information on the state of treatment and disposal of liquid and solid wastes [SAP- MED Requirement]	Not specified ¹²
	Prepare bathing water profiles or beach profiles ²³ [Regional Plan Requirement]	2016
	Establish Regional Data Bank on Marine Litter [Regional Plan Requirement]	2016
Reporting	Publish a report on the State and Evolution of the Mediterranean Environment [SAP- MED Requirement]	On regular intervals
	Report on the implementation of the measures on the reduction of BOD5 from urban waste water and on their effectiveness [Regional Plan Requirement]	On a biannual basis
	Report on the implementation of the National Marine Litter Monitoring Programme [Regional Plan Requirement]	On a biannual basis

_

²² Classify findings as "excellent", "good", "sufficient' or "poor quality", with each classification linked to bacteriological quality.

Profiles consist of information about physical, geographical and hydrological characteristics of a bathing water and use to assess sources of pollution, dispersion routes, risks of contamination and negative impacts in order to implement appropriate mitigation measures.

Sec Subst		Pollution Reduction Measures under the Regional Plans in the framework of the SAP- MED and ECAP	Deadline
	ewater t	Coastal cities and urban agglomerations of more than 100,000 inhabitants are connected to a sewer system [SAP- MED Requirement]	Deadline passed ¹⁷
	Municipal Wastewater Treatment	Ensure that all agglomerations of more than 2000 inhabitants collect and treat their urban wastewater before discharging them into the environment ²⁴ [Regional Plan Requirement]	2015 or 2019 ¹⁹
	Munici	Take necessary measures to establish adequate urban sewer and wastewater treatment plants that prevent run-off and riverine inputs of litter [Regional Plan Requirement]	2020
nent		Establish environmentally suitable and economically feasible systems of collection and disposal of urban solid waste in cities of more than 100,000 inhabitants [SAP- MED Requirement]	Deadline passed ¹⁷
Urban Environment	Naste	Implement programmes on regular removal and sound disposal of accumulations/hotspots of marine litter [Regional Plan Requirement]	2019
Urban	Solid Waste	Implement adequate waste reducing/reusing/ recycling measures in order to reduce the fraction of plastic packaging waste that goes to landfill or incineration without energy recovery [Regional Plan Requirement]	2019
		Close to the extent possible existing illegal solid waste dump sites [Regional Plan Requirement]	2020
	ution	Promote the introduction of buses using gaseous fuel or other alternative forms of energy instead of diesel oil [SAP- MED Requirement]	Not specified ¹²
	Air Pollution	Pursue increased regional and domestic natural gas development projects in order to substitute high sulfur fuel oil with natural gas and natural gas conversion for urban proximities [SAP- MED Requirement]	Not specified ¹²
	Pb), Is	Identify stock piles consisting of or containing POPs [Regional Plan Requirement]	Deadline passed ¹⁷
elopment		Phase out inputs of the 9 pesticides and PCBs and reduce inputs of unwanted contaminants: hexachlorobenzene, dioxins and furans [Regional Plan Requirement]	Deadline passed ¹⁷
Industrial Developmer	POPs, Heavy Metals (Hg, Cd, Organometallic Compounc	Phase out to the fullest possible extent discharges, emissions and losses of organomercuric compounds and reduce those of organolead and organotin compounds [SAP- MED Requirement]	Deadline passed ¹⁷
Indus	Heavy janomé	Identify existing sites which have been historically contaminated with mercury [Regional Plan Requirement]	Deadline passed ¹⁷
	POPs, Orç	Apply environmentally sound management measures to sites which have been historically contaminated with mercury [Regional Plan Requirement]	2015

²⁴ Secondary treatment shall be applied for discharges from urban wastewater treatment plants. Primary treatment shall be applied for discharges from marine outfalls.

Sec Subst		Pollution Reduction Measures of the Regional Plans in the framework of the SAP- MED and ECAP(continued)	Deadline
		Achieve environmentally sound management of metallic mercury from the decommissioned plants [Regional Plan Requirement]	To be achieved following decommiss ion
	POPs, Heavy Metals Organometallic Compounds (continued)	Progressively reduce total releases of mercury (to air, water and to products) from existing Chlor alkali plants until their final cessation [Regional Plan Requirement]	2020
	s, Heavy Metals netallic Compou (continued)	Take appropriate measures to isolate and contain mercury containing wastes [Regional Plan Requirement]	2025
	POPs, I janomet (cc	Phase out inputs of PAHs [SAP- MED Requirement]	2025
(pen	Pc	Phase out discharges and emissions and losses of mercury, cadmium and lead [SAP- MED Requirement]	2025
ment <i>(contin</i>	Other heavy metals ²⁵	Eliminate to the fullest possible extent pollution of the Mediterranean Sea caused by discharges, emissions and losses of zinc, copper and chrome [SAP- MED Requirement]	2025
Industrial Development (continued)	Organohal ogen compounds	Eliminate to the fullest possible extent pollution caused by discharges, emissions and losses of organohalogen compounds [SAP- MED Requirement]	2025
Indi	Radioactive substances	Eliminate to the fullest possible extent inputs of radioactive substances [SAP- MED Requirement]	2025
	its and inded is ²⁷	Reduce nutrient inputs, from agriculture and aquaculture practices into areas where these inputs are likely to cause pollution [SAP- MED Requirement]	2025
	Nutrients and suspended solids ²⁷	Dispose all wastewater from industrial installations which are sources of BOD, nutrients and suspended solids [SAP- MED Requirement]	2025
	Hazardous wastes ²⁸	Dispose all hazardous wastes in a safe and environmentally sound manner [SAP- MED Requirement]	2025

Other heavy metals include Zinc, Copper, chromium.
 Halogenated aliphatic and aromatic hydrocarbons, Chlorinated phenolic compounds and organohalogenated pesticides.
 These include industrial wastewater and agriculture.
 These include obsolete chemicals, luboil and batteries.

Sector Substance	Pollution Reduction Measures of the Regional Plans in the framework of the SAP- MED and ECAP (continued)	Deadline
Physical Alterations and	Restore marine and coastal habitats that have been adversely affected by anthropogenic activities [SAP- MED Requirement]	Not specified ¹²
Destruction of Habitats	Remove existing accumulated litter from Specially Protected Areas of Mediterranean Importance (SPAMI) and litter impacting endangered species ²⁹ [Regional Plan Requirement]	2019
Public Participation	Explore and implement National Marine Litter Cleanup Campaigns; participate in International Coastal Cleanup Campaigns and Programmes; apply "Adopt-a-Beach" or similar practices; and apply "Fishing for Litter" practices [Regional Plan Requirement]	2019

²⁹ Endangered species listed in Annexes II and III of the SPA and Biodiversity Protocol.

ANNEX F

Information for Developing and Drafting the NAP

Example illustrating the process for developing pollution prevention and control measures regarding marine litter starting from defining quantifiable objectives and elaboration of midterm baseline conditions, to identification of gaps, ending with the selection of required measures to be included in the NAP

Requirement	Example
SAP Requirement for solid waste	By the year 2025 at latest, to base urban solid waste management on reduction at source, separate collection, recycling, composting and environmentally sound disposal
Requirement of the Marine Litter Regional Plan	Reduction of fraction of plastic packaging waste that goes to landfill or incineration without energy recovery by 2019
Relevant ECAP state targets adopted in	Decreasing trend in the number of/amount of marine litter (items) deposited on the coast.
Decision 21.3	Decreasing trend in the number/amount of marine litter items in the water surface and the seafloor
	Decreasing trend in the cases of entanglement or/and a decreasing trend in the stomach content of the sentinel species.
Potential quantifiable objectives and operational	(a) To reduce 20% fraction of plastic packaging waste that goes to landfills or incinerators without energy recovery by 2019.
targets	(b) To ensure that the fraction of plastic packaging waste that goes to landfill or incinerators without energy recovering decreases at a yearly rate of 5% till 2019.
NAP Mid term Baseline conditions	 No existing quantifiable target Plans for the construction and management of landfills and incinerators in coastal areas Policies that hold industries' liable to damages caused to the marine environment by plastic packaging missing Policies that promote reduction of the amount of plastic used in packaging products or in the service sector do not address required aspects Policies that promote the development of management schemes for plastic packaging waste not yet developed Existing reports publicizing data and information on trends of marine litter in coastal areas and coastal waters
Gaps/Issues	 Lack of national/regional laws that address measures for reducing marine litter along the coastline Lack of investment measures for the construction and management of landfills and incinerators in coastal areas Lack of policies that hold industries' liable to damages caused to the marine environment by plastic packaging Weak policies that promote reduction of the amount of plastic used in packaging products or in the service industry Lack of funding and competencies to carry out monitoring activities for generation and disposal of plastic waste Ineffective public awareness campaigns that address the risk

	caused to human health and the environment as a result of
	marine litter entanglement or/and the stomach content of the sentinel species - Restricted public access to existing reports publicizing data and information on trends of marine litter in coastal areas and coastal waters
Potential measures for consideration in the NAPs to meet SAP/RP and GES targets	 (a) Legal measures Update industrial solid waste management law to integrate marine litter and plastic recycling Develop regulation regarding monitoring system for marine litter Enforce public access to data and information on pollutants discharges to the environment including marine litter Enforce the implementation of management schemes for plastic packaging waste (b) Technical measures Construct and operate two landfills for coastal waste disposal Establish municipal solid waste collection and segregation centre (c) Policy-driven measures Sign voluntary agreements with the Plastic industry to implement EPR Sign a voluntary agreement with supermarkets to reduce single use bags by 50% Support three public awareness campaigns every year to address the risk caused to human health and the marine environment by marine litter with special emphasis on the role of plastics and microplastics

Logical framework for implementation of selected measures

Measure	Operational Target	Implementation Timetable	Link to SAP/ECAP EO target/RP	Geographical scale	Cost	Capacity Building Needs	Leading institution	Partners	Risks and Assumptions	Monitoring tracking method	Monitoring indicator

Detailed outline and guidance information for drafting the updated NAP.

Following is a proposed table of contents for the updated NAP document with additional explanation on what each section should focus on:

- i) Preface
- ii) Executive summary
- iii) Introduction
 - Background on the national SAP-MED/NAP process.
 - Overview of achievements made in the 2004 NAP and challenges facing implementation of the updated NAP.
- iv) NAP updating process
 - Institutional arrangements.
 - Work methodology.
 - Involved stakeholders and public consultation.
- v) Development of the midterm implementation benchmark
 - Data and information on the baseline situation for each of the following sectors, categorized into policy framework, legal requirements and pollution prevention and control measures:
 - Municipal wastewater
 - Municipal solid waste and marine litter
 - Urban air pollution
 - Industrial aqueous effluents
 - Industrial air pollution
 - Hazardous wastes
 - Agricultural activities
 - Legal and institutional aspects of monitoring, enforcement, reporting, capacity building and public participation
- vi) Defining quantifiable objectives
 - List of the adopted quantifiable objectives or targets based on the requirements derived from the SAP-MED, the Regional Plans and the ECAP targets (Annex A). The list of quantifiable objectives is presented in line with the following SAP- MED priority sectors and substances:
 - Urban municipal wastewater
 - Urban Solid waste
 - Air pollution in urban areas
 - Persistent organic pollutants (POPs)
 - Heavy metals and organo-metallic compounds (Hg, Cd, Pb, Zn, Cu, Cr)
 - Organohalogen compounds (halogenated aliphatic and aromatic hydrocarbons, Chlorinated phenolic compounds and organohalogenated pesticides)
 - Radioactive substances
 - Nutrients and suspended solids from industrial development
 - Hazardous wastes (obsolete chemicals, luboil and batteries)
 - Monitoring
 - Capacity building
 - Public participation
 - Reporting
- vii) Gaps analysis and identification of issues
 - Results of the gap analysis between the midterm baseline and the proposed targets or quantifiable objectives. Gaps to be presented as a list of issues, whereby each is categorized in line with the SAP- MED priority sectors and substances included in section (vi).

- viii) Prioritization of issues and identification of potential measures
 - Prioritized list of identified issues on a regional level in accordance with the methodology of assessment from the issue/impacts matrix (Annex C). The list is produced for each of the SAP- MED priority sectors and substances included in section (vi).
- ix) Selection of programme of pollution prevention and control measures
 - Selected options to address each of the identified issues for the management of land-based sources of pollution contributing to the pollution of the Mediterranean Sea. Actions/measures to be categorized according to policy and legal measures and technical measures, with emphasis on these requiring significant investments for implementation.
- x) Preparation of a Prioritized List of Investment Projects
 - Top 10 to 12 priority actions/measures which require significant investments are approached as priority national projects. For each of these projects, investments portfolios (IP) and project fiches are prepared.
- xi) Monitoring plan for NAP implementation
 - Information on the institutional arrangements, resources and competencies that the Country will employ to undertake the process for monitoring NAP implementation in order to fulfill the unified list of 21 MED POL indicators included in Annex E.
- xii) Capacity building plan for NAP implementation
 - Formulation of a plan that assigns responsibilities, resources and budgets required for training and capacity-building needs for the tasks to be undertaken for implementation of the NAP.
- xiii) Arrangements for public information, awareness raising and education
 - Arrangements to be introduced to ensure that information is disseminated to the public and to explain how awareness raising and educational campaigns will be organized and implemented.

ANNEX G

Reference information on technical guidelines produced by UNEP/MAP for selecting management options for pollution prevention and control

- UNEP/MAP/MED POL/WHO: **Municipal wastewater treatment plants in Mediterranean coastal cities Inventory of treatment plants in cities of between 2,000 and 10,000 inhabitants.**MAP Technical Reports Series No. 169, UNEP/MAP, Athens, 2008.
- UNEP/MAP/CP RAC: **State of the art of sustainable production in the Mediterranean.** MAP Technical Reports Series No. 165, UNEP/MAP, Athens, 2006. (English, French, Spanish).
- UNEP/MAP/MED POL/WHO: **Municipal wastewater treatment plants in Mediterranean coastal cities (II)** UNEP/MAP: Athens, 2004. (English, French).
- UNEP/MAP/MED POL: **Inventories of PCBs and nine pesticides**. UNEP/MAP: Athens, 2004. (English, French)
- UNEP/MAP/MED POL: Plan for the management PCBs waste and nine pesticides for the Mediterranean Region. UNEP/MAP: Athens, 2004. (English, French).
- UNEP/MAP/MED POL/WHO: Guidelines for the management of industrial wastewater for the Mediterranean Region. UNEP/MAP: Athens, 2004. (English, French).
- UNEP/MAP/MED POL/WHO: **Guidelines on sewage treatment and disposals for the Mediterranean Region.** UNEP/MAP: Athens, 2004. (English, French).
- UNEP/MAP/MED POL: Guidelines for river (including estuaries) pollution monitoring programme for the Mediterranean Region. UNEP/MAP: Athens, 2004. (English, French).
- UNEP/MAP/MED POL/WHO: Reference handbook on environmental compliance and enforcement in the Mediterranean region. UNEP/MAP: Athens, 2004. (English, French).
- UNEP/MAP/MED POL/WHO: **Guidelines on environmental inspection systems for the Mediterranean region**. UNEP/MAP: Athens, 2004. (English, French).
- UNEP/MAP/MED POL/WHO: **Guidelines on management of coastal litter for the Mediterranean region**. UNEP/MAP: Athens, 2004. (English, French).
- UNEP/MAP/MED POL: Plan for the management of hazardous waste, including inventory of hazardous waste in the Mediterranean region. UNEP/MAP: Athens, 2004. (English, French).
- UNEP/MAP/RAC/CP: Guidelines for the application of Best Available Techniques (BATs), Best Environmental Practices (BEPs) and Cleaner Technologies (CTs) in industries of the Mediterranean countries. UNEP/MAP: Athens, 2004. (English, French).
- UNEP/MAP/RAC/CP: Plan for the reduction by 20% by 2010 of the generation of hazardous wastes from industrial installations for the Mediterranean region. UNEP/MAP: Athens, 2004. (English, French).
- UNEP/MAP/MED POL: Plan on reduction of input of BOD by 50% by 2010 from industrial sources for the Mediterranean region. UNEP/MAP: Athens, 2004. (English, French, Arabic).
- UNEP/MAP/RAC/CP: Guidelines for the application of Best Environmental Practices (BEPs) for the rational use of fertilisers and the reduction of nutrient loss from agriculture for the Mediterranean region. UNEP/MAP: Athens, 2004. (English, French, Arabic).
- UNEP/MAP/RAC/CP: Guidelines for the application of Best Available Techniques (BATs) and Best Available Practices (BEPs) in industrial sources of BOD, nutrients and suspended solids for the Mediterranean region. UNEP/MAP: Athens, 2004. (English, French).
- UNEP/MAP/MED POL: Riverine transport of water, sediments and pollutants to the Mediterranean Sea. UNEP/MAP: Athens, 2003. (English)
- UNEP/MAP/MED POL: Mariculture in the Mediterranean. UNEP/MAP: Athens, 2004. (English).

- UNEP/MAP/MED POL: **Sea Water Desalination in the Mediterranean: Assessment and Guidelines.** UNEP/MAP: Athens. 2003. (English, French)
- UNEP/MAP/MED POL: Guidelines for the management of fish waste or organic materials resulting from the processing of fish and other marine organisms. UNEP/MAP: Athens, 2002. (English, French, Spanish & Arabic)
- UNEP/MAP: Atmospheric Transport and Deposition of Pollutants into the Mediterranean Sea: Final Reports on Research Projects. UNEP/MAP: Athens, 2001. (English)
- UNEP/MAP/WHO: Remedial Actions for Pollution Mitigation and Rehabilitation in Cases of Non-compliance with Established Criteria. UNEP/MAP: Athens, 2001. (English)
- UNEP/MAP/WMO: Atmospheric Input of Persistent Organic Pollutants to the Mediterranean Sea. UNEP/MAP: Athens, 2001. (English)
- UNEP/MAP/MED POL: **Guidelines for the Management of Dredged Material.** UNEP/MAP: Athens, 2000. (English, French, Spanish and Arabic)
- UNEP/MAP/MED POL/WHO: **Municipal Wastewater Treatment Plants in Mediterranean Coastal Cities.** UNEP/MAP: Athens, 2000 (English, French).
- UNEP/MAP/WHO: Identification of Priority Hotspots and Sensitive Areas in the Mediterranean. UNEP/MAP: Athens, 1999. (English, French).
- UNEP/MAP/WMO: **Atmospheric Input of Mercury to the Mediterranean Sea.** UNEP/MAP: Athens, 1998. English).
- UNEP/MAP/WMO: The Input of Anthropogenic Airborne Nitrogen to the Mediterranean Sea through its Watershed. UNEP/MAP: Athens, 1997 (English).
- UNEP/MAP/WHO: Guidelines for submarine outfall structures for Mediterranean small and medium-sized coastal communities. UNEP/MAP: Athens, 1996 (English, French).
- UNEP/MAP/WHO: Guidelines for treatment of effluents prior to discharge into the Mediterranean Sea. UNEP/MAP: Athens, 1996 (English).
- UNEP/MAP/FAO: Baseline studies and monitoring of DDT, PCBs and other chlorinated hydrocarbons in marine organisms (MED POL III). UNEP/MAP: Athens, 1986 (Parts in English, French or Spanish only).
- UNEP/MAP/FAO: Baseline studies and monitoring of metals, particularly mercury and cadmium, in marine organisms (MED POL II). UNEP/MAP: Athens, 1986 (Parts in English, French or Spanish only).
- UNEP/MAP/IOC/WMO: Baseline studies and monitoring of oil and petroleum hydrocarbons in marine waters. UNEP/MAP: Athens, 1986 (Parts in English, French or Spanish only).





UNEP(DEPI)/MED WG.404/7 Annex IV



19 January 2015 Original: English

Guidelines for updating National Action Plans for the implementation of the LBS Protocol and its Regional Plans in the framework of SAP MED to achieve Good Environmental Status for pollution related ECAP ecological objectives

For environmental and economic reasons, this document is printed in a limited number. Delegates are kindly requested to bring their copies to meetings and not to request additional copies.

Table of contents

1.	BACKGROUND	5
1.1	THE STRATEGIC ACTION PROGRAMME TO COMBAT POLLUTION FROM LAND- BASED SOURCES	
1.2	THE NATIONAL ACTION PLANS	
1.3	THE 2004 GUIDELINES FOR PREPARATION OF NATIONAL ACTION PLANS	
1.4	RATIONALE FOR UPDATING THE NAP GUIDELINES	6
2.	THE NAP UPDATING PROCESS	8
3.	INSTITUTIONAL SET-UP OF THE NAP UPDATING PROCESS	10
3.1	Institutional Arrangements	10
3.2	Work Methodology	10
3.3	INVOLVED STAKEHOLDERS; INTER-LINKAGES TO AND SYNERGY WITH OTHER RELEVANT POLICY	
FRAM	EWORKS AND PROCESSES	11
3.4	TIMELINE FOR COMPLETION	11
3.5	APPROVAL AND ENDORSEMENT	11
4.	METHODOLOGY FOR THE NAP UPDATING PROCESS	13
4.1	ASSESSING THE NAP MIDTERM IMPLEMENTATION BENCHMARK	14
4.2	DEFINING QUANTIFIABLE OBJECTIVES, AND AS APPROPRIATE, OPERATIONAL TARGETS	17
4.3	IDENTIFYING GAPS/ISSUES	17
4.4	PRIORITIZING ISSUES AND IDENTIFYING POTENTIAL MEASURES	18
4.5	SELECTING THE PROGRAMME OF MEASURES FOR POLLUTION PREVENTION AND CONTROL	19
4.6	DEVELOPING THE NAP IMPLEMENTATION FOLLOW-UP AND REPORTING PLAN	
4.7	DRAFTING THE NAP	21
5.	OTHER TECHNICAL ASPECTS OF THE NAP UPDATING PROCESS TO BE FURTHER	
	DEVELOPED IN CONSULTATION WITH THE CONTRACTING PARTIES	2.2

APPENDIX A. REQUIREMENTS OF THE ECOSYSTEM APPROACH TARGETS AND REGIONAL PLANS IN THE FRAMEWORK OF SAP-MED

APPENDIX B. GUIDELINES ON NATIONAL BUDGET OF POLLUTANTS (NBB)

APPENDIX C. UPDATED CRITERIA AND METHODOLOGY TO ASSESS HOTSPOTS AND SENSITIVE AREAS IN THE MEDITERRANEAN

APPENDIX D. ISSUES/IMPACTS MATRIX FOR SCORING ISSUES ASSOCIATED WITH IMPACTS ON HUMAN HEALTH AND MARINE ENVIRONMENT

APPENDIX E. LIST OF INDICATORS TO ASSESS THE LBS, DUMPING, HAZARDOUS WASTE PROTOCOLS, NAP AND REGIONAL PLANS IMPLEMENTATION

APPENDIX F. INFORMATION FOR DEVELOPING AND DRAFTING THE NAP

APPENDIX G. GUIDANCE ON COST-EFFECIVENESS AND COST-BENEFIT ANALYSIS

APPENDIX H. REFERENCE INFORMATION ON TECHNICAL GUIDELINES PRODUCED BY UNEP/MAP FOR SELECTING MANAGEMENT OPTIONS FOR POLLUTION PREVENTION AND CONTROL

UNEP(DEPI)/MED WG.404/7

Annex IV Page 2

Abbreviations

ACCOBAMS Agreement on the Conservation of Cetaceans in the Black Sea

Mediterranean Sea and Contiguous Atlantic Area

BAT Best Available Techniques
BEP Best Environmental Practices
BOD₅ Biochemical Oxygen Demand
COP Conference of the Parties

DDT Dichlorodiphenyltrichloroethane

ECAP Ecosystem Approach

EEA European Environment Agency

E-PRTR The European Pollutant Release and Transfer Register
EU MSFD European Union Marine Strategy Framework Directive

FAO Food and Agriculture Organization

GEF Global Environment Facility
GES Good Environmental Status

GFCM General Fisheries Commission for the Mediterranean

GPA Global Programme of Action

H2020 Horizon 2020 initiative

ICZM Protocol Protocol on Integrated Coastal Zone Management in the Mediterranean

LBS Protocol Protocol for the Protection of the Mediterranean Sea against Pollution from Land-

Based Sources and Activities

MAP Mediterranean Action Plan

MEHSIP Mediterranean Partnership Programme
MEAs Multilateral Environmental Agreements

NAPs National Actions Plans

NBB National (Baseline) Budget of Pollutants

NGO Non-Governmental Organization
NIPs National Implementation Plans
NSC National Steering Committee
PoM Programme of Measures
POPs Persistent Organic Pollutants
RACs Regional Activity Centres

SAICM Strategic Approach to International Chemicals Management

SAP BIO Strategic Action Plan for the Conservation of Biological Diversity in the

Mediterranean

SAP MED Strategic Action Programme to combat pollution from land-based sources

SCP Sustainable Consumption and Production
SEIS Shared Environmental Information System

TC Technical Committee

TDA Transboundary diagnostic analysis

TPB Toxic, Persistent and Liable to Bioaccumulate

UfM Union for the Mediterranean WWTP Wastewater treatment plant

Note by the Secretariat

The formulation, for the first time in 2004-2005, of National Actions Plans for protection of the Mediterranean Sea from land-based sources marked a significant step by the Contracting Parties towards the implementation of the LBS Protocol and the Barcelona Convention and the respective Strategic Action Programme to combat pollution from land-based sources (SAP-MED).

The process for preparation of the NAPs was supported by a set of guidelines, presented as part of a regional training workshop organized in Izmit, Turkey in 2004. These documents addressed several aspects including preparation of national baseline budget of pollutants; introduction of institutional arrangements for preparation of the NAPs; promotion of public participation and development of economic instruments.

Further to COP 18 Decisions in Istanbul, Turkey in 2013, and as a follow-up to Decision IG 18/X adopted by COP 16 in Almeria, Spain in 2008, the Contracting Parties were requested to initiate the process of updating their NAPs with the view to achieve good environmental status through implementation of the LBS Protocol and Regional Plans.

In order to ensure, to the extent possible, coherence and harmonization of structures and contents of the updated NAPs, and in view of supporting the sound identification of priorities and realistic selection of national measures, and where appropriate national targets, it is recommended to put in place processes and approaches to guide all Countries in a harmonized manner. In this context, there is a need to revisit the NAP guidelines that were discussed and approved in Izmit, Turkey in 2004, and to update them taking into account new developments in particular the adoption of GES and ecological objectives 5, 9 and 10 targets related to pollution and marine litter as well as the 10 regional plans adopted in the framework of Article 15 of the LBS Protocol. The updated guidelines can be also used as an opportunity to use up-to-date principles as well as tools of policy analysis and prioritization.

The "Guidelines for Updating National Action Plans for the Implementation of the LBS Protocol and its Regional Plans in the Framework of the SAP-MED to Achieve Good Environmental Status for Pollution-Related ECAP Ecological Objectives" represents a further substantive development of the 2004-Izmit Guidelines. It attempts to reflect and capture the new spirit and dimensions stemming from the important momentum that MAP and the Region are experiencing through stronger regional governance and intensified efforts by several actors towards pollution prevention and control of the Mediterranean Sea. Specifically, the new Guidelines consider:

- i) The findings of the midterm evaluation of NAP/SAP- MED implementation (2005-2012), and lessons learned, which demonstrate great successes as well as serious gaps towards achieving 2010 and 2025 SAP-MED/NAP and H2020 initiative to "de-pollute the Mediterranean by 2020".
- ii) Additional commitments of binding and non-binding measures taken by the Parties at global, regional and national levels such as the 10 LBS Protocol regional plans adopted in 2009, 2012 and 2013 by COP 16, 17 and 18, ECAP targets, new Mercury Convention, UNEP/GPA, H2020, EU-MSFD, SAICAM, New POPs under the Stockholm Convention, UNEP/MAP Barcelona Offshore Action Plan and SAP BIO update.
- iii) Several ongoing policy preparation processes at national level addressing pollution prevention and control such as NIPs (Stockholm Convention), SCP Action Plans, ICZM national plans (ICZM Protocol) and enhanced national coordination for hazardous wastes and chemicals recently promoted by UNEP, as well as the process related to preparation of programmes of measures under EU directives with a particular focus on MSFD and the Water Framework Directive.
- iv) The specificities of each Contracting Party to be captured in individually-tailored NAPs that meet the needs of the Party; building on existing relevant work and assessments and not in isolation of existing social, economic and environmental policies and actions. This is in particular valid for a considerable number of Contracting Parties that reached an advanced phase of formulating

UNEP(DEPI)/MED WG.404/7 Annex IV Page 4

programmes of measures covering all 11 ECAP ecological objectives vis-à-vis the three ecological objectives targeted by the NAPs.

The updated NAPs will constitute a powerful national marine pollution control and prevention policy tool that will promote strategic planning for sustainable development. The NAPs' endorsement by COP 14 drew the attention of other major actors and several donor agencies. Its implementation was the main driver for establishing the Mediterranean Partnership Programme (MEHSIP), UfM/former EuroMed H2020 initiative to de-pollute the Mediterranean by 2020, and GEF UNEP/MAP Medpartnership Project. Therefore, it is of utmost importance that the updated NAPs are developed utilizing effective participatory processes, taking into consideration the recently adopted binding measures and achieving the respective good environmental targets adopted by COP 18.

The present guidelines address in an integrated manner various aspects of the NAP preparation process such as institutional, legal, technical, follow-up and reporting, investment needs, capacity building and public participation. Specific in-depth analyses are also presented in the accompanying Appendixes with a view to provide technical guidance to the Countries for identification of potential measures and formulation of a programme of measures. The Appendixesⁱ are complemented with examples, where appropriate, addressing among others:

- i) Specific obligations and implementation timetables under the 10 Regional Plans and ECAP (Ecological Objectives 5, 9 and 10).
- ii) Updated criteria to define hotspots and sensitive areas.
- iii) Prioritization criteria of environmental issues (sectors, substances or other considerations) to be addressed in the NAP.
- iv) NBB key principles; PRTR vis-à-vis NBB
- v) Proposed set of indicators to follow-up and report on NAP implementation in accordance with Article 13 of the LBS Protocol.

1. Background

1.1 The Strategic Action Programme to Combat Pollution from Land- Based Sources

In 1975, the Mediterranean Countries recognized the importance of protecting the Mediterranean Sea from pollution and adopted the Mediterranean Action Plan. One year later, the Barcelona Convention was endorsed. These two instruments were expanded and strengthened in 1980 with the adoption of the LBS Protocol and its amendments in 1996. These developments led in 1997 to the adoption of the Strategic Action Programme to address Pollution from Land-Based Activities (SAP-MED) funded by GEF to support the long term implementation of the LBS Protocol. The SAP-MED identified priority target categories of polluting substances and activities to be eliminated or controlled by the Mediterranean Countries through a planned timetable of pollution prevention and control measures and interventions. It is an action-oriented initiative translating the objectives of the 1995-Global Programme of Action (GPA) of UNEP into regional specific activities. The key activities addressed in the SAP-MED are linked to urban environment and to industrial activities, targeting those responsible for the release of toxic, persistent and bio-accumulative substances into the marine environment, giving special attention to persistent organic pollutants (POPs). The reduction and phasing-out of targets are formulated to take into account the needs and specificities of the region, and as appropriate, in coherence with global and regional commitments under relevant international Conventions and Programmes.

1.2 The National Action Plans

The NAPs were prepared during 2004-2005 by all Mediterranean Countries through a participatory approach in accordance with Article 5 of the LBS Protocol and aimed at operationalizing the objectives of the SAP-MED nationally. The NAPs considered the environmental and socio-economic issues, policy and legislative frameworks, and the management, institutional and technical infrastructure available in the country. The NAPs described the policies and actions on the ground that each country intended to undertake to reduce pollution in line with SAP- MED targets. They incorporated mechanisms for information exchange, technology transfer and promotion of cleaner technology, public participation and sustainable financing. Their fundamental goal was to develop and implement concrete pollution prevention and control projects that enhance economic, technological, and social development at the local level; thus making a concrete contribution towards sustainable development. The NAPs were formally endorsed by the Contracting Parties to the Barcelona Convention in the 14th Contracting Parties' meeting in Slovenia in 2005 (COP 14).

1.3 The 2004 Guidelines for Preparation of National Action Plans

In order to assist the Mediterranean Countries to elaborate National Action Plans that comply with SAP-MED commitments, UNEP/MAP-MED-POL programme developed in 2004 the "Guidelines for Preparation of National Action Plans for the Reduction of Pollution of the Mediterranean From Land-Based Sources". This guidance document was presented in March 2004 in Izmit, Turkey, as part of a workshop for preparation of Sectoral Plans and National Action Plans in the framework of the SAP- MED. It comprised four guidelines:

- i) Guidelines for preparation of National Action Plans for the Reduction of Pollution of the Mediterranean from land-based sources;
- ii) Guidelines for the preparation of the baseline budget of pollutants releases for the Mediterranean region;
- iii) Public participation in the National Action Plans (NAPs) for the strategic Action programme (SAP-MED) to address pollution from land-based activities in the Mediterranean; and
- iv) Guideline for economic instruments for the preparation of the SAP-MED/NAP to address marine pollution from land-based activities in the 12 GEF eligible countries.

The 2004 NAP guidelines presented a phase-by-phase approach for formulating the NAPs based on six steps:

i) Undertaking national diagnostic analysis and baseline budget.

UNEP(DEPI)/MED WG.404/7 Annex IV Page 6

- ii) Developing national/administrative region(s) issue/impacts matrix.
- iii) Setting-up of administrative region(s) plan.
- iv) Setting-up of national sectoral plans.
- v) Formulating national action plans.
- vi) Setting-up of the national list of priority actions for 2010.

These guidelines were instrumental in developing the 2004-2005 NAPs. Their key aspect was the methodology proposed for elaborating the NAPs based on National Diagnostic Analysis designed to identify the nature and severity of problems. They also presented a system for assessing the relative importance of different impacts on the coastal areas and marine environment based on a process for scoring environmental issues with potential adverse effects on human health and marine environment. The results of this assessment were used to help in selecting the priority issues at national and administrative region(s) levels for the final preparation of the NAP.

1.4 Rationale for Updating the NAP Guidelines

In 2008, the Contracting Parties to the Barcelona Convention adopted Decision IG 17/8 regarding NAP implementation in Almeria (Spain). This Decision, which marked ten years after the adoption of the SAP-MED and three years after endorsing the NAPs, requires Countries to "continue the implementation of NAPs endorsed in 2005 to the greatest possible extent foreseeing their revision in 2011."

Although the aforementioned obligation constitutes the basis for updating the NAPs; however, the main reason is the further development of the Barcelona Convention system. This entails implementation of the ecosystem approach with the view to achieve Good Environmental Status as well as the adoption of new legally binding measures consisting of the regional plans adopted in the context of the implementation of Article 15 of the LBS Protocol. The updated NAPs will provide the Countries with a unique opportunity for streamlining the new commitments by taking into account the following aspects:

- Streamlining ECAP objectives and targets into the updated NAPs leading to the achievement of Good Environmental Status.¹
- Ensuring that the updated NAP includes, where appropriate, in accordance with country specificities, commitments and obligations of the regional plans and legally binding standards adopted by the Meetings of the Contracting Parties in 2009, 2012 and 2013.²
- Providing some basic principles and technical guidance for assessing existing measures vis-à-vis ECAP-GES and Regional Plans targets in the framework of SAP-MED; identification of gaps; and formulation of programme of measures and their implementation.

¹ Decision IG.20/10 "Adoption of the Strategic Framework for Marine Litter Management".

Decision IG.21/3 "on the Ecosystems Approach including Adopting Definitions of Good Environmental Status (GES) and Targets".

² Decision IG.19/7 "Regional Plan on the Reduction of BOD₅ from Urban Wastewater".

Decision IG.19/8 "Regional Plan on the Elimination of Aldrin, Chlordane, Dieldrin, Endrin, Heptachlor, Mirex and Toxaphene".

Decision IG.19/9 "Regional Plan on the Phasing Out of DDT".

Decision IG.20/8.1 "Regional Plan on the Reduction of Inputs of Mercury".

Decision IG.20/8.2 "Regional Plan on the Reduction of BOD₅ in the food sector".

Decision IG.20/8.3.1 "Regional Plan on the Elimination of Alpha hexachlorocyclohexane; Beta

hexachlorocyclohexane; Hexabromobiphenyl; Chlordecone; Pentachlorobenzene; Tetrabromodiphenyl ether and Pentabromodiphenyl ether; Hexabromodiphenyl ether and Heptabromodiphenyl ether; Lindane; Endosulfan,

Perfluorooctane sulfonic acid, its salts and perfluorooctane sulfonyl fluoride".

Decision IG.20/8.3.2 "Regional Plan on the Phasing out of Lindane and Endosulfan

Decision IG.20/8.3.3 "Regional Plan on the Phasing out of Perfluorooctane, Sulfonic Acid, its salts and Perfluorocotane Sulfonyl Fluoride

Decision IG.20/8.3.4 "Regional Plan on the Elimination of Alpha hexachlorocyclohexane, Beta

hexachlorocyclohexane, Chlordecone, Hexabromobiphenyl, Pentachlorobenzene

Decision IG.21/7 "Regional Plan on Marine Litter Management in the Mediterranean".

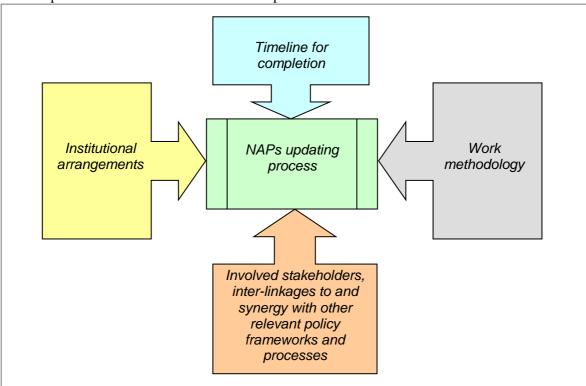
Decision IG.20/9 "Criteria and Standards for bathing waters quality".

- Providing common updated criteria for assessing pollution hotspots and sensitive areas.
- Providing the main elements for follow-up and reporting on NAP implementation and its effectiveness through a restricted set of potential indicators with a view to undertake periodical assessments of NAP implementation on national and regional levels.
- Better promoting the NAP as an important sectorial policy tool fully reflected in the Parties' development policies, at national, regional and local levels.
- Ensuring better complementarities between NAP priorities/targets and implementation under UNEP/MAP-Barcelona Convention and its Protocols with similar commitments and obligations under relevant MEAs, and as well as, where appropriate, in synergy with relevant EU Directives, with a particular focus on EU MSFD, water-related and waste directives.
- Promoting a clear structure of the NAP covering selected priority sectors of the LBS Protocol and legally binding measures implementation (i.e. policy, regulatory, pollution prevention, control and phase-out measures, hotspot elimination, pollution monitoring, pollution assessment, enforcement, effectiveness, capacity building and investment needs).
- Ensuring a sustained participatory process of relevant stakeholders and other relevant policy processes, in particular the Horizon 2020 initiative.

These aspects present new elements which can be incorporated into the process for updating the NAPs, as far as possible, and in a coherent manner by the Countries.

2. The NAP updating process

The principal objective of the NAP update is to identify and prioritize national programmes of measures to achieve Good Environmental Status with regard to pollution-related ecological objectives under ECAP. This update can also provide an opportunity for the Countries to develop a concrete NAP structure that covers a variety of policy, regulatory, institutional, pollution prevention, control and phase-out measures, investment needs, hotspot elimination, monitoring, enforcement, follow-up, reporting and NAP implementation cost. These aspects constitute a framework for the updated NAP.



The NAP updating process consists of a series of tasks, with clearly defined responsibilities to implement a well-defined work methodology, empowered by selected stakeholders, governed by special institutional arrangements to accomplish the updated NAP in a fixed timeframe, as shown in the following illustration.

The NAP updating guidelines address two key aspects in the development of the NAP guideline document:

- i) The "institutional" aspects of the NAP updating process consisting of:
 - Institutional arrangements.
 - Work methodology.
 - Stakeholders involved and synergy with other relevant policy processes.
 - Timeline for completion of work.
 - Mechanism for approval and endorsement.
- ii) The "methodological" aspects, or tasks and responsibilities, for undertaking the NAP updating process including:
 - Assessing the midterm implementation benchmark.
 - Defining quantifiable objectives, and where appropriate, operational targets to be achieved with a view to comply with ECAP-GES and Regional Plans targets in the framework of SAP-MED.
 - Identifying gaps and issues between the assessed midterm baseline and SAP- MED targets.
 - Updating list of hotspots, prioritizing issues and identifying potential measures.

- Selecting specific and integrated pollution prevention and control measures to be addressed by the NAP on national, regional and local levels based on cross-cutting analyses, environmental impact, implementation timetable and cost effectiveness.
- Preparing a prioritized list of investment needs.
- Developing a NAP implementation follow-up and reporting plan.
- Developing a capacity building plan.
- Drafting the NAP document.

Details of the institutional and methodological aspects for accomplishing the NAP update are presented in the following sections. Countries formulating relevant integrated programmes of measures for implementation of the 11 ECAP ecological objectives may submit their integrated programmes of measures being the NAPs. In that respect, it is expected that all Mediterranean Countries will be in a position to prepare National Action Plans covering all 11 ecological objectives under the UNEP/MAP-Barcelona system in the future. In fact, the NAPs can be viewed as the first step for preparing programmes of measures by all Mediterranean Countries for pollution prevention and control in line with the ECAP ecological objectives and targets. To facilitate this aim, the Secretariat will organize consultations in the course of the NAPs updating process among all the Countries to promote exchange of information, carry out consultations, and where appropriate, to agree on common measures.

3. Institutional set-up of the NAP updating process

In order to update the NAPs, a number of institutional measures need to be established by the Country in order to successfully develop a proper NAP document that captures the critical issues of relevance. In case the institutional set-up is not developed or is not adequate in the Country, the following measures are recommended.

3.1 Institutional Arrangements

Institutional arrangements are crucial elements to ensure proper coordination and organizational development of the planned activities for updating the NAP. It is recommended to build on relevant existing processes, as appropriate, in order to avoid duplication and overlapping.

The following elements regarding the institutional arrangements for the NAP updating process are recommended:

- i) A national lead agency, possibly a ministry or government agency of equivalent level, which hosts the MAP and/or MED POL Focal Point functions, would be officially assigned the "primary responsibility" for managing the NAP updating process. This agency would be given the authority to establish or activate a multi-stakeholder coordinating and stakeholder input mechanism, provide it with administrative support and ensure the integration of substantive work, as appropriate.
- ii) A high level stakeholder review committee or a national steering committee (NSC). The NSC would be responsible for planning how public and stakeholder awareness should be raised, how stakeholders will be consulted, how information should be communicated and how questions and concerns should be managed. It is recommended that the MED POL focal point is assigned either the post of secretary or of co-chair of this committee.
- iii) An executive unit or a technical committee (TC) responsible for managing the process and for carrying out the preparation and coordination work. The TC would be also responsible for identifying and establishing "thematic groups" to take the lead on technical issues, and for ensuring that links are made to existing programmes and initiatives that affect the implementation of the NAP.
- iv) Thematic groups and experts who would be brought into the project for technical tasks identified by the TC.

3.2 Work Methodology

The recommended work methodology for updating the NAP is based on the following four steps:

- i) A meeting of key Government Departments and agencies is initiated by the NAP national lead agency to establish the TC. The outcomes of this meeting would be the expected membership of the TC; an agreed strategy for stakeholder involvement; and an outline of an initial national steering committee (NSC) or equivalent body including its composition and chair.
- ii) The first meeting of the TC is convened to agree on the rules for updating the NAP. Technical aims and objectives are outlined; responsibilities for areas of NAP updating are assigned; a mechanism for stakeholder involvement is agreed; establishment of the NSC is initiated; and a project outline plan is developed along with estimated resources required and key players that must be involved.
- iii) Periodic briefings and meetings of the TC could be used to ensure that all members are aware of the progress being made by the thematic groups, and to review the aims and findings as they progress.
- iv) The first meeting of the NSC or initiation workshop is held to brief stakeholders on the NAP and its information requirements, rationale and objectives. The project plan for NAP updating is presented. Feedback is gathered on composition of the NSC, interests and aims of stakeholders and issues that need to be addressed. Proposed project plan for the development of the NAP is

presented to the TC, finalized and communicated back to the NSC and wider stakeholder group as appropriate.

3.3 Involved Stakeholders; Inter-linkages to and Synergy with other Relevant Policy Frameworks and Processes

Many of the governmental bodies and nongovernmental organizations that had participated in the development of the initial NAP may also be involved in the NAP update process. In principle, all interested parties, including the ECAP responsible officials, should be given the opportunity to participate and to gain free access to information. The following lists some of the main groups to consider:

- Policy makers needed to ensure that the issues raised by the NAP are accorded appropriate priority in their sectoral policies, strategies and plans, and to seek further commitment from legislative bodies. In that respect, it is advisable to encourage politicians with responsibility for international environmental agreements to participate in the process in order to enhance coordinated implementation with other relevant international environmental agreements.
- Government officials needed to ensure that key staff are communicating and coordinating the necessary inputs and facilitating the implementation of actions produced by the NAPs. Consideration should be given to officials representing municipalities, environment agencies, public utilities (wastewater and solid waste), industry, agriculture and local authorities.
- Representatives from industry and commerce including trade associations and professional bodies.
 Examples include manufacturing industry, the agricultural sector, the power sector, the waste management industry, and other industrial concerns affected by potential measures to be included in the NAPs.
- Representatives of the private sector needed to mobilize new and additional financial resources to address priority pollution and degradation problems in partnership with public agencies.
- *Community representatives* including NGO groups representing civil society, including MAP partners, in order to ensure that their communities' concerns are taken on board.
- Academic and research institutions needed to address environmental issues of highly technical nature that may require specialist knowledge.
- Focal points of international conventions and initiatives needed to ensure programmatic linkages, where appropriate, to focal points of the relevant MEAs and to other Protocols of the Barcelona Convention, in particular the Dumping and Hazardous Wastes Protocols. Also needed are focal points of initiatives and institutions/organizations such as the Horizon 2020 network, Union for the Mediterranean (UfM), European Environment Agency (EEA), the SEIS Project, UNEP/MAP Regional Activity Centres (RACs), FAO, GFCM, ACCOBAMs, representatives of pollution monitoring institutions, and members of ECAP correspondent group, etc.

3.4 Timeline for Completion

The Contracting Parties should transmit their updated NAPs by COP 19.

3.5 Approval and Endorsement

NAP document should be endorsed by the NSC. With the view to enhance public and decision makers' awareness on the importance of the NAP and its added value, it is recommended to carry out the following tasks:

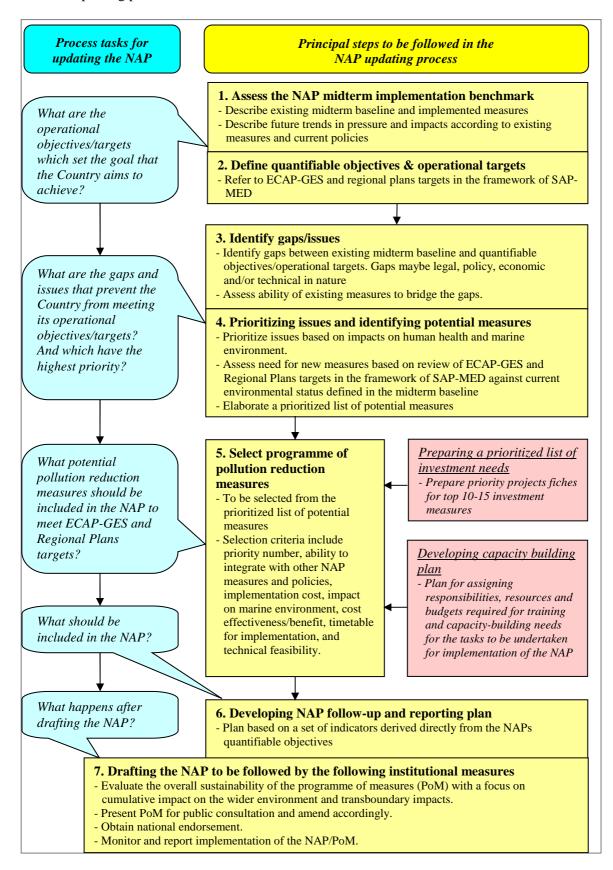
- Producing suitable communication and public relations materials which convey the contents, intentions and need for and benefits of the NAP for stakeholders.
- Establishing a consultation mechanism, with suitable commentary and explanation if necessary, to
 ensure that stakeholders within and outside Government are made aware of the NAP, and to gather
 feedback for assessment.
- Reviewing the feedback from the consultation process and adopting the NAP.

UNEP(DEPI)/MED WG.404/7 Annex IV Page 12

- Submitting the final version of the NAP for endorsement by the relevant national authorities (government ministers, heads of agencies, etc).
- Publishing the official version of the NAP in on the MAP and Environmental Ministry/Agency websites.
- Submitting the NAP to the Secretariat and to the Meeting of the Contracting Parties for endorsement.

4. Methodology for the NAP updating process

The following flow chart recommends the process tasks, principal steps and key issues to be considered in the NAP updating process.



The recommended NAP updating methodology consists of the following steps:

- 1. Assess the state of play of existing measures and the current status of marine and coastal pollution, referred to as the NAP midterm baseline.
- 2. This is followed by the performance of a gap analysis to evaluate the need for implementing additional actions to fill the gap between existing measures and status of the marine pollution with reference to the defined ECAP–GES and regional plan targets in the framework of the SAP-MED.
- 3. Gap analysis would lead to prioritization of issues and identification of potential new measures, as appropriate.
- 4. The potential prioritized measures are assessed for their technical feasibility and analyzed in an integrated manner taking into account their resulting impacts on the marine environment, implementation cost, cost effectiveness/benefit, duration for implementation with the view to develop an integrated programme of measures for inclusion in the NAP.

A practical example illustrating the process for developing pollution prevention and control measures for marine litter, including a description of the quantifiable targets, midterm baseline, gaps and the selected measures to be included in the NAP, is presented in Appendix F.

Details of the recommended methodology for the NAP updating process are presented in the following sections.

4.1 Assessing the NAP Midterm Implementation Benchmark

The midterm baseline³ captures the outcomes of actions taken by the Contracting Parties in the framework of SAP- MED/NAP implementation since the initiation of this process in 2004-2005 until 2013. There is a need for the Contracting Parties to evaluate the effectiveness of these actions and existing measures vis-à-vis the long-term provisions of the SAP-MED; the legally binding provisions of the 10 Regional Plans and their timetables for implementation standards, and the GES targets of ECAP Ecological Objective 5 on eutrophication, Objective 9 on contaminants and Objective 10 on marine litter.⁴ Furthermore, there is a need to describe future trends in pressures and impacts according to the present national budget of pollutants (NBB), existing policies and measures, and their effect on the current status of the identified hotspots.

Proposed tasks and responsibilities for the thematic groups

It is expected that the main effort for assessing the midterm baseline would be the responsibility of the thematic groups. The technical committee (TC) would form these groups. However, the participation of key stakeholders in the process would be essential for obtaining reliable results. It is therefore important for the TC to identify those groups and individuals and to ensure their involvement. The following table proposes the formation of eight thematic groups to be established as appropriate in line with the specificities of each Country, and illustrates their contribution to addressing the SAP- MED sectors/pollutants.

³ The term "Midterm" is introduced as the Countries are presently half way, time wise, towards the SAP-MED targets set for the year 2025 since the adoption of the NAPs in 2005.

⁴ UNEP(DEPI)/MED ID.21/9. Decision IG.21/3 on the Ecosystems Approach including adopting definitions of Good Environmental Status (GES) and targets.

Pollutants/sectors included in		natic grou nicipal/ur		The	matic grou industrial		o on Iture	on ring
Annex (I) of the LBS Protocol	Waste water	Solid waste	Air pollution	Waste water	Solid waste	Air pollution	Group on agriculture	Group on monitoring
Urban municipal wastewater								
Urban Solid waste and marine litter								
Air pollution in urban areas								
Toxic, Persistent and Liable to Bioaccumulate (TPB)								
Heavy metals								
Organohalogen compounds (halogenated aliphatic and aromatic hydrocarbons, Chlorinated phenolic compounds and organo-halogenated pesticides)								
Radioactive substances								
Nutrients and suspended solids from the food industry, livestock farming, and other industrial activities								
Hazardous wastes (obsolete chemicals, luboil and batteries)								

Members of the thematic groups may consist of legal, policy and technical experts in their fields (wastewater, solid waste and air pollution in urban or industrial setting), in addition to marine environment experts. For the agricultural thematic group, technical experts should be qualified in best environmental practices in agriculture.

Regarding the marine environment monitoring group, it may be composed of monitoring experts from the other seven groups. It is highly recommended that members of the group coordinate with the experts of the correspondence monitoring group under ECAP. The monitoring group applies an integrated approach to examine the monitoring issue vis-à-vis the sectoral approach used by the other groups. The marine environment monitoring group should fully take into account the ongoing work for preparation of the integrated monitoring programme based on the agreed ecosystem approach indicators on eutrophication, contaminants and marine litter. The monitoring group also follows-up and reports on NAP implementation prior to presentation to the NSC for final approval.

Each thematic group describes the midterm baseline in terms of aspects related to existing legal, policy, and technical measures, in addition to the state of marine and coastal pollution as described below:

i) Legal Measures (national laws and regulations) that support:

- Implementation of measures for the prevention and control of priority substances.
- Implementation of measures provided for in the 10 Regional Plans.
- Ecosystem approach targets, monitoring requirements and any related measures.
- Phasing out inputs of substances included in Annex (I) of the LBS Protocol from land-based sources.
- Authorization and regulation of point source discharges.
- Establishment of inspection system to assess compliance.
- Application of sanctions in event of non-compliance.
- Established legal and institutional structures that support:
 - Monitoring and inspection of the inputs of the priority pollutants to the Mediterranean environment.
 - Authorization and regulation of discharges of wastewater and air emissions from industrial and urban installations.
 - Public participation in decision-making processes.
 - Public access to information.
 - Reporting of measures taken and results achieved.

ii) Economic Measures

 Use of incentive policy tools such as economic and financial instruments in support and combination with traditional pollution control and command tools.

iii) Policy Measures (National and regional policy frameworks) consisting of:

- Strategies and action plans addressing treatment and disposal of municipal sewage; reduction, recycling and composting of urban solid waste; control of levels of air pollutants in cities; reduction of point source discharges and air emissions from industrial installations; disposal of hazardous wastes; safeguarding the ecosystem and maintaining the integrity and biological diversity of species and habitats.
- Strategies that promote sustainable development, ICZM and integration of environmental protection into national development policies.
- National strategies that promote:
 - Raising public environmental awareness and supporting educational activities.
 - Capacity building to improve the scientific base, environmental policy formulation, professional human resources, institutional capacity and capability.

iv) Technical measures

- Pollution prevention, control and phase-out schemes regarding releases of SAP- MED priority substances and groups of pollutants; BAT, BEP, SCP, etc. In that respect, the National Budget (NBB) reports for 2008 and 2013 (latter in progress), which include data on pollution loads for priority substances, should be evaluated in relation to:
 - The extent to which a comprehensive inventory of the existing pollution sources in each river basin/administrative region in the coastal zone has been performed;
 - Classification of pollution sources into sectors according to Annex (I) of the LBS protocol;
 - Identification of the potential pollution sources (point versus diffuse sources) of each pollutant targeted by the SAP;
 - Quantification/estimation of the emissions/releases on the basis of the river basin/administrative region approach; and,

Guidelines on the preparation of 2013 national budget of pollutants (NBB) are presented in Appendix B.

- Use of PRTR for reporting purposes.
- Status of hotspots and sensitive areas:
 - The Contracting Parties had recognized in 2003 the list of pollution hotspots and sensitive areas in the Mediterranean. They were listed in the NAPs as priority areas for which interventions should be targeted.
 - There is a need for assessing the hotspots and sensitive areas against the updated criteria included in Appendix C⁵ which fully take into account GES targets.

The thematic groups are strongly recommended to refer to the midterm evaluation of SAP-MED/NAP implementation report⁵; country profiles and fact sheets completed by UNEP/MAP MED POL with contribution from the Contracting Parties; the national country and regional reports prepared by the UfM with regards to the investment portfolio of NAP implementation⁶; national state of the environment reports prepared during the period 2003-2013; Mediterranean state of environment reports for 2009, 2011 and 2012; ECAP sub-regional reports on pollution prepared by UNEP/MAP MEDPOL in 2010-2011; the initial integrated assessment report elaborated under ECAP in 2011; the joint report EEA-UNEP/MAP on the progress of H2020; In addition to the UNEP/MAP transboundary analysis report and hotspot reports, information on pollutants' releases and trends can be found in the initial assessment, GES and targets reports prepared in the framework of the EU Marine Strategy Directive by the respective EU member countries, as well as through EPRTR.

4.2 Defining Quantifiable Objectives, and as appropriate, Operational Targets

In line with the NAP midterm baseline assessment, the Contracting Parties need to establish a set of "quantifiable objectives" and as appropriate "operational targets" for land-based sources. The aim is to achieve the ECAP–GES and Regional Plans targets in the framework of the SAP-MED. In this regard, it is noted that the SAP-MED objectives are defined based on the TDA 2003 baseline.

A comprehensive list of key commitments and obligations stipulated in the ECAP–GES and regional plans targets in the framework of the SAP-MED has been compiled in Appendix A for indicative purposes and with the view to facilitate the work of the Parties (i.e. the thematic groups) when elaborating their specific quantifiable objectives and where appropriate operational targets. These requirements are classified according to policy frameworks, legal/institutional structures and pollution prevention and control measures. For each of these three headings, commitments and obligations are highlighted based on SAP- MED sector/substance, along with deadlines for achievement. In referring to these requirements, it is possible for each thematic group to define the specific quantifiable objectives and operational targets needed for the NAP updating process.

4.3 Identifying Gaps/Issues

A gap analysis is performed to define the gaps between the existing baseline,⁷ which reflects the current situation, and the desired targets that constitute the aim. This process is referred to as "baseline mapping".

Based on the list of quantifiable objectives, and where appropriate operational targets, and with reference to the elaborated midterm baseline, the thematic groups would investigate and assess the gaps between the midterm baseline and the requirements of the binding measures. This analysis would focus on:

i) Description of the gaps and issues at the policy/legal/regulatory levels, in addition to other pollution prevention and control measures and monitoring/reporting aspects.

⁵ UNEP(DEPI)/MED WG.393 inf.3. Midterm Evaluation of SAP/NAP Implementation.

⁶ UNEP(DEPI)/MED WG.393 inf.4. Final Report on Update Priority Investment Projects for Protecting the Mediterranean Sea from pollution.

⁷ With an extrapolation up to 2025 and population and economic growth.

- ii) Description of information gaps and issues for optimal monitoring required under the ecosystem approach for Objective 5 regarding eutrophication, Objective 9 dealing with contaminants, and Objective 10 on marine litter and other LBS Protocol requirements.
- iii) Assessment of hotspots based on the updated criteria included in Appendix C with the aim to reclassify hotspots as appropriate whereby each newly classified hotspot is an issue on its own that needs to be addressed in the updated NAP.

Hence, the outcome of the gap analysis is a list of issues of legal, policy or technical nature. Since it is not possible to address all issues at the same time in the NAP, some sort of prioritization to rank from most to least important is required. Prioritization of issues and identification of potential measures derived from the gap analysis is presented in the next step.

4.4 Prioritizing Issues and Identifying Potential Measures

In this step, a systematic methodology for ranking issues and hotspots, which were identified through the gap analysis and for identifying potential measures, is presented. In principle, each sector/substance has its own gaps or issues, which may be legal, policy or technical in nature. Different administrative region(s)/river basins will have different issues for the same sector/substance. The degree of importance of each issue will depend on its impact and the significance of that impact on aspects such as human health and the marine environment. For the purpose of ranking issues, the criteria of the 2004 NAP Guidelines are proposed in Appendix D⁸ for indicative purposes. An issue/impact matrix can be utilized in order to make the preliminary assessment of the relative importance of the different impacts on the coastal areas including marine environment. The derived issues are scored in the matrix according to their relevance to the national environmental priorities taking into consideration the legally binding measures, the ECAP GES targets, the SAP targets and the requirements of the regional plans. The thematic groups are encouraged to agree on the weights assigned to different sector/substances with a view to ensure consistency is assessing the required impacts

Following the prioritization process, potential measures are identified/prioritized. These measures and their programme consist of possible actions for the management of land-based activities in order to meet commitments under the ECAP-GES and Regional Plans targets in the framework of SAP-MED. The measures may take several modes of action such as technical, legislative/regulatory, economic and policy-driven. Actions that may <u>indirectly</u> and only over long timeframes affect environmental status, such as research activities, should be considered as supplementary and contributing to specific measure implementation.

The TC coordinates with the thematic groups for identifying appropriate programme of measures to be included in the NAP. The TC also coordinates between all actors for common intervention areas such as policy and legal issues, monitoring, enforcement and reporting. In developing the management options, the TC should focus on the SAP- MED sectoral programmes, namely:

- i) Municipal wastewater collection and treatment.
- ii) Municipal solid waste and marine litter.
- iii) Air pollution.
- iv) Toxic, Persistent and Liable to Bioaccumulate (TPB).
- v) Heavy metals.
- vi) Organohalogen compounds.
- vii) Radioactive substances.
- viii) Industrial wastewater treatment including food industry.
- ix) Agricultural activities including livestock and farming.
- x) Hazardous wastes.

The prioritized lists of potential measures are first developed on the regional level. These are collected by the TC and combined into a single list, for each region/river basin, and for all SAP sectors/substances. The

⁸ This Appendix may be adjusted following the update of the list of priority contaminants in the Mediterranean.

regional lists are subsequently combined by the TC into a single national priority list of potential measures for all sectors/substances.

4.5 Selecting the Programme of Measures for Pollution Prevention and Control

The key objective of this phase is to select the programme of measures for pollution prevention and control from the single combined national priority list of potential measures. The purpose of this exercise is to identify the specific and integrated measures to be included in the NAP. This is accomplished by conducting cross-cutting analyses for the potential measures of national priority. Measures need to be evaluated based ability to integrate with other NAP measures and policies, implementation cost, impact on marine environment, cost effectiveness/benefit, timetable for implementation, and technical feasibility. Some of these measures will require investment projects; implementation of BAT and BEP, SCP tools; others will need updates of legal instruments, institutional structures, policy frameworks, a major revision in a national sectoral strategy, some specific actions in hotspots, improved monitoring and enforcement legislation and institutional arrangements, or even new strategies for public participation and reporting. Guidance on cost-effectiveness and cost-benefit analysis is presented in Appendix G. Reference information on selecting management options that can be found in the technical guidelines produced by UNEP/MAP are listed in Appendix H.

The following factors should be considered when selecting the appropriate pollution prevention, control and phase-out and elimination measures:

- i) Details of the principal requirements under the ECAP-GES and Regional Plans targets in the framework of SAP-MED. These constitute a time-tabled list of actions that should be addressed in the NAP. These requirements (tabulated in Appendix A) should be examined on a case-by-case basis. Some of these actions have past deadlines and should have been accomplished in the initial NAP. Others do not have a fixed date (as per the SAP- MED); hence the Country has some freedom in specifying a suitable deadline. Actions may be policy, legal, institutional or technical in nature. Some require substantive investment and need additional preparatory work in order to develop its investment portfolio.
- ii) Links should be made, when appropriate, to relevant national initiatives to eliminate duplication or conflict and maximize efficiency (e.g. chemicals management, waste management and disposal, pollution prevention and control, sustainable development, etc.).
- iii) Improved complementarities should be achieved between NAP implementation under the Barcelona Convention with similar commitments and obligations under other relevant MEAs.
- iv) The administrative requirements for implementation of NAP actions should be considered. For actions requiring institutional and regulatory strengthening measures, it is recommended to address mechanisms for adoption into local law, and responsibilities for implementation. Therefore, it is proposed to develop a detailed "road map" to show what measures will be required, what actors are needed and what resources are necessary. The roles and responsibilities of key players should be detailed, along with a mechanism for implementation. The role and inputs required of international organizations and financial and technical resources required should also be detailed.
- v) A sustained participatory process of relevant stakeholders should be ensured.

In order to facilitate the implementation of critical measures that require significant investments, Countries are recommended to refer to the UfM study on midterm evaluation of the implementation of the investment portfolio of NAP⁶. The study contains recommendations regarding potential investment needs in the Mediterranean Countries to comply with Regional Plans obligations and targets and as appropriate with SAP MED 2025 targets. For that purpose, Countries are recommended to (i) update the list of projects identified in the UfM study with the main information attached to each of them (i.e. location, state of progress and funding, capacity and estimation of pollutants loads or costs) and (ii) develop projects' fiches for the top 10 to 15 priority national investment projects. Each fiche should include:

- i) Project rationale.
- ii) Clear de-pollution objectives.
- iii) Investment needs.

UNEP(DEPI)/MED WG.404/7 Annex IV Page 20

- iv) Potential internal/external financial resources for implementation.
- v) Link to national public investment policy.
- vi) Identification of key partners (including private sector).

It is also strongly recommended that roundtable or partnership meetings with representatives from key sectors and financial institutions be convened in order to involve them as stakeholders from the outset and promote the investment process. It is the responsibility of the NSC to undertake this task. The Secretariat will collaborate with relevant partners to provide the necessary support to Countries for the selection of priority investment needs and projects' fiches development based on common and environmental sound criteria. UfM has developed a number of criteria in cooperation with UNEP/MAP⁶ that require further analysis and finalization. These will be provided to the Countries for consideration at a later stage following discussion and agreement by the MEDPOL FPs.

It has to be noted that the existing Horizon 2020 Initiative is entering into a new phase 2015-2020 which will provide funding for capacity building, technical assistance and investments to support the implementation of the NAPs. Every effort should be made at national and regional levels to maximize the effectiveness of funding for the implementation of the NAPs.

In addition, it is recommended that Countries (i.e. technical committees) formulate a plan that assigns responsibilities, resources and budgets required for implementation of the NAP programme of measures. The plan should be presented and approved by the NSC.

It is recommended that the capacity building plan addresses the following issues:

- i) Formation of task teams composed, whenever possible, of existing specialized institutions and agencies already appointed by relevant ministries to perform specific tasks. Representatives of academia and various other sectors may also be involved.
- ii) Identification of priority areas where current capacity and capability need to be strengthened to implement the NAP. Priorities based on the need to meet obligations and country-priority issues would be highlighted.
- iii) Timetable for implementation of training plan summarizing the principal targets contained in the training strategy, outlining specific targets, milestones and performance and outcome indicators to allow progress to be reviewed and monitored.
- iv) Cost for implementation including projected costs of training measures. Incremental costs for measures would be identified and potential sources of funding for both incremental costs and baseline costs would be noted.

4.6 Developing the NAP Implementation Follow-up and Reporting Plan

The purpose of the NAP follow-up and reporting plan is to track performance of NAP implementation; to inform stakeholders and the Secretariat on work progress and achievements made; assess effectiveness of measures taken including capacity building and technical assistance activities/plans; and propose corrective measures as appropriate.

The Secretariat will assess the information provided by the Countries on NAP implementation to identify progress made and difficulties related to NAP implementation, and to tailor country-driven assistance to overcome challenges. In addition, the Secretariat will undertake regional synopsis for contributing to the preparation of the State of the Mediterranean Environment Report.

The outcome of the NAP follow-up and reporting plan is a set of time-bound performance indicators derived from: (i) ECAP pollution monitoring indicators in accordance with Article 12 of the Convention, Article 8 of the LBS Protocol, and (ii) the sources and management actions taken. It is recommended to streamline the regional plan indicators with NAP indicators to the extent possible.

It is the responsibility of the monitoring thematic group to develop the appropriate plan needed to follow-up performance of NAP implementation. This is achieved by means of follow up indicators whereby each

indicator provides a measure of the level of performance of the corresponding objective. The follow-up and reporting plan consists of:

- i) Details on type of information and data that need to be collected for each indicator (indicator fact sheet).
- ii) Frequency for collecting the relevant information and data that can assist in evaluating performance of NAP implementation.
- iii) Responsibility for collecting and analyzing collected information and data.
- iv) Responsibility for reporting the findings on the indicators.
- v) The Parties to whom the results of the indicators should be provided, with specific details on:
 - Public access to NAP implementation indicators.
 - National information system established or updated based on the SEIS principles.

The monitoring group derives the indicators from approved targets, and incorporates the state indicators already developed for the ECAP operational objectives. The monitoring group provides guidance for each indicator regarding:

- i) The required data and information;
- ii) Where this information can be found; and
- iii) Responsibility for data collection and analysis.

The monitoring group obtains approval of the TC and the NSC for the follow-up and reporting plan. The monitoring group coordinates with the Lead Agency for approval of the guidance notes for collection and analysis of information needed for the indicators. The monitoring group also coordinates with the Lead Agency for the development of the reporting mechanism on work progress and achievements made.

A list of indicators to be used for LBS, Dumping, HW Protocols, RPs and NAP implementation follow-up and reporting to the Secretariat is included in Appendix E. The Lead Agency is delegated with the responsibility for information collection and data analysis. The reporting frequency is yearly with a midterm evaluation in 2020 and final evaluation in 2025.

4.7 Drafting the NAP

The objective of this step is to produce a draft NAP document which is ready for distribution and discussion with relevant stakeholders. The TC is responsible for drafting the NAP document and for coordinating with the NSC for review and approval. The TC could draw on assistance from consultants, external experts and organizations if necessary.

The following points need to be considered during the drafting of the NAP document:

- i) The NAP should be presented as a policy tool at national, regional and local levels, fully reflected in the national policy documents.
- ii) The NAP should be developed as a solid communication tool for reach out to government officials and the public.
- iii) It is useful to present a clear structure of the NAP covering all aspects of implementation of the LBS protocol (i.e. policy, regulatory, pollution prevention, control and phase-out measures, hotspot elimination, monitoring, assessment and enforcement), and regionally legally binding measures to achieve Good Environmental Status.
- iv) A logical framework matrix may be useful to show clearly what steps must be taken to implement a proposed option, and what actions and resources are needed to make them possible. The log frame, illustrated in Appendix F, should address the following points:
 - Quantifiable objective/operational target and timetable for implementation.
 - SAP- MED area(s) where reduction will take place linked to the ECAP objectives and targets, and the relevant Regional Plan/Standards.
 - Measure/activity cost.
 - Leading institution and other stakeholders/partners and institutions involved.

- The reduction tracking method/monitoring (NBB, PRTR, and marine pollution monitoring).
- Capacity building needs.
- Indicators to measure performance.
- Monitoring tracking method.
- Risks and assumptions.
- v) A NAP document may include the following main topics:
 - Summary of achievements made in the initial NAP and challenges facing implementation of the updated NAP.
 - Assessment of the midterm implementation benchmark.
 - Quantifiable objectives or national targets.
 - Gaps analysis and identification and prioritization of issues.⁹
 - Priority measures/programmes of measures for the National Action Plan and timetable for implementation of measures.
 - Capacity building and technical assistance plan.
 - NAP implementation financial sustainability plan.
 - NAP implementation follow-up and reporting system plan.
 - Public information, awareness raising and education plan.
 - Revised list of hotspots and sensitive areas.
 - List of investment needs with analysis of coherence between them and ECAP, regional plans and, as appropriate, SAP targets, and with 10 to 15 summary project fiches on priority investment measures.

Appendix F contains detailed outline and guidance information for drafting the updated NAP.

5. Other technical aspects of the NAP updating process to be further developed in consultation with the Contracting Parties

Updating of some of the technical aspects of the NAPs will require further elaboration in consultation with all Contracting Parties. These include:

- 1. Criteria proposed for prioritizing sectors, substances and other environmental considerations.
- 2. Considerations for future regional plans in the framework of art. 15 of the LBS Protocol.
- 3. UfM developed a number of criteria in cooperation with UNEP/MAP with regards to project prioritization.⁶ Such criteria require further analysis and finalization by the Contracting Parties.

⁹ In case of past legally binding targets not met, more detailed actions to get in conformity will be described.

APPENDIX A. Requirements of the Ecosystem Approach targets and Regional Plans in the framework of SAP-MED

This Appendix includes a list of the requirements and obligations to be fulfilled by the Contracting Parties for implementation of their National Action Plans (NAPs).

These requirements were derived from the following measures:

- a)Strategic Action Programme (SAP-MED), 1997.
- b) Decision IG.19/7 "Regional Plan on the Reduction of BOD₅ from Urban Wastewater".
- c)Decision IG.19/8 "Regional Plan on the Elimination of Aldrin, Chlordane, Dieldrin, Endrin, Heptachlor, Mirex and Toxaphene".
- d) Decision IG.19/9 "Regional Plan on the Phasing Out of DDT".
- e)Decision IG.20/8.1 "Regional Plan on the Reduction of Inputs of Mercury".
- f) Decision IG.20/8.2 "Regional Plan on the Reduction of BOD5 in the food sector".
- g) Decision IG.20/8.3.1 "Regional Plan on the Elimination of Alpha hexachlorocyclohexane; Beta hexachlorocyclohexane; Hexabromobiphenyl; Chlordecone; Pentachlorobenzene; Tetrabromodiphenyl ether and Pentabromodiphenyl ether; Hexabromodiphenyl ether and Heptabromodiphenyl ether; Lindane; Endosulfan, Perfluorooctane sulfonic acid, its salts and perfluorooactane sulfonyl fluoride".
- h) Decision IG.20/8.3.2 "Regional Plan on the Phasing out of Lindane and Endosulfan
- i) Decision IG.20/8.3.3 "Regional Plan on the Phasing out of Perfluorooctane, Sulfonic Acid, its salts and Perflourocotane Sulfonyl Fluoride
- j) Decision IG.20/8.3.4 "Regional Plan on the Elimination of Alpha hexachlorocyclohexane, Beta hexachlorocyclohexane, Chlordecone, Hexabromobiphenyl, Pentachlorobenzene
- k) Decision IG.20/9 "Criteria and Standards for bathing waters quality".
- 1) Decision IG.20/10 "Adoption of the Strategic Framework for Marine Litter Management".
- m) Decision IG.21/3 on the Ecosystems Approach including Adopting Definitions of Good Environmental Status (GES) and Targets.
- n) Decision IG.21/7 "Regional Plan on Marine Litter Management in the Mediterranean".

The requirements are categorized into three groups:

- a) Policy framework.
- b) Legal instruments and institutional arrangements.
- c) Pollution prevention and control measures.

For each of these groups, the requirements are further classified into the following SAP- MED sectors, along with its origin in [brackets]:

- a) Urban environment
- b) Industrial development
- c) Physical alterations and destruction of habitats
- d) Monitoring and inspection
- e) Capacity building
- f) Public participation
- g) Reporting.

Sec Subs	tor tance	Policy Requirements of ECAP and Regional Plans Targets in the framework of the SAP-MED	Timetable
	ıt	Promotion of separate collection of rain waters and municipal wastewaters [SAP- MED Requirement]	Not specified ¹
	Freatmer	Promotion of reuse of treated effluents for the conservation of water resources [SAP- MED Requirement]	Not specified ¹
	Municipal Wastewater Treatment	Limit concentrations of key nutrients in the marine environment to levels which are not conducive to eutrophication ² [ECAP Requirement]	2015
	icipal W	Prevention of direct and indirect effects of nutrient over-enrichment in the marine environment [ECAP Requirement]	2015
	Mun	Ensuring that water quality in bathing waters and other recreational areas does not undermine human health ³ [Regional Plan Requirement]	2015
onment		Minimization of impacts related to properties and quantities of marine litter in the marine and coastal environments ⁴ [Regional Plan Requirement]	2015
Urban Environment		Control of impacts of litter on marine life to the maximum extent practicable ⁵ [Regional Plan Requirement]	2015
Urba	ste	Reduction of fraction of plastic packaging waste that goes to landfill or incineration [Regional Plan Requirement]	2019
	Solid Waste	Ensuring adequate urban sewer systems, WWTP and waste management systems to prevent run-off and riverine inputs of Marine Litter [Regional Plan Requirement]	2020
		Application of cost effective measures to prevent any marine littering from dredging activities [Regional Plan Requirement]	2020
	the f	Urban solid waste management is based on reduction at source with the following waste hierarchy: prevention, re-use, recycling, recovery, and environmentally sound disposal [SAP- MED Requirement]	2025
	Air Pollution	Promotion of traffic management that prioritize the use of public transport [SAP- MED Requirement]	Not specified ¹

¹ Deadline is not specified in the SAP.

² Concentrations based on local hydrological, chemical and morphological characteristics of the unimpacted marine region.

³Based on concentrations of intestinal enterococci.

⁴ Measured based on trends in amounts of litter in the water column, including micro-plastics, and on seafloor.

⁵ Measured based on trends in the amount of litter ingested by or entangling marine organisms, especially mammals, marine birds and turtles.

Sec Subst		Policy Requirements of ECAP and Regional Plans Targets in the framework of the SAP- MED (continued)	Timetable
nent	Hg, Cd, lic	Application of BAT and BEPs for environmentally sound management of POPs [Regional Plan Requirement]	Deadline passed ⁶
evelopı	avy Metals (Organometal Compounds	Concentration of priority ⁷ contaminants in biota, sediment or water is kept within acceptable limits [SAP- MED Requirement]	Not specified ¹
Industrial Development	POPs, Heavy Metals (Hg, Pb), Organometallic Compounds	Minimization of effects of released contaminants to the marine environment such as not to give rise to acute pollution events [ECAP Requirement]	2015
In	POPs	Prevention of acute pollution events and minimization of their impacts [ECAP Requirement]	2015
Phys Alterati Destruc Hab	ons and ction of	Safeguard of the ecosystem function and maintenance of the integrity and biological diversity of species and habitats [SAP- MED Requirement]	Not specified ¹
Capa	acity	Support, promotion and facilitation of programmes of assistance in pollution control and reduction in the area of scientific, technical and human resources [SAP- MED Requirement]	Not specified ¹
	Building	Support, promotion and facilitation of capacities to apply, develop and manage access of cleaner production technologies as well as Best Available Techniques (BAT) and Best Environmental Practices (BEP) [SAP- MED Requirement]	Not specified ¹
		Facilitation of public access to scientific knowledge and activities for protection and management of the environment [SAP- MED Requirement]	Not specified ¹
		Mobilization, participation and involvement of major actors concerned in protection and management of the environment (local and provincial communities, economic and social groups, consumers, etc.) [SAP- MED Requirement]	Not specified ¹
	Public Participation	Enhancement of public awareness and education of pollution, and involvement of various stakeholders with regard to marine litter management including activities related to prevention and promotion of sustainable consumption and production [Regional Plan Requirement]	2015
	Seek direct cooperation with other Contracting Parties, with assistance of the MEDPOL or competent international and regional organizations, to address trans-boundary marine litter cases [Regional Plan Requirement]	As appropriate	
		Provision of information to the public about bathing water quality and implemented management measures [Regional Plan Requirement]	2016
Reporting		Application of a unified reporting system for implementing the provisions of the Barcelona Convention, the Protocols, the SAP-MED, the Regional Plans and ECAP objectives [SAP-MED Requirement]	Not specified ¹

⁶ Deadline specified in the binding measure precedes the date of this document.

⁷ Priority contaminants as listed under the Barcelona Convention and LBS Protocol.

Sec Subst		Legal Requirements of the Regional Plans in the framework of the SAP- MED	Deadline
	Wastewater ment	Adopt emission limit values (ELV) for BOD5 in urban wastewater after treatment in accordance with the requirements of the "regional guideline on the reduction of BOD5 from urban waste water" [Regional Plan Requirement]	2015 or 2019 ⁸
ment	Municipal Wastewater Treatment	Enforce the adopted ELVs by monitoring discharges from municipal wastewater treatment plants into the environment [Regional Plan Requirement]	2015 or 2019 ⁸
Urban Environment	Vaste	Adopt preventive measures to minimize inputs of plastic in the marine environment ⁹ [Regional Plan Requirement]	2017
Ur	Urban E Solid Waste	Enforce measures to combat illegal dumping including littering on beaches and illegal sewage disposal in coastal zones and rivers [Regional Plan Requirement]	2020
Air		Improve processes for inspection and maintenance of vehicles and renovation of the oldest vehicles [SAP- MED Requirement]	Not specified ¹
	anometallic	Prohibit and/or take legal and administrative measures necessary to eliminate the production and use, import and export of POPs and their wastes [Regional Plan Requirement]	Deadline passed ⁶
Industrial Development	als (Hg, Cd, Pb), Organometallic Compounds	Prohibit the installation of new Chlor alkali plants using mercury cells and vinyl chloride monomer production plants using mercury as a catalyst [Regional Plan Requirement]	Deadline passed ⁶
Industrial [avy Metals (Hg Comp	Adopt National ELVs for mercury emissions based on values included in the "regional plan on the reduction of inputs of mercury" from other than Chlor Alkali industry ¹⁰ [Regional Plan Requirement]	2019
	POPs, Heavy Met	Cease releases of mercury from the activity of Chlor alkali plants [Regional Plan Requirement]	2020

_

⁸ Depending on national circumstances and respective capacities.

⁹ Measures may include "Extended Producer Responsibility", "Sustainable Procurement Policies", "Voluntary Agreements with Retailers and Supermarkets", fiscal and economic instruments", establishment of [mandatory] deposits, return and restoration systems, and establishment of procedures and manufacturing methodologies.

¹⁰ Chemical industries using mercury catalysts, batteries industry, non-ferrous metal industry, waste treatment, incineration plants.

Sector Substance	Legal Requirements of the Regional Plans in the framework of the SAP- MED (continued)	Deadline
	Establish a monitoring programme of the inputs of priority pollutants identified in the SAP- MED and of the quality of the marine environment [SAP- MED Requirement]	Deadline passed ⁶
	Establish systems of inspection to ensure compliance with conditions laid down in the authorizations and regulations [SAP- MED Requirement]	Deadline passed ⁶
	Establish a permanent river water quality/quantity register [SAP- MED Requirement]	Deadline passed ⁶
Monitoring and Inspection	Monitor releases of mercury into water, air and soil in order to verify compliance with the requirements [Regional Plan Requirement]	2015
	Monitor discharges from municipal wastewater treatment plants and take necessary measures to enforce national regulations [Regional Plan Requirement]	2015 or 2019 ⁸
	Monitor bathing water quality ¹¹ [Regional Plan Requirement]	2016
	Design National Monitoring Programme on Marine Litter [Regional Plan Requirement]	2017
Public Participation		
	Collect information on the state of treatment and disposal of liquid and solid wastes [SAP- MED Requirement]	Not specified ¹
	Prepare bathing water profiles or beach profiles ¹² [Regional Plan Requirement]	2016
	Establish Regional Data Bank on Marine Litter [Regional Plan Requirement]	2016
Reporting	Publish a report on the State and Evolution of the Mediterranean Environment [SAP- MED Requirement]	On regular intervals
	Report on the implementation of the measures on the reduction of BOD5 from urban waste water and on their effectiveness [Regional Plan Requirement]	On a biannual basis
	Report on the implementation of the National Marine Litter Monitoring Programme [Regional Plan Requirement]	On a biannual basis

11 Classify findings as "excellent", "good", "sufficient' or "poor quality", with each classification linked to bacteriological quality.

¹² Profiles consist of information about physical, geographical and hydrological characteristics of a bathing water and use to assess sources of pollution, dispersion routes, risks of contamination and negative impacts in order to implement appropriate mitigation measures.

Sec Subst		Pollution Reduction Measures under the Regional Plans in the framework of the SAP- MED and ECAP	Deadline
	ewater	Coastal cities and urban agglomerations of more than 100,000 inhabitants are connected to a sewer system [SAP- MED Requirement]	Deadline passed ⁶
	Municipal Wastewater Treatment	Ensure that all agglomerations of more than 2000 inhabitants collect and treat their urban wastewater before discharging them into the environment ¹³ [Regional Plan Requirement]	2015 or 2019 ⁸
	Munic	Take necessary measures to establish adequate urban sewer and wastewater treatment plants that prevent run-off and riverine inputs of litter [Regional Plan Requirement]	2020
ent		Establish environmentally suitable and economically feasible systems of collection and disposal of urban solid waste in cities of more than 100,000 inhabitants [SAP- MED Requirement]	Deadline passed ⁶
Urban Environment	Waste	Implement programmes on regular removal and sound disposal of accumulations/hotspots of marine litter [Regional Plan Requirement]	2019
Urban	Urban Envir	Implement adequate waste reducing/reusing/ recycling measures in order to reduce the fraction of plastic packaging waste that goes to landfill or incineration without energy recovery [Regional Plan Requirement]	2019
		Close to the extent possible existing illegal solid waste dump sites [Regional Plan Requirement]	2020
	Air Pollution	Promote the introduction of buses using gaseous fuel or other alternative forms of energy instead of diesel oil [SAP- MED Requirement]	Not specified ¹
		Pursue increased regional and domestic natural gas development projects in order to substitute high sulfur fuel oil with natural gas and natural gas conversion for urban proximities [SAP- MED Requirement]	Not specified ¹
)),	Identify stock piles consisting of or containing POPs [Regional Plan Requirement]	Deadline passed ⁶
lopment	lopment (g, Cd, Pb),	Phase out inputs of the 9 pesticides and PCBs and reduce inputs of unwanted contaminants: hexachlorobenzene, dioxins and furans [Regional Plan Requirement]	Deadline passed ⁶
Industrial Developmen	POPs, Heavy Metals (Hg, Cd, P Organometallic Compounds	Phase out to the fullest possible extent discharges, emissions and losses of organomercuric compounds and reduce those of organolead and organotin compounds [SAP- MED Requirement]	Deadline passed ⁶
Indus	, Heavy	Identify existing sites which have been historically contaminated with mercury [Regional Plan Requirement]	Deadline passed ⁶
	POPs Or	Apply environmentally sound management measures to sites which have been historically contaminated with mercury [Regional Plan Requirement]	2015

_

¹³ Secondary treatment shall be applied for discharges from urban wastewater treatment plants. Primary treatment shall be applied for discharges from marine outfalls.

Sec Subst		Pollution Reduction Measures of the Regional Plans in the framework of the SAP- MED and ECAP(continued)	Deadline
		Achieve environmentally sound management of metallic mercury from the decommissioned plants [Regional Plan Requirement]	To be achieved following decommissi on
	etals lic inued)	Progressively reduce total releases of mercury (to air, water and to products) from existing Chlor alkali plants until their final cessation [Regional Plan Requirement]	2020
	POPs, Heavy Metals Organometallic Compounds (continued)	Take appropriate measures to isolate and contain mercury containing wastes [Regional Plan Requirement]	2025
	OPs, Org npou	Phase out inputs of PAHs [SAP- MED Requirement]	2025
(p)	Po Cor	Phase out discharges and emissions and losses of mercury, cadmium and lead [SAP- MED Requirement]	2025
nent (<i>continue</i>	Other heavy metals ¹⁴	Eliminate to the fullest possible extent pollution of the Mediterranean Sea caused by discharges, emissions and losses of zinc, copper and chrome [SAP- MED Requirement]	2025
Industrial Development (continued)	Organohalo gen compounds	Eliminate to the fullest possible extent pollution caused by discharges, emissions and losses of organohalogen compounds [SAP-MED Requirement]	2025
	Radioactive substances	Eliminate to the fullest possible extent inputs of radioactive substances [SAP- MED Requirement]	2025
	ts and nded	Reduce nutrient inputs, from agriculture and aquaculture practices into areas where these inputs are likely to cause pollution [SAP-MED Requirement]	2025
	Nutrients suspend solids ¹	Dispose all wastewater from industrial installations which are sources of BOD, nutrients and suspended solids [SAP- MED Requirement]	2025
	Hazardous wastes ¹⁷	Dispose all hazardous wastes in a safe and environmentally sound manner [SAP- MED Requirement]	2025

Other heavy metals include Zinc, Copper, chromium.
 Halogenated aliphatic and aromatic hydrocarbons, Chlorinated phenolic compounds and organohalogenated annual and aromatic hydrocarous, shalogenated pesticides.

16 These include industrial wastewater and agriculture.

17 These include obsolete chemicals, luboil and batteries.

UNEP(DEPI)/MED WG.404/7 Annex VI, Appendix A Page 8

Sector Substance	Pollution Reduction Measures of the Regional Plans in the framework of the SAP- MED and ECAP (continued)	Deadline
Physical Alterations and Destruction of Habitats	Restore marine and coastal habitats that have been adversely affected by anthropogenic activities [SAP- MED Requirement]	Not specified ¹
	Remove existing accumulated litter from Specially Protected Areas of Mediterranean Importance (SPAMI) and litter impacting endangered species ¹⁸ [Regional Plan Requirement]	2019
Public Participation	Public Explore and implement National Marine Litter Cleanup Campaigns; participate in International Coastal Cleanup Campaigns and Programmes: apply "Adopt-a-Beach" or similar practices; and apply	

-

¹⁸ Endangered species listed in Annexes II and III of the SPA and Biodiversity Protocol.

APPENDIX B. Guidelines on National Budget of Pollutants (NBB)

Table of Contents

1.	INTRODUCTION	2
2.	OBJECT AND SCOPE OF THE NBB UPDATED GUIDELINES	2
3.	NBB CALCULATION	3
3.3.2. 3.3.3. 3.3.4.	Determining the administrative region/s Mapping the emission sources within the basin. Preparing the NBB database Industrial activities Atmospheric emissions from transport Information concerning streams flowing into the Mediterranean Information concerning unregulated landfills Information concerning domestic wastewater discharge Estimating air pollutants that are deposited into the Mediterranean. Consolidating the NBB database.	
4.	MED POL INFO SYSTEM	11
4.6.	INTRODUCTION SYSTEM OVERVIEW USER PROFILES AND ROLES NBB DATABASE DESCRIPTION REPORTING DATA FLOW H2020 indicators GUI – SYSTEM FUNCTIONALITIES/MODULES Import process design	1112131517
5.	NBB AND E-PRTR HARMONIZATION	19
6	DEFEDENCES	21

1. Introduction

In the framework of the operational strategy for the implementation of the Strategic Action Programme (SAP-MED), adopted by the 12th Meeting of the Contracting Parties to the Barcelona Convention (Monaco, November 2001), the Mediterranean countries should prepare a National Budget (NBB) of emissions/releases for the SAP-MED targeted pollutants covering all the substantial Land Based Sources. The assessment of pollutants' loads constitute an important tool for both identifying and prioritizing issues to be addressed in the NAPs and evaluating the level of achievement of SAP MED targets through the implementation of the NAPs. In this context, the Countries prepared their first NBB in 2003 followed by the second in 2008 based on 2003 agreed NBB guidelines.

In view of NAP update as mandated by COP 18, Istanbul Turkey, 2013, the Secretariat developed the Guidelines for updating NAPs that comprised a number of technical annexes including one annex containing the updated NBB guidelines.

The updated NBB guidelines presented in this Appendix B take into account comments made during the meetings of MED POL FP in March and December 2014 including proposals to ensure the NBB harmonisation with PRTR. The guidelines contain four principal sections addressing:

- a) NBB object and scope
- b) NBB calculation
- c) NBB InfoSystem
- d) NBB and PRTR harmonization

2. Object and scope of the NBB updated guidelines

These guidelines have been prepared in order to assist the countries in the estimation of Baseline Budget (NBB) for the SAP MED targeted pollutants. They are designed to be applicable to all countries.

They include the methodological principles for the gathering of data and information concerning the loads of pollutants discharged in the Mediterranean by land based sources in case no monitoring of inputs in the marine environment is in place. It also includes a detailed description of the steps that should be followed for the calculation of the total loads discharged by the various land based sources of pollution, either from PRTR data or discharge permits or on the basis of Emission Factors.

The scope of the loads of pollutants is:

- Liquid loads discharge by industrial activities, municipal wastewater, effluents from wastewater treatment plants, leachates from landfills, pollution loads from coastal streams and runoff.
- Atmospheric emissions point source emissions and major area sources.

As for sector categories and pollutants, SAP MED covers the following categories of substances based on Annex I.C of the LBS Protocol and selected as priorities. They both cover urban environment and industrial development, radioactive substances and hazardous waste have been removed for not being within NBB scope:

Table 1. SAP MED sectors, categories and substances.

Sector	Category	Substances
Urban environment	Municipal wastewater Municipal solid waste Air pollutants	
Industrial development	Toxic, Persistent and Liable to Bioaccumulate (TPB) Other heavy metals	Aldrine DDT Dieldrine Endrine Chlordane Heptachlor Mirex Toxaphene Hexachlorobenzene PCB/PCT PCDD/PCDF PAH Mercury Cadmium Lead Organometallic compounds Zinc Copper Chrome
	Organohalogen compounds	Chlorinated solvents Chlorinated paraffins Chlorobenzenes Polychlorinated naphtalenes (PCNs) Polybrominated diphenyl ethers and polybrominated biphenyls Chlorophenols Lindane Chlorophenoxy acids
	Nutrients and suspended solids	BOD ₅ Nutrients Suspended solids

As a minimum, NBB should cover all the pollutants evaluated as priority substances agreed by MEDPOL Focal points at their meeting held in Aix en Provence, France in November 2009 and listed in Annex II of Decision IG.21/3. Currently, this list is in the update process.

Sector categories (30) are established in Annex I.A of the LBS Protocol. Thus a number of subsectors (up to 97) are defined for each sector.

3. NBB calculation

The approach to 2013 NBB includes the following primary stages:

- 1. Determine the areas from which liquid and air emissions may reach the Mediterranean.
- 2. Map all emission sources in the area of interest.
- 3. Gather emission data for all emissions sources.
- 4. Assess the portion of total emissions that eventually reach the Mediterranean.
- 5. Consolidate data and avoid redundancy where duplicates occur.

3.1. Determining the administrative region/s

The first step for estimating the NBB is to identify the administrative region/s in which the land-based sources of pollution affecting the Mediterranean Sea are located, that is, the identification of the administrative region/s that best fits the basin area. This should be done for liquid and air emissions separately.

(a) Basin Area for liquid emissions

In this area, liquid emissions discharged by various sources have the potential to eventually be deposited in the Mediterranean, either by direct disposal of wastewater into the sea, or indirectly by runoff and wastewater disposal in streams reaching the Mediterranean.

The main contributors of liquid emissions are industrial activities, urban sewage and wastewater, runoff, and agricultural activities.

The determination of the basin area will be made with respect to the following routes of marine of emission:

- Direct marine discharge by point sources.
- Discharge to coastal streams by point sources.
- Runoff (into coastal streams).
- Direct Runoff (to seawater).

The determination of the area of influence has to be made individually for every territory or region. Generally, the boundaries set by the drainage basin can be used to determine the area of influence. In case this basin is too vast, it can be divided into sub basins according to the geographical characteristics while considering the potential reduction in pollutant loads along the route (e.g. according to degradation, adsorption etc.).

As an alternative to assessing the total runoff pollutant loads, it can also be assumed that all runoff drain goes to stream channels. Based on this assumption, pollutant loads can be assessed by sampling the pollutant loads downstream prior to the intersection with the sea.

(b) Air Basin for Atmospheric Emissions

The determination of the area from which atmospheric emissions have the potential to be carried and deposited into the Mediterranean is based on climatic and geographical analysis for each basin. The air basin will be determined for every territory or region with respect to the following:

• Proximity to the Mediterranean coast.

• Characteristic wind regime (significant portion of time in which the wind blows with a seaward component).

3.2. Mapping the emission sources within the basin

Accurate information on liquid and atmospheric sources of pollution and related activities should be mapped within their suitable basin. The general categories of emission sources are:

- Industrial activities,
- Transportation sources,
- Stream heads,
- Waste water treatment plants,
- Landfill runoffs,
- Any other category.

Once sources of pollution are determined, they should be classified according to the corresponding sector (Annex I.A of the LBS Protocol) and subsector.

3.3. Preparing the NBB database

After identifying all emission sources in the basin, a database containing emission data from all sources has to be established. Accurate, local data should be preferred wherever possible. After the available information was examined and verified, information gaps should be identified and completed if possible.

The following are the principle data sets required for a complete estimation of all pollutant loads reaching the Mediterranean Sea:

- Information concerning all industrial activities in the relevant area liquid and atmospheric emission loads.
- Information concerning atmospheric emissions from vehicles.
- Information concerning all streams that flow into the Mediterranean specific pollutant loads/concentration, flow volume.
- Information concerning unregulated landfills leachate loads, runoff, and pollutant permeation to groundwater bodies that are linked to the Mediterranean water.
- Information concerning domestic wastewater discharge direct marine discharge, collection and treatment, and effluent quality in the WWTP outlet when disposed to streams/sea.

Recommended data sources for each category are described in the next sections:

3.3.1. Industrial activities

The recommended data sources are prioritized according to the following order of precedence:

(a) Using PRTR data

PRTR reported data constitutes a good database for liquid and atmospheric emissions which is based upon actual installation-level data on production, energy and resource consumption, emission reduction, etc. This data usually undergoes quality control and is generally the best source of overall emission estimation.

Concerning E-PRTR initiative in particular, Mediterranean countries are required to address some gaps in order to convert E-PRTR into NBB data. The following table shows main differences between NBB and E-PRTR approaches:

Table 2. Comparison between NBB and E-PRTR.

Issue	NBB	E-PRTR
Geographical scope	Administrative regions located in drainage basins that outflow into the Mediterranean.	All regions and river basin districts
Source type	Point sources (industry and urban centers).	Industrial facilities and diffuse sources ¹ .
Scope of point sources	All point sources irrespective of their capacity.	 Only if the facility exceeds the following thresholds: a) falls under at least one of the 65 E-PRTR economic activities listed in Annex I of the E-PRTR Regulation and exceeds at least one of the E-PRTR capacity thresholds b) transfers waste off-site which exceed specific thresholds set out in Article 5 of the Regulation c) releases pollutants which exceed specific thresholds specified for each media - air, water and land - in Annex II of the E-PRTR Regulation
Media	Water and air	Amounts of pollutant releases to air, water and land as well as off-site transfers of waste and of pollutants in waste water
Emission scope	Direct emissions to drainage basins or into the sea.	Direct emissions and indirect emissions (going to an external treatment plant).
Sector categories	 Sectors according to LBS Protocol 30 categories Subsectors: 97 categories 	Annex I of the E-PRTR Regulation: 9 sector categories NACE Main Economic Activity 65 categories
Groups of pollutants	 Hydrocarbons Metals and compounds Nutrients, SS and BOD/TOC Organohalogen Other atmospheric pollutants 	 Greenhouse gases Other gases Heavy metals Pesticides Chlorinated organic substances Other organic substances Inorganic substances

¹ The E-PRTR Regulation (Article 8) requires the Commission, assisted by the European Environment Agency, to include in the E-PRTR information on releases from diffuse sources, where such information exists and has already been reported by Member States.

Issue	NBB	E-PRTR
	 Other inorganic compounds Other organic compounds 	
Method of quantification	 a) Measurement of the concentration levels of emissions at the source and quantification using additional data on the source activity. b) Estimation of emissions based on emission factors and industrial activity rates, material flow, etc. 	 a) Measured (M): Release data are based on measurements. Additional calculations are needed to convert the results of measurements into annual release data. b) Calculated (C): Release data are based on calculations using activity data (fuel used, production rate, etc.) and emission factors or mass balances. c) Estimated (E): Release data are based on nonstandardized estimations.

To address such gaps and in view of NBB and E-PRTR harmonization, some conceptual and technical adjustments are proposed within these guidelines, which are described in section 5.

(b) Direct measurements

Where a PRTR program is not implemented or available PRTR data need to be complemented with additional sources/installations, the elementary database should be composed using the next best information source available, which is installation-specific data on direct measurements.

This calculation usually provides the most reliable and exact results, assuming that the equipment complies with common standards, is fit for use, calibrated for the correct emission rate, is suitable for the emission that is measured and if the sampling is performed at the proper frequency.

Direct measurement includes:

- Calculation of emissions into the air from sampling results:
 - o By creating an emission factor,
 - o By activity hours.
- Calculation of emissions into the air from continuous monitoring data.
- Calculation of releases and transfers to effluents from sampling data.

(c) <u>Indirect monitoring</u>

Indirect monitoring is based on a connection between the characteristics of the industrial process and the emissions.

This method may be applied in a process in which the emissions depend directly on the conditions of the process for which the measurement is performed. Releases and transfers to effluents from industrial processes are usually a function of process characteristics, such as temperature, pressure or acidity; and therefore constitute a candidate for calculating the quantity using indirect monitoring

UNEP(DEPI)/MED WG.404/7 Annex IV, Appendix B Page 8

data. In any case indirect monitoring is used to verify the connection between the monitored parameter and the emission.

(d) Discharge permits

If no reporting data from the industrial installation is available, the assessment of pollutant loads can be made according to the discharge loads approved in the permit.

(e) Emission factors

Industrial activities for which previous emission data/information are not available, pollutant loads can be evaluated using emission factors. Emission factors are numbers that may be multiplied by a rate of activity or rate of production of any installation (such as energy generation, water consumption, fuel consumption).

The UNEP/MAP report on industrial emission factors (UNEP/MAP, 2014b) includes a set of emission factors for liquid and atmospheric emission from the majority of industrial activities.

3.3.2. Atmospheric emissions from transport

Assessing the emission loads from transportation activities is typically complex and requires the use of modeling. Because of the inherent complexity of the models, previous analysis of the transportation sector is preferable. If no such analysis is available, calculation could be done using the overall fuel consumption and available emission factors as described in UNEP/MAP report on industrial emission factors (UNEP/MAP, 2014b).

3.3.3. Information concerning streams flowing into the Mediterranean

The coastal streams that flow into the Mediterranean act as an output for both area source emissions such as agricultural and urban runoff, and point source emissions such as industrial activities with direct discharge to the streams. The assessment of pollutant loads from these sources can be done by sampling as far downstream as possible, and multiplying the average pollutant concentration by the average flow volume. In order to avoid redundancy, data from stream sampling and point source emissions should be prioritized (see section 3.5 for database consolidation).

3.3.4. Information concerning unregulated landfills

Unregulated landfills are a source of leachate, polluted runoff, and possible groundwater pollution that can potentially reach the Mediterranean. Additionally, landfills in close proximity to the coast can be a source of solid waste washing to the sea. Site specific evaluation of the landfill infrastructure should be done in order to assess the pollution loads.

3.3.5. Information concerning domestic wastewater discharge

Information should be gathered concerning the amounts of domestic wastewater directly discharged to the Mediterranean and to the coastal streams. Pollutant concentration and flow volumes should be monitored and assessed for the determination of the final loads of pollutants discharged to the Mediterranean.

3.4. Estimating air pollutants that are deposited into the Mediterranean

The assessment of the liquid loads deposited into the Mediterranean from most land based sources is usually derived directly from the discharged loads.

Nevertheless, air pollutants released to the atmosphere by various sources will only be partly deposited into the Mediterranean. Air pollution facilitates a major source of seawater pollution (heavy metals, acids, etc.) and should be carefully assessed due to its inherently complex variety of mechanisms for marine deposition. The effect of air pollution on seawater quality arises from dry and wet deposition processes occurring naturally in the atmosphere. The mechanisms of deposition vary for different kinds of particles and gases. In order to take into account all the different types of pollutants and mechanisms of deposition, very complex models should be used. Since this information is complicated to acquire and some of it is still being researched, a simplified assessment should be carried out.

The basic assumption for the evaluation is that all substances carried towards the sea by wind will eventually reach the seawater. This assumption may be too strict, but it is simple to calculate and represents a good basic evaluation of the maximum, potential pollutant loads reaching the Mediterranean.

Under this basal assumption, the amount of pollutants deposited into the Mediterranean is mainly dependent on wind direction. Air pollution will be carried and deposited onto the sea surface only with an adequate wind component and sufficient wind speed depending on the location of the source. The evaluation is based on a sea/land factor which is multiplied by the pollutant load of all sources according to their location.

The determination of sea/land factors includes several steps:

- 1 Partitioning the air basin for atmospheric emissions into several zones. Each zone should contain wind data (wind rose) from a single source (e.g. meteorological station) or an areawide average.
- 2 Determining a minimal wind speed for areas that are not adjacent to the coastline (around 1 m/s). Every fraction of the wind rose below the minimal wind speed will not be considered as wind blowing to the Mediterranean. This is mostly true for particles settling and not for gases, but will be used for the general evaluation.
- 3 Determining a sea/land factor for every zone according to the fraction of time the wind blows towards the Mediterranean at a minimal speed. (e.g. if the wind blows towards the sea for half of the year, then only half of the atmospheric emissions from that zone will be deposited into the Mediterranean).
- 4 Allocating a sea/land factor to every emission source according to the zones defined in step 1 or according to the closest wind data source. This can be done easily using a GIS software.
- 5 Multiplying all emission loads by their allocated sea/land factor.

3.5. Consolidating the NBB database

After all available data has been collected, it has to be summarized to obtain the final pollutant loads. The following flow-chart (Figure 1) schematically illustrated the process of data processing and classification required to achieve a comprehensive assessment of the pollutant loads discharged into the Mediterranean. Orange boxes indicate the data processing activities, and the green boxes indicate the classification criteria's of the source categories.

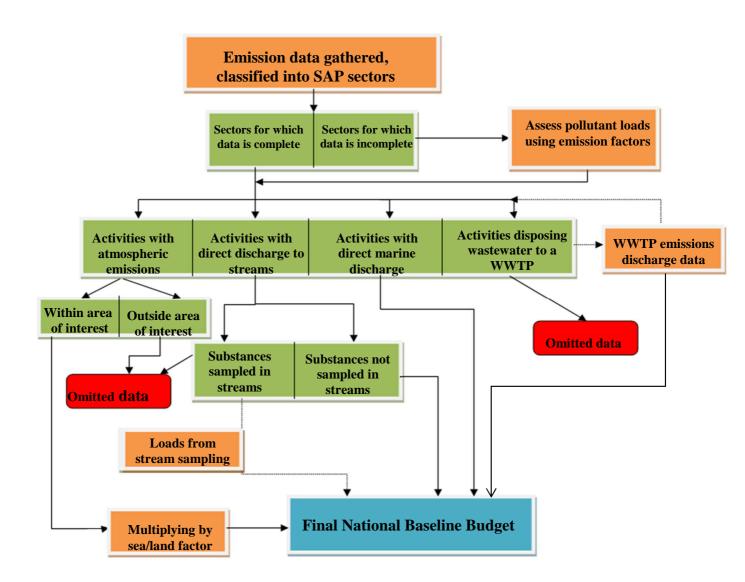


Figure 1: Flow chart of data processing and classification for the assessment of the pollutant loads discharged into the Mediterranean.

4. MED POL Info System on NBB

4.1. Introduction

In this section, the system design of the NBB-Info System, in the following the "system", is briefly described. The "NBB Info System" is a networked information system that is intended to provide an overall support to NBB reporting and related assessment. The system provides tools for managing, sharing and preserving data and information for MEDPOL users and partners.

4.2. System overview

Interaction between the system and users can be described by functionality blocks, where implemented technologies are interconnected basing the focus on the logical functionalities they refer to. The logical view of the system is described in Figure 2.

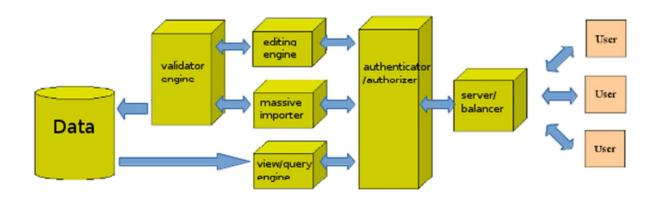


Figure 2: Logical architecture of NBB IS.

The system main components are:

- a storage layer, which manages data semantics, storage and retrieval;
- an application server and GIS layer;
- a dedicated MED POL Web application.

The system components are displayed in Figure 3.

Storage Application server MED POL layer and GIS layer Web application RDBMS User GIS User MedpolIs Internet Database module MedpolIs User "skin" Application module server MedpolIs App. NBB User DBMS CMS App. server 1

Figure 3: NBB Info system Intranet architecture diagram.

4.3. User profiles and roles

Each user of MED POL Info system is given a definite role, which defines the amount of information/data and the kind of actions they are allowed to access. Role permissions can be modified as needed.

The user profiles are:

- System administrator: Unrestricted user management; user and data management; report creation;
- Data Definer: Unrestricted data access, editing, management, querying and distribution; some report management;
- Data Provider: data access, editing and querying restricted to user's own country data;
- Data validator: data access and querying restricted to the user's own country data; some report management;
- Anonymous: Data access and querying restricted to public data.

Any user will be given a user name and a password.

System administrator and Data Definer are reserved to MED POL members.

Data Provider is reserved to each specific country user to manage drafts of new data and searching/analysing of submitted data.

Data Validator is reserved to the National Focal Point for each country; this profile is responsible of official submission of new data.

Anonymous is the profile reserved for not logged users.

4.4. NBB Database description

NBB data are stored into the NBB database. The structure of NBB database is shown in ¡Error! No se encuentra el origen de la referencia..

The Database has several users access points, according to the different roles in the data reporting. The main entities corresponding to the different data types which can be managed by the database are:

- reports (table report),
- facilities (table company),
- value of the pollutant (table budge baseline).

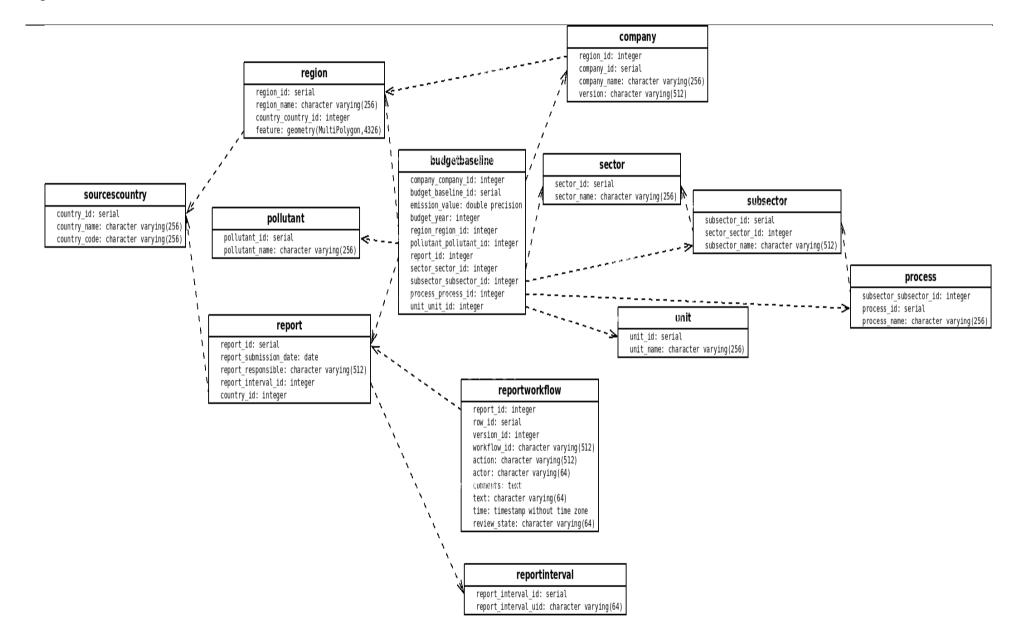
The hierarchical structure is the following:

The report is the envelope which encases all the data of a single country. It contains several measures of pollutants, organized in the region where the measures has been performed. Each measure can be associated to a facility

Among the attributes of a specific measure, there are:

- pollutant (table pollutant),
- unit of measure (table unit),
- the hierarchical tern sector- subsector-process (tables sector, sub sector, process),
- the region (table region).

The geographical features of the NBB is at moment limited to the geometry of the region, which is included in the system in order to provide geographical queries (in the upload of PRTR values, the system performs a determination of the region from the geo coordinates of the PRTR facility).



4.5. Reporting data flow

The reporting activity is the main target of the NBB Info System. The data flow is sketched in Figure 4. It is organized in the following main activities:

- initial creation of an empty report in a draft state by the MED POL staff/Data Validator (National Focal Point),
- entry of the facilities by the Data Provider,
- filling and editing of the report and change of state to official submission (performed by Data Provider and Data Validator). It is implemented an intermediate final state for the report in order to facilitate the management of the report among the Data Provider and Data Validator. Once the Data Provider has completed the data entry in the draft state, he can change the state of the report from draft to final. In this state the report is managed only by the Data Validator (usually the National Focal Point) in charge for the validation of the data entered. If the Data Validator needs to change/modify the data and needs the
- support from the Data Provider can revert the state of the report to Draft too allow the Data Provider to access to the Report and starting a new session of data entry,
- Report worflow managing which include 4 states (draft, final, officially submitted and archived) and allows to manage the data flow among Data Provider, Data Validator and Data Definer/MED POL staff.
- Data validated are always stored into the database, but at the same time linked to the corresponding report (which contains them from a logical point of view) and to its state.
- The sections of query and statistical analysis, available in specific sections of the system, refer always to the data stored into the database and belonging to the report officially submitted and archived.

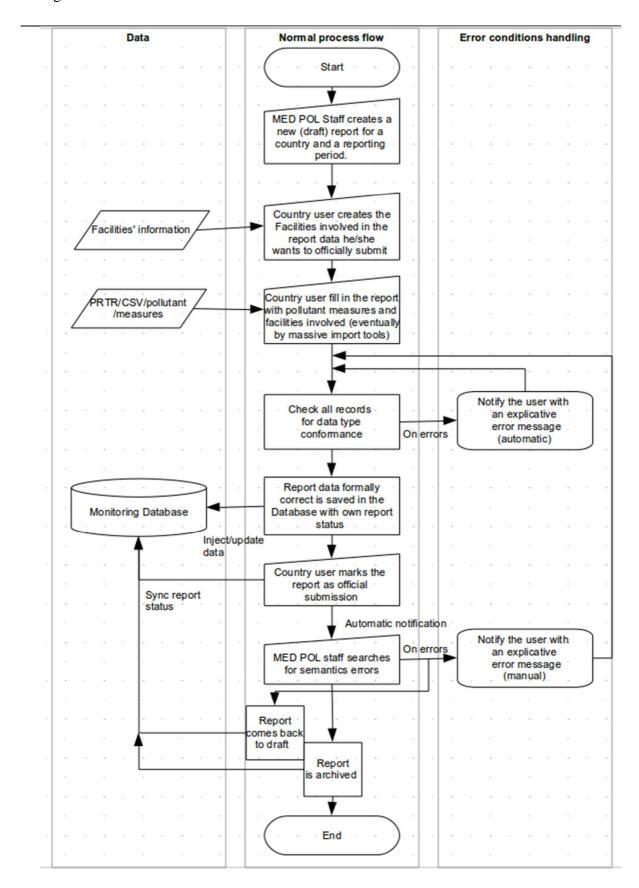


Figure 4: Data flow in the NBB IS Intranet.

4.5.1. H2020 indicators

H2020 indicators are visualized in the public section of the system. The public section has the same structure of the other sections, but it can be accessed by the anonymous users without password. H2020 indicators are organised in national folders and data can be downloaded as csy files.

The public section will include the link to the EEA webpage with the H2020 indicators. Similarly, the EEA webpage will host a link to the corresponding public page of the MED POL Info System.

4.6. GUI – System Functionalities/Modules

"NBB-IS System" GUI is designed to give quick access to most of the system functionalities and modules. Figure 6 shows a schematic illustration of the GUI typical areas (the figure refers to the Sources Data page).

Area 1 contains links to the system main sections ('navigation tabs') and the path to the current position inside the system. Area 2 is the system header, the same all over the system. Area 3 is the system 'navigation box', that is the main tool to move through the web pages of the system. Area 4 represents the content area of the current page: its content depends of the context. At last, area 5 displays personal user information/links, if login procedure was done, else the link to the login page.

4.6.1. Import process design

(a) Importing from PRTR XML file

The system accounts for the data upload from the MED POL PRTR and EPRTR XML files.

However, since the two systems are quite different and not fully interoperable, the implementation is still on-going. The system upload a subset of PRTR data which can be fitted in the data specifications of the NBB. In order to allow the upload of the data, we are performing a mapping between the data dictionaries of the system, which is still in the process.

Mapping has been performed for:

- Sectors,
- subset of subsectors,
- subset of pollutants.




Figure 5: GUI of the NBB-IS Intranet: main elements.

5. NBB and E-PRTR harmonization

The conceptual and technical adjustments for harmonization between NBB and E-PRTR are summarized as follows:

- 1. To select/filter only regions and river basin districts located in drainage basins that outflow into the Mediterranean.
- 2. To omit records regarding indirect emissions (going to an external treatment plant).
- 3. To compare the sector and subsectors dictionaries under NBB and under PRTR in order to identify the corresponding loads source categories and to identify not fully matching sectors/subsectors or sectors/subsectors under NBB which are not included under PRTR. Consequently:
 - dictionary entries not corresponding to any coded item in any list should be left in the NBB dictionaries;
 - the sector dictionaries are the union of the PRTR and NBB sector dictionaries:
 - for a specific sector the subsectors dictionaries are the union of the PRTR and NBB subsectors dictionaries;
- 4. To gather all emission data from industrial facilities regardless of specific capacity thresholds set by Annex I of E-PRTR Regulation or, alternatively, ensure that data collected are representative of the total discharges from such sector/subsector at national level, i.e.:
 - For NBB reporting purposes, it is recommended neither to adopt E-PRTR capacity thresholds nor to set national capacity thresholds.
 - If national capacity thresholds are set, to ensure that emissions gathered from each industrial sector/subsector in the country are representative of the total sector/subsector emissions in the country, i.e. they are at least 80% of the total emissions per sector/subsector. It is then up to each country to set such national capacity thresholds.
- 5. To compare the pollutant dictionaries under NBB and under PRTR in order to identify the corresponding loads of pollutants and to identify not matching pollutants.
 - dictionary entries not corresponding to any coded item in any list should be left in the NBB dictionaries;
 - the pollutant dictionaries in the NBB are the union of the PRTR and NBB pollutant dictionaries.
- 6. To gather all emission data from industrial facilities regardless of specific pollutant thresholds set by Annex II of E-PRTR Regulation or, alternatively, ensure that data collected are representative of the total discharges from such pollutants at national level, i.e.:
 - For NBB reporting purposes it is recommended neither to adopt E-PRTR pollutant thresholds nor to set national pollutant thresholds.
 - If national pollutant thresholds are set, to ensure that pollutant emissions gathered in the country are representative of the total pollutant emissions in the country, i.e. they are at least 80% of the total emissions per pollutant. It is then up to each country to set such specific pollutant thresholds.

- 7. In order to assure the coherency among NBB data and PRTR it is proposed to use in the NBB the same codification of the method of estimation of emissions used in the PRTR. For the sectors which do not allow the PRTR coding it is proposed to add a text field where the operator can draft the estimation method used.
- 8. The system should allow the prefilling of a new NBB report. This is thought to facilitate the reporting process for the following years since the operator will be able to readily check the values in the old report and update them in the new report, without retyping all from the beginning.
- 9. PRTR data can be massively uploaded from an XML into the database. However, since PRTR data provide only a portion of the NBB data, the solution envisaged is to allow 2 different types of prefilling:
 - prefilling of every data, using the old NBB data. In this case the Data Provider can recover all the NBB data and then update them to create the new NBB report.
 - prefilling of the old PRTR data. In this case the Data Provider can recover only the PRTR portion of the NBB data and then update only the integration to the PRTR data in order to create the new NBB data.

Moreover, the system allows adding data with the same attributes (sector, subsector, pollutant, region etc.) and only at the submission will perform the aggregation. In such a way, it is possible to integrate (adding simply a new record) data upload corresponding to a partial load.

6. References

- [1] Description, requirements and technical design recommendations for the NBB IS are described in 'NBB Info System Draft Concept Paper', UNEP, Athens 2005.
- [2] 'National Baseline Budget for 2008', UNEP-MAP, Athens 22 August 2008.
- [3] 'Web based NBB reporting system specification requirements', UNEP(DEC)/MED WG.393/3, 4 march 2014.
- [4] The schema for the main MED POL database is described in 'Conceptual Design of the MED POL Phase III Database', UNEP(DEC)/MED WG.202/2 (revised), 9 April 2002.
- [5] Reporting formats for data import in the main MED POL database are described in the same document.
- [6] Data Policy is described in the document UNEP(DEC)/MED WG.316/6.
- [7] NBB System Design Document (draft)
- [8] NBB User Manual (draft)
- [9] UNEP/MAP, 2014a. Introduction to pollutant release and transfer register (PRTR) and guidelines for reporting (UNEP(DEPI)/MED WG.399/3).
- [10] UNEP/MAP, 2014b. Industrial emission factors. Updated version 2012. (UNEP(DEPI)/MED WG.393/Inf.5).
- [11] Guidelines for the Preparation of the Baseline Budget of Pollutants Releases for the Mediterranean Region. UNEP. Athens, 2003
- [12] Regulation (EC) No 166/2006 of the European Parliament and of the Council of 18 January 2006 concerning the establishment of a European Pollutant Release and Transfer Register and amending Council Directives 91/689/EEC and 96/61/EC. European Union, 2006
- [13] The Ministry for Environmental protection, 2012. Instructions for determining optimum method for calculating releases and transfers to the environment Primary instructions. In accordance with the provisions of Section 6(B) PROTECTION OF THE ENVIRONMENT (ENVIRONMENTAL EMISSIONS AND TRANSFERS— REPORTING AND REGISTRATION REQUIREMENTS) LAW, -2012. Israeli PRTR Release Estimation Techniques, 2012.

Appendix C. Updated criteria and methodology to assess hotspots and sensitive areas in the Mediterranean

Table of contents

1.	INTRODUCTION	3
2.	UPDATED CRITERIA AND METHODOLOGY TO ASSESS HOT SPOTS AND SENSITIVE AREAS IN THE MEDITERRANEAN	4
	STEP 1: SCREENING FOR THE LISTING OF POTENTIAL POLLUTION HOT SPOTS AND SENSITIVE AREA STEP 2: Assessing potential hot spots and sensitive areas	5 5
3.	GUIDANCE ON THE IMPLEMENTATION OF EVALUATION CRITERIA AND TEST EXAMPLE	
3.1. 3.2.	SCREENING/COMPILATION OF A LIST OF POTENTIAL HOT SPOTS	
4.	REFERENCES	21

Index of tables

Table 1. Screening criteria proposed for establishing a list of potential hot spots sites	4
Table 2. Categories, multipliers and scores	
Table 3. Ranking criteria for population category	8
Table 4. Ranking criteria for wastewater collection and treatment category	
Table 5. Ranking criteria for drinking water quality category.	10
Table 6. Ranking criteria for bathing water quality category	11
Table 7. Ranking criteria for Organic Matter category	12
Table 8. Ranking criteria for nutrients and biological status category	12
Table 9. Ranking criteria for Contaminants category	14
Table 10. Ranking criteria for Marine Litter category.	15
Table 11. Ranking criteria for recreation and ecosystem services category	16
Table 15. Ranking criteria for transboundary effects category	17

1. Introduction

The 18th meeting of the Contracting parties to the Barcelona Convention (COP 18), held in Istanbul, Turkey in December 2013, requested the Contracting parties to update the National Action Plans adopted between 2003-2005 in the framework of Article 5 of the LBS Protocol of the Barcelona Convention. With the view to support countries in following a harmonized methodology to update the NAPs, the Secretariat developed NAP update Guidelines.

The meeting of the MEDPOL FP held on 26-28 March 2014 (Athens, Greece) reviewed and endorsed the main body of the Guidelines for Updating National Action Plans (NAPs): "Guidelines for updating National Action Plans for the implementation of the LBS Protocol and its Regional Plans in the framework of SAP MED to achieve Good Environmental Status for pollution—related ECAP ecological objectives" (UNEP(DEPI)MED WG.394/10). The Secretariat was asked to particularly continue the work for finalization of the technical annexes of NAP update Guidelines including one annex on the updated criteria on hotspots and sensitive areas assessment.

The main purpose of updating the criteria for the evaluation of national hotspots and sensitive areas is to address additional developments and updated legal and technical standards to meet ECAP GES targets and the legally binding commitments under the Regional Plans (Article 15 of the LBS Protocol). The preparation of updated criteria took into account comments received from Israel, France and UfM Secretariat and benefited from experiences of other international frameworks on hotspots identification and assessment such as World Bank (WB), Union for the Mediterranean (UfM) and Regional Seas Conventions and Action Plans (RSC).

The meeting of MED POL FP held on 18 - 19 December 2014 in Barcelona reviewed and endorsed the criteria as presented in sections 2 and 3 of this Annex 4, Appendix C.

2. Updated criteria and methodology to assess hot spots and sensitive areas in the Mediterranean

The main purpose of updating hot spot and sensitive area assessment criteria is to take into account the GES targets adopted by COP 18 as well as the commitments under the Regional Plans of the LBS Protocol adopted by COP 17, 18 and 19. This ensures a better balance among health, environmental and socio economic aspects as well as pressures and related state/impact on marine and coastal environment.

The Contracting Parties may build on comparable processes including pressures and impact analysis and environmental status assessment. In other cases, the methodology for evaluation of the hot spots and sensitive areas in the Mediterranean region based on updated assessment criteria comprises the two following main steps:

- Step 1: Screening for the listing of potential pollution hot spots and sensitive areas.
- Step 2: Assessing potential hot spots and sensitive areas based on updated criteria.

2.1. STEP 1: Screening for the listing of potential pollution hot spots and sensitive areas

An initial list of potential hot spots needs to be prepared to be evaluated with the proposed criteria in section 2.2. Table 1 describes general criteria for the sites which should be included in the potential list of hot spots. A nation-wide list of sites has to be assembled for each screening criteria, leading to a final list in which all sites answer the description of at least one of the screening criteria. The list will be based on:

- a) Knowledge of the emission loads, ambient pollutant concentrations, emission trends, development programs, etc.
- b) Where pollution data is missing, the list will also include sites for which there is a reason to assume some type of unmonitored environmental pressure is present.

Table 1. Screening criteria proposed for establishing a list of potential hot spots sites.

Criteria	Description	Environmental Pressures
Densely populated areas	COSCISI STASC WITHOUT SCIENUSIA	Wastewater, organic matter, marine litter and solid waste
I Oactal indictry		Wastewater, contaminants, organic matter
Big ports	norts	Wastewater, solid waste, contaminants, hazardous waste

Criteria	Description	Environmental Pressures
Landfills and dump sites	Non sanitary landfills and dump sites located in proximity of the coastline or at sea	Marine litter and solid waste, Contaminants
Oil/gas exploration and exploitation, and mining sites	Oil/gas exploration and explotations and mining activities in proximity of the coastline or at the sea	Contaminants
Big aquaculture areas	Areas with intensive fish and shellfish farming	Nutrients, pharmaceutical products
Large river discharges	Large river discharges, carrying along a) solid waste, b) urban wastewater, c) industrial wastewater, d) agricultural run-offs	Nutrients, solid waste, wastewaters
Intensive agriculture areas	Sea waters receiving substantial agricultural run-offs from the intensively cultivated coastal agriculture areas	Nutrients, contaminants
Historical pollution sites	Sites where pollution occurred in the past, but the risk to the environment is still present	Accumulated nutrients, contaminants, solid waste

Generally, in order to facilitate the work of the Countries in listing and screening potential pollution hot spots and sensitive areas, the use of the criteria defined in "Negligible Effects" for each of the subcategories is recommended as described in step 2 of the methodology.

With the view to address all pollution related hot spot including marine and land areas it is recommended to include also potential sea based sources in the list, e.g. oil offshore activities, ports.

2.2. STEP 2: Assessing potential hot spots and sensitive areas based on updated criteria

2.2.1. Categorization for hotspots and sensitive areas

In 2003 UNEP/MAP evaluation, all hot spots were grouped into five categories, according to the magnitude of impacts and pressures. The five categories A, B, C, D, and E covered a range from extreme (category A) to insignificant effect (category E).

The updated methodology sets only four categories: A, B, C and D based on the resulting score for the assessment of pressures and the state of the environment (impacts).

- Priority hot spot (A),
- Hot spot (B),

UNEP(DEPI)/MED WG.404/7 Annex IV, Appendix C Page 6

- Potential hot spot / sensitive area (C),
- No hotspot (D).

The latter category is for the purpose of assessing the cases where a hot spot is eliminated.

Hotspots Definition:

- (a) **Point sources** on the coast of the Mediterranean Sea which potentially **affect** human health, ecosystems, biodiversity, sustainability or economy in a significant manner. They are the **main points where high levels of pollution loads** originating from domestic or industrial sources are being **discharged**;
- (b) Defined **coastal areas** where the **coastal marine environment is subject to pollution** from one or more point or diffused sources on the coast of the Mediterranean which potentially **affect** human health in a significant manner, ecosystems, biodiversity, sustainability or economy.

2.2.2. Criteria for evaluation of hot spots/sensitive areas

The criteria categories are built based on categories and criteria established in 2003. The major changes have been made regarding:

- the organisation of categories and criteria has been approached from four different points of view: public health, environmental status, economics and transboundary effects,
- the inclusion of specific criteria regarding GES,
- the inclusion of alternative sub criteria for each category,
- the multipliers for balancing the importance of categories.

Thus, the criteria categories for 2014 evaluation are:

PUBLIC HEALTH	ENVIRONMENTAL STATUS and PRESSURES	ECONOMICS	TRANSBOUNDARY EFFECTS
Population	Organic matter	Economic activities	Transboundary effects.
Wastewater treatment	Nutrients and biological	(and ecosystem	
Drinking water quality	status	services	
Bathing water quality	Contaminants	underpinning them)	
	Marine litter	Investment	

Rationale and description of particular adjustments made in 2014 with respect to 2003 for each category are described below:

(a) Public health

Public health category is composed of four subcategories: population, wastewater treatment, drinking water quality and bathing water quality. The category aims to measure the potential effect of hot spots on public health. In 2003, criteria on public health was based on discharges of BOD and hazardous substances, while drinking water quality was a separate category. In the updated methodology, the size of potential population affected and the characteristics/effectiveness of wastewater collection and treatment system are the main considered criteria, in line with WB methodology (WB, 2011).

Drinking water quality (a separate category in 2003) has been included, with some minor adjustments, as a subcategory of public health in the proposed updated methodology. Bathing water quality has been introduced as a new subcategory in proposed updated methodology, in line with Decision IG.20/9.

(b) Environmental Status and Pressures:

It contains four subcategories on organic matter (BOD), nutrients (P, N), contaminants and marine litter. Different alternatives have been developed to score each category: trends in discharges to the sea (pressure) or compliance with GES targets or other related thresholds.

In 2003 evaluation, indicators on substance discharges were not defined as categories but particularly considered to rank the effects on aquatic life (discharges reducing O_2 content, heavy metals and oil), recreation (oil) or other beneficial uses (solid waste).

(c) Economics

It assesses the effects of the potential hot spot on tourism, aquaculture/fisheries and other recreational activities as well as the level of investment needed to provide for environmentally sound solutions for potential hot spots. As seen from the description of the environmental status category, in 2003 recreation category was ranked based on the level of oil discharges. Particular sub criteria on tourism and aquaculture and fisheries have been introduced in proposed updated methodology in line with WB methodology.

(d) Trans-boundary effects

With regards to transboundary effects the methodology considers location of the pollution area, the nature of pollutants as well as the distance from the border.

Based on the above criteria, the following multipliers per category are presented in the following table.

Category	Multiplier	Score
Public health		
1) Population	4	1-4
2) Wastewater treatment	4	1-4
Drinking water quality	4	1-4
4) Bathing water quality	4	1-4
SCORE	16-64	
Environmental Status and Pressures		
5) Organic matter	3	1-4
6) Nutrients and biological	3	1-4
status		
7) Contaminants	3	1-4
8) Marine litter	3	1-4

Category	Multiplier	Score
SCORE	12-48	
Economics		
9) Economic activities and ecosystem services underpinning them SCORE	4-16	1-4
10) Transboundary effects	1	1-4
SCORE	1-4	

Each potential hot spot is expressed within the following categories: A, B, C or D according to the range where the calculated total score falls:

Category	Weighted Total
Priority hot spot (A)	132 – 107
Hot spot (B)	106 – 82
Potential hot spot / Sensitive area (C)	81 – 58
No hotspot (D)	57 - 33

The following sections explain the criteria for ranking the effects/risks in each category:

2.2.2.1. Criteria on "PUBLIC HEALTH"

1) Criteria on **population** affected by the potential hot spot have been based on the size and distance. Only one of the alternatives (a) or (b) needs to be met for assigning the related score. If different alternatives and different scores are possible, the precautionary principle should be applied and the worst scenario chosen:

Table 3. Ranking criteria for population category.

POPULATION ¹		
severe effects (4)	(a) Population size within a radius of $10 \text{ km is} > 100,000 \text{ inhabitants}$.	
moderate effects (3)	 (a) Population size within a radius of 10 km is between 10,000 -100,000 inhabitants and/or (b) Population size is > 100,000 inhabitants within a radius of 20 km. 	
slight effects (2)	(a) Population size within a radius of 10 km is between 2,000 -10,000 inhabitants and/or (b) Population size is between 10,000 -100,000 inhabitants within a	

¹ It is recommended to also consider population during tourist seasons.

POPULATION ¹	
	radius of 20 km.
negligible effects (1)	(a) Population size within a radius of 10 km is < 2,000 inhabitants and/or(b) Population size is between 2,000 -10,000 inhabitants within a radius of 20 km.

- 2) Criteria on <u>wastewater treatment</u> have been based on the following definitions extracted from the Regional Plan on the reduction of BOD₅ from urban waste water in the framework of the implementation of Article 15 of the LBS Protocol (Decision IG 19/7):
 - **Urban wastewater** means wastewater of the mixture of domestic waste water with industrial waste water pre-treated or not and/or run-off rain water;
 - **Domestic wastewater** means wastewater from residential settlements and services which originates predominantly from the human metabolism and from household activities;
 - Collecting system means a system of conduits which collects and conducts urban waste water;
 - Wastewater Treatment Plant WWTP means systems used to treat urban wastewater using physical, chemical and /or biological techniques;
 - **Agglomeration** means an area where the population of more than 2.000 inhabitants and/or economic activities are sufficiently concentrated for urban waste water to be collected and conducted to an urban waste water treatment plant or to a final discharge point;
 - **Population-equivalent** (p.e.) means the organic biodegradable load having a five-day biochemical demand (BOD₅) of 60 g of oxygen per day;
 - **Primary treatment** means treatment of urban waste water by a physical and/or chemical process involving settlement of suspended solids, or other processes in which the BOD₅ of the incoming waste water is reduced by at least 20% before discharge and the total suspended solids of the incoming waste water are reduced by at least 50%;
 - **Secondary treatment** means treatment of urban wastewater by a process generally involving biological treatment with a secondary settlement or other process so that the treatment results in a minimum reduction of the initial load of 70-90% of BOD₅.

In addition, according to the World Bank Group², **tertiary treatment** is considered as any additional treatment beyond secondary. Tertiary treatment can remove more than 99 percent of all the impurities from sewage, producing an effluent of almost drinking-water quality. Disinfection, typically with chlorine, can be the final step before discharge of the effluent. However, there is some concern about chlorine residuals in the effluent.

The following tables describes the criteria for ranking the category, only one of the alternatives (a), (b) or (c) needs to be met for assigning the related score. If different alternatives and different scores are possible, the precautionary principle should be applied and the worst scenario chosen:

Table 4. Ranking criteria for wastewater collection and treatment category.

² http://water.worldbank.org/shw-resource-guide/infrastructure/menu-technical-options/wastewater-treatment

	LECTION AND TREATMENT ter collection and treatment on public health have:	
severe effects (4)	(a) Urban wastewater (agglomeration more than 10,000 PE) no collected or treated ³ or primary treated only.	
	(b) Significant loads of industrial hazardous substances are discharged to municipal collecting system without treatment.	
moderate effects (3)	(a) Urban wastewater (agglomerations more than 2,000 PE) no collected or treated3 or primary treated only. The sewer network has big leakages and the wastewater treatment plant overflows frequently and/or.	
	(b) Industrial loads of hazardous substances are discharged to municipal collecting system without treatment.	
slight effects (2)	(a) Urban wastewater (agglomerations less than 2,000 PE) no collected or treated3 or primary treated only.	
	(b) Urban wastewater is collected and treated:	
	I. biological (secondary) treatment for collected wastewater and/or	
	II. the sewer network has small leakages and the wastewater treatment plant hardly overflows and/or	
	(c) Insignificant industrial loads of hazardous substances are discharged to the WWTP.	
negligible effects (1)	(a) >99% of population connected to sewerage and/or	
	(b) Advanced (tertiary) treatment or any additional treatment beyond secondary, e.g. disinfection for collected wastewater.	

3) Qualitative criteria on the potential risk for land based industrial or urban solid waste disposal, industrial or urban wastewater discharge or other land based sources (e.g. run off from agriculture, farms or spills) to contaminate water sources (either groundwater or surface waters such as rivers and reservoirs) for **drinking water** have been defined:

Table 5. Ranking criteria for drinking water quality category.

DRINKING WATER QUALITY The quality of drinking water has effects on public health:	
severe effects (4)	Any industrial or urban wastewater, or solid waste or agricultural run off reaching a drinking water source without treatment.
moderate effects (3)	Any industrial or urban wastewater, or solid waste or agricultural run off reaching drinking water sources which are filtered but not disinfected before storage and distribution.
slight effects (2)	Any industrial or urban wastewater, or solid waste or agricultural run off reaching drinking water sources which are properly filtered and disinfected before storage and distribution.

³ According to Decision IG 19/7, the Parties shall ensure that all agglomerations (>2,000 PE) collect and treat their urban waste waters before discharging them into the environment. The conditions are set in Annex I.

DRINKING WATER QUALITY The quality of drinking water has effects on public health:	
negligible effects (1)	No discharges/run offs affecting the water sources.

- 4) Categories on <u>bathing water quality</u> have been based on Decision IG.20/9 regarding Criteria and Standards for bathing waters quality in the framework of the implementation of Article 7 of the LBS Protocol, however, this category is also covered by other categories, e.g. contaminants. The following requirements should be met for sampling and analysis:
 - Minimum sampling frequency: at least one per month and not less than four in a bathing period including an initial one prior to the start of the bathing period.
 - For classification purposes at least 12 sample results are needed spread over 3-4 bathing seasons
 - Reference method of analysis: ISO 7899-2 based on membrane filtration technique or any other approved technique

Table 6. Ranking criteria for bathing water quality category.

BATHING WATER QUALITY ⁴ The quality of bathing water is:	
Poor (4)	
	(a) Percentage of intestinal enterococci concentration measurements (90th percentile intestinal enterococci/100 ml) is above 185 cfu/100 mL and/or
	(b) No monitoring data.
Sufficient (3)	(a) Percentage of intestinal enterococci concentration measurements (90th percentile intestinal enterococci/100 ml) is less than or equal to 185 cfu/100 mL
Good (2)	(a) Percentage of intestinal enterococci concentration measurements (95th percentile intestinal enterococci/100 ml) is between 101-200 cfu/100 mL
Excellent (1)	(a) Percentage of intestinal enterococci concentration measurements (95th percentile intestinal enterococci/100 ml) is below 100 cfu/100 mL

2.2.2.2. Criteria on "ENVIRONMENTAL STATUS and PRESSURES"

5) For the evaluation of the <u>organic matter</u>, releases of BOD₅ into the Mediterranean Sea (in kg/year) need to be calculated or estimated.

The following table describes the criteria for ranking the effects/risks, only one of the alternatives (a), (b) or (c) needs to be met for assigning the related score. If different alternatives and different

⁴ The values presented in Table 6 be checked by the experts

scores are possible, the precautionary principle should be applied and the worst scenario chosen. If no data are available, the category will be ranked as moderate effects (3).

Table 7. Ranking criteria for Organic Matter category.

ORGANIC MATTER Human introduction of BOD ₅ in the marine environment has:	
Severe effects (4)	(a) Significant increase of inputs of BOD ₅ into seawater from previous year(s) and/or significant deviation from the RP/national ELV for point sources and/or
	(b) Significant deviation from GES target and/or national/regional/sub-regional thresholds/EQS.
Moderate effects (3)	(a) Increase of inputs of BOD ₅ into seawater from previous year(s) and/or deviation from ELV from point sources and/or
	(b) Deviation from GES target and/or national/regional/sub-regional thresholds/EQS and/or
	(c) No data available.
Slight effects (2)	(a) Increased inputs of BOD ₅ into seawater and/or deviation from RP/national ELV but meeting GES targets and/or national/regional/sub-regional thresholds.
Negligible effects (1)	(a) Decrease of inputs of BOD5 into seawater and meeting GES targets and/or national/regional/sub-regional thresholds.

6) For the evaluation of the <u>nutrients enrichment and biological status</u>, either releases of Total P and/or Total N into the hot spot area (in kg/year) or their concentration in water column (mg/l) need to be calculated or estimated.

The following table describes the criteria for ranking the effects/risks, only one of the alternatives (a), (b), (c) or (d) needs to be met for assigning the related score. If different alternatives and different scores are possible, the precautionary principle should be applied and the worst scenario chosen. If no data are available, the category will be ranked as moderate effects (3).

Table 8. Ranking criteria for nutrients and biological status category.

NUTRIENTS and BIOLOGICAL STATUS Human introduction of nutrients in the marine environment has:	
Severe effects (4)	 (a) Significant increase of inputs of Total N and/or Total P into seawater from previous year(s) and/or (b) Significant decrease of dissolved oxygen and/or increase of chlorophyll concentrations in water column and/or (c) Significant deviation from GES target⁵ and/or national/ regional/subregional thresholds/EQS and, where appropriate, biological status

⁵ Reference nutrients concentrations according to the local hydrological, chemical and morphological characteristics of the un-impacted marine region.

NUTRIENTS and BIO Human introduction of	PLOGICAL STATUS nutrients in the marine environment has:
Moderate effects (3)	(a) Increase of inputs of Total N and/or Total P into seawater from previous year(s) and/or
	 (b) Decrease of dissolved oxygen and/or increase of chlorophyll concentrations in water column and/or (c) Deviation from GES target5 and/or national/ regional/sub-regional thresholds/EQS and/or
	(d) No data available, including biological status.
Slight effects (2)	(a) Increased inputs of Total N and/or Total P into seawater but meeting GES targets5 and/or national/ regional/sub-regional thresholds/EQS and/or
	(b) Decreased concentrations of dissolved oxygen and/or increased concentration of chlorophyll in water column but meeting GES targets5 and/or national/ regional/sub-regional thresholds/EQS and/or good biological status.
Negligible effects (1)	(a) Decrease of inputs of Total N and/or Total P into seawater and meeting GES targets5 and/or national/ regional/sub-regional thresholds/EQS and/or
	(b) Increased concentrations of dissolved oxygen and/or decreased concentrations of chlorophyll in water column and meeting GES targets5 and/or national/ regional/sub-regional thresholds/EQS and/or good biological status.

7) For the evaluation of **contaminants** (including pollution from industries), either releases of hazardous substances into the hot spot area (in kg/year) or their concentration in water, biota or sediment need to be calculated or estimated.

The contaminants to be evaluated should consider SAP substances, pollutants covered by NBB 2008/2013 as well as the priority hazardous substances agreed by MEDPOL Focal points at their meeting held in Aix en Provence, France in November 2009 and listed in Annex II of Decision IG.21/3. A minimum common list of substances is the following:

- Metals and related compounds:
 - o Chromium
 - o Cadmium
 - o Lead
 - o Mercury
 - o Organic tin compounds
 - o Organic mercury compounds
 - o Organic lead compounds
- Organohalogen compounds:
 - o Polychlorinated Biphenyls (PCBs)
 - o Polychlorinated dibenzodioxins (PCDDs)
 - o Polychlorinated dibenzofurans (PCDFs)

UNEP(DEPI)/MED WG.404/7 Annex IV, Appendix C Page 14

- Organohalogenated pesticides/biocides:
 - o Endosulphan
 - o Hexachlorocyclohexane
 - Hexachlorobenzene
- Other organic compounds:
 - o Diethylhexylphthalate (DEHP)
 - o Phenolic compounds
 - o Brominated flame retardants
 - o Petroleum hydrocarbons, oils & greases
 - o Polycyclic aromatic hydrocarbons
 - o Short Chain Chlorinated Parafins

While considering this list for the purpose of assessing the inputs to marine environment as appropriate, with regards to monitoring, the Contracting Parties should include as a minimum only substances which are part of the integrated and coordinated monitoring programme either at national or regional level.

Each potential hot spot or sensitive area should be assessed regarding the most representative priority substance/s.

The following table describes the criteria for ranking the effects/risks, only one of the alternatives (a), (b), (c) or (d) needs to be met for assigning the related score. If different alternatives and different scores regarding the considered contaminants are possible, the precautionary principle should be applied and the worst scenario chosen. If no data are available, the category will be ranked as moderate effects (3).

Table 9. Ranking criteria for Contaminants category.

CONTAMINANTS Contaminants are intro	educed or were previously introduced at levels giving rise to:
Severe effects (4)	(a) Significant increase of inputs of contaminants into marine environment compared to previous year(s) and/or in the occurrences of acute pollution events and/or
	(b) Significant increase of contaminants concentrations in sediment and biota and/or in frequency of cases of seafood samples above regulatory limits for contaminants and/or
	(c) Significant deviation from GES target and/or national/ regional/sub-regional thresholds/EQS (e.g. regional ELV on Hg ⁶).
Moderate effects (3)	(a) Increase of inputs of contaminants into marine environment compared to previous year(s) and/or
	(b) Increase of contaminants concentrations in sediment and biota and/or in frequency of cases of seafood samples above regulatory limits for contaminants and/or
	(c) Deviation from GES target and/or national/regional/sub-regional thresholds/EQS (e.g. regional ELV on Hg) and/or

 $^{^{6}}$ 50 µg/l by 2015 and 5 µg/l by 2019 (Decision IG 20/8.1).

CONTAMINANTS Contaminants are introduced or were previously introduced at levels giving rise to:	
	(d) No data available.
Slight effects (2)	(a) Increased inputs of contaminants into marine environment but meeting GES targets and/or national/ regional/sub-regional thresholds/EQS (e.g. regional ELV on Hg) and/or
	(b) Increased concentrations of contaminants in sediment and biota but meeting GES targets and/or national/ regional/sub-regional thresholds/EQS (e.g. regional ELV on Hg).
Negligible effects (1)	(a) Decrease of inputs of hazardous substances into marine environment and meeting GES targets and/or national/ regional/sub-regional thresholds/EQS (e.g. regional ELV on Hg) and/or
	(b) Decreased concentrations of contaminants in sediment and biota and meeting GES targets and/or national/ regional/sub-regional thresholds/EQS (e.g. regional ELV on Hg).

8) <u>Marine litter</u> category addresses the effects of any solid materials discarded, disposed of or abandoned in the marine and coastal environment; solid waste from industrial sources is not addressed under this category.

The area to which this category applies is the area defined both in the Regional Plan on marine litter (Decision IG.21/7) and in Art. 3 of the LBS Protocol paragraphs (a), (c), and (d)⁷.

The following table describes the criteria for ranking the effects/risks, only one of the alternatives (a), (b) or (c) needs to be met for assigning the related score. If different scores are possible, the precautionary principle should be applied and the worst scenario chosen.

Table 10. Ranking criteria for Marine Litter category.

MARINE LITTER Properties and quantities of marine litter affect the coastal and marine environment:		
Severe effects (4)	 (a) Significant increase of number of areas with accumulated marine litter at sea and in the land part of the coastal zone up to 1 km close to the river mouth or run-off drainage system and/or (b) Significant increase of the amount of litter washed ashore and/or deposited on coastlines and/or (c) Illegal dump sites and/or non-sanitary landfills located in the coastal area or river basin area. 	

⁷ Article 3 of the LBS Protocol: (a) The Mediterranean Sea Area as defined in article 1 of the Convention;

⁽c) Waters on the landward side of the baselines from which the breadth of the territorial sea is measured and extending, in the case of watercourses, up to the freshwater limit;

⁽d) Brackish waters, coastal salt waters including marshes and coastal lagoons, and ground waters communicating with the Mediterranean Sea.

MARINE LITTER	
Properties and quantitie	s of marine litter affect the coastal and marine environment:
Moderate effects (3)	(a) Increase of number of areas with accumulated marine litter at sea and in the land part of the coastal zone up to 1 km close to the river mouth or run-off drainage system and/or
	(b) Increase of the amount of litter washed ashore and/or deposited on coastlines and/or
	(c) Illegal dump sites and/or non-sanitary landfills in the river basin area.
Slight effects (2)	(a) Maintained number of areas with accumulated marine litter at sea and in the land part of the coastal zone up to 1 km close to the river mouth or run-off drainage system and/or
	(b) Maintained trends in the amounts of litter washed ashore and/or deposited on coastlines and/or
Negligible effects (1)	(a) Decreased trends in number of areas with accumulated marine litter at sea and in the land part of the coastal zone up to 1 km close to the river mouth or run-off drainage system and/or
	(b) Decreased trends in the amounts of litter washed ashore and/or deposited on coastlines and/or
	(c) No illegal dump sites and/or non-sanitary landfills.

2.2.2.3. Criteria on "ECONOMICS"8

9) The following table describes the criteria for ranking the effects/risks on **economic activities** (and **ecosystem services** underpinning them), only one of the alternatives (a), (b) or (c) needs to be met for assigning the related score. If different alternatives and different scores are possible, the precautionary principle should be applied and the worst scenario chosen.

Table 11. Ranking criteria for recreation and ecosystem services category.

ECONOMIC ACTIVITIES AND UNDERPINING ECOSYSTEM SERVICES	
severe effects (4)	(a) Area with a significant decrease in tourism and other recreational activities and/or it is a very important tourist area (>200,000 tourists annually) and/or
	(b) Severe effects on aquaculture or fisheries and/or close to a very important aquaculture and fisheries area (including spawning sites) and/or
	(c) Severe effects on provision of ecosystem services.
moderate effects (3)	 (a) Area with a decrease in tourism and other recreational activities and/or it is an important tourist area (100,000 - 200,000 tourists annually) and/or (b) Moderate effects on aquaculture or fisheries and/or close to an
	important aquaculture and fisheries area and/or
	(c) Moderate effects on provision of ecosystem services.
slight effects (2)	(a) Tourism and other recreational activities are maintained and/or it is a

⁸ Further work is ongoing in the framework of ECAP regarding ecosystem services.

	tourist area between 10,000 – 100,000 tourists annually and/or
	(b) Slight effects on aquaculture or fisheries and/or relatively far from an aquaculture and fisheries area and/or
	(c) Slight effects on provision of ecosystem services.
negligible effects (1)	(a) Tourism and other recreational activities are increasing and/or it is a tourist area below 10,000 tourists annually and/or
	(b) Negligible effects on aquaculture or fisheries or no aquaculture and fisheries activities nearby and/or
	(c) Negligible effects on provision of ecosystem services.

Once the hot spots are categorised it is recommended to collect the necessary information regarding the investment and related costs required for their elimination.

2.2.2.4. Criteria on "TRANSBOUNDARY EFFECTS"

10) The following table describes the criteria for ranking the effects/risks on **transboundary effects**.

Table 12. Ranking criteria for transboundary effects category.

severe effects (4)	Downstream area close to the borders ⁹ discharging to the Mediterranean sea significant amounts of substances which are toxic, persistent and liable to bioaccumulate and/or marine litter.
moderate effects (3)	Downstream area close to the borders discharging to the Mediterranean sea (a) Moderate amounts of substances which are toxic, persistent and liable to bioaccumulate and/or marine litter. (b) Significant amounts of nutrients and/or organic matter.
slight effects (2)	Area close to the borders discharging to the Mediterranean sea (a) Negligible amounts of substances which are toxic, persistent and liable to bioaccumulate and/or marine litter. (b) Moderate amounts of nutrients and/or organic matter.
negligible effects (1)	Area far from the border with no direct/indirect effect.

⁹ Secretariat to clarify further

-

3. Guidance on the implementation of evaluation criteria and test example

3.1. Screening/compilation of a list of potential hot spots

For the initial list of potential sites, nation-wide data should be gathered from the following sources:

- a) PRTR (Pollutant Release and Transfer Register) data.
- b) Seawater, sediment and aquatic life monitoring data.
- c) Factory or industry emission permits.
- d) Information from local authorities (amounts of marine litter, bathing water quality, local emission sources, etc.).

3.2. Assigning the category scores for each site

Determining the score for each category is notably dependent on local quality standards and on expert judgement. The evaluation can be performed according to the following principles:

(a) Population

This category refers to the size of the affected population and its distance from the potential hotspot. A geographic analysis has to be made to determine the nature of the secondary effects, the dispersion of polluting substances and the density of the population in terms of both permanent and temporary residents.

If different alternatives and different scores are possible, the precautionary principle should be applied and the worst scenario chosen.

(b) Wastewater Treatment

The following data can be used to aid the assessment of the wastewater treatment criteria:

- (a) Evidence of marine discharge of raw sewage, or minimally treated wastewater.
- (b) The frequency of overflows and leaks in the last years and the amount of wastewater discharged in these events will be evaluated in order to decide on the significance of the impact.
- (c) Examination of the pollution load from industrial sources obtained and untreated in WWTP (such as heavy metals). Will be determined by the concentration multi-year trends of pollutants leaving the WWTP.

(c) Drinking Water

The purpose of this category is to further prioritize sites that also pollute drinking water sources beside the Mediterranean seawater. For this category, local standards will be reviewed along with the general quality of the polluted water body to assess the impact of the potential hot spot.

(d) Bathing Water Quality

This category refers to frequent health risk in the bathing water and not one-time events. The number of events or instances of high pathogens in the water has to be assessed to determine the final score. For example – "severe effect" for beaches with constant high health risk, "moderate effect" for repeated to isolated events, and "slight effects" for occasional events of high pollution.

The following requirements should be met for sampling and analysis:

- (b) Minimum sampling frequency: at least one per month and not less than four in a bathing period including an initial one prior to the start of the bathing period.
- (c) For classification purposes at least 12 sample results are needed spread over 3-4 bathing seasons.
- (d) Reference method of analysis: ISO 7899-2 based on membrane filtration technique or any other approved technique.

(e) Organic Matter

Organic matter emission is first compared to GES standards, either local or regional. When these are no available standards, the emission can be rated according to comparable orders of magnitude.

(f) Nutrients and biological status

Nutrients emission and seawater concentrations are first compared to available GES standards, either local or regional. When no specific values or other targets are available, the emission can be assessed by referring to all available data to determine the severity of the pollution.

Nutrients concentration are also affected by the characteristics of the location of discharge – for example, nutrients discharged in a partially enclosed bay are more prone to accumulate and spur eutrophication than nutrients discharged in open waters. For the final ranking, both local and regional chlorophyll concentration have to be considered, along with the magnitude of emission and its location and the distribution exists in the estuary.

The biological status can also be considered based on national standards, practices and monitoring data.

(g) Contaminants

Contaminants concentrations and emissions should be considered in the context of the types of emission sources in and around the potential hot-spots. When no knowledge of current concentration and loads is available, the evaluation will be based on a worst-scenario basis.

(h) Marine Litter

Marine litter category is based on local accounts. And refers to frequent and concentration of marine litter in the water and not one-time events. The number of events or instances of high concentration of marine litter has to be assessed to determine the final score. For example – "severe effect" for beaches with constant high marine litter problem or close to emission source of waste,

UNEP(DEPI)/MED WG.404/7 Annex IV, Appendix C Page 20

"moderate effect" for repeated to isolated events, and "slight effects" for occasional events of high pollution.

(i) Economic activities and Underpinning Ecosystem Services

The severity of the damage to local and regional economic activities (and ecosystem services underpinning them) can be assessed by relating to either recent trends in activity level or to nearby coastal area with similar characteristics.

(j) Transboundary effect

The factors to be considered in assessing transboundary effects are related to the distance from the border of the pollution area including downstream or upstream location, as well as the nature and discharge loads of the pollutants. It has to be noted that different categories of pollutants should be examined such as heavy metals, organic pollutants, nutrients and marine litter.

4. References

- [1] Decision IG.20/9. Criteria and Standards for bathing waters quality in the framework of the implementation of Article 7 of the LBS Protocol.
- [2] Decision IG.21/3 on the Ecosystems Approach including adopting definitions of Good Environmental Status (GES) and targets.
- [3] Decision IG.21/7 on the Regional Plan on Marine Litter Management in the Mediterranean in the Framework of Article 15 of the Land Based Sources Protocol.
- [4] Decision IG 19/7 on the Regional Plan on the reduction of BOD5 from urban wastewater in the framework of the implementation of Article 15 of the LBS Protocol.
- [5] COMMISSION DECISION of 1 September 2010 on criteria and methodological standards on good environmental status of marine waters.
- [6] COUNCIL DIRECTIVE of 21 May 1991 concerning urban wastewater treatment (91/271/EEC).
- [7] DIRECTIVE 2008/56/EC OF THE EUROPEAN PARLIAMENT AND OF THE COUNCIL of 17 June 2008 establishing a framework for community action in the field of marine environmental policy (Marine Strategy Framework Directive).
- [8] HELCOM 2013. Final report on implementation of hot spots programme under the Baltic Sea Joint Comprehensive Environmental Action Programme (JCP), 1992-2013. HELCOM Ministerial Meeting.
- [9] HELCOM PITF, 1999. Criteria for inclusion and deletion of hot spots: procedures and guidelines for inclusion and deletion of hot spots. PROGRAMME IMPLEMENTATION TASK FORCE. 21 May 1999.
- [10] OSPAR Commission, 2013. Common Procedure for the Identification of the Eutrophication Status of the OSPAR Maritime Area (Reference number: 2013-8).
- [11] OSPAR Commission, 2010. The Quality Status Report 2010.
- [12] OSPAR Commission, 2003. JAMP Guidance on input trend assessment and the adjustment of loads (Reference number: 2003-9).
- [13] OSPAR Commission, 1998. Principles of the Comprehensive Study on Riverine Inputs and Direct Discharges (RID). (Reference number: 1998-5)
- [14] UNEP/MAP, 2003. Second Report on the pollution hotspots in the Mediterranean. Part I and II.
- [15] UNEP/MAP, 2014. Introduction to pollutant release and transfer register (PRTR) and guidelines for reporting (UNEP(DEPI)/MED WG.399/3).
- [16] UNEP/MAP/WHO, 1996, SURVEY OF POLLUTANTS FROM LAND-BASED SOURCES IN THE MEDITERRANEAN. MAP Technical Reports Series No. 109.

- [17] UNEP/MAP/WHO, 1999. IDENTIFICATION OF PRIORITY POLLUTION HOT SPOTS AND SENSITIVE AREAS IN THE MEDITERRANEAN. MAP Technical Reports Series No. 124.
- [18] Union for the Mediterranean, 2013. Update of priority investment projects for the de-pollution of the Mediterranean Sea from pollution. Project Ref. Number: HORIZON 2020 UFMS /NP/0102/2012.
- [19] World Bank, 2011. Final Report of the project "ADRIATIC SEA ENVIRONMENT PROGRAM: Rapid Assessment of Pollution Hotspots for the Adriatic Sea".

APPENDIX D. Issues/impacts matrix for scoring issues associated with impacts on human health and marine environment*

Index of tables

^{*} The table included in this Appendix is taken from the NAP Guidelines approved in 2004. The Secretariat is reviewing the list of contaminants and will present proposed changes to this table, as appropriate, at the next MED POL FP meeting in June 2015.

Table 1: Issues/impacts matrix for scoring issues associated with impacts on human health and marine environment.

Issue	Score 0 =	Score 1 =	Score 2 =	Score 3 =
Trace Metals	No concern - No evidence of production or product contamination - No evidence of air emissions - No evidence of emissions from solid residues - No evidence of chemical stockpiled - No evidence of chemical being contaminant in production of other chemicals - No evidence of use of the chemical - No evidence of release from liquid effluent	Slight concern - Evidence of limited production - Presence of small sources with possible emissions (e.g. small incineration plants) - Some limited evidence of releases but on a small scale invoking local concerns - Some use of the chemical in small areas - Some limited evidence of releases according to national standards	Historical production evident and production for local use ongoing Present as contaminant in other chemical production Presence of major combustion related sources e.g. large municipal or industrial incinerators Evidence of stockpiles of the chemical Use of chemical in agriculture or industry subregionally	major concern - Major production of chemical for local and export use - Chemical evident as contaminant in large scale production of other chemicals - Known emission of chemical from large scale - Evidence of leakage from major stockpiles of the chemical poorly packaged - Large-scale use of the chemical throughout the region
	 No known or historical levels of chemical contaminant in the environment except background levels of naturally occurring substances No available data to quantify evidence of the chemical found in fish, wildlife animal or human tissue 	 Chemical contaminants are detectable in the environment but below threshold limits defined for the country or region Chemical contaminants are detectable from fish, wildlife, foodstuff or human samples but below threshold limits established for the country or region 	 Chemical contaminants are found in the environment marginally above threshold limits defined for the country or region Limited data available to support chemical existing within fish, wildlife, foodstuff or human tissue at marginal levels above threshold standards for the country or region 	 Chemical contaminant is analysed repeatedly well above threshold limits in the environment defined for the country or region Known contamination of fish, wildlife, foodstuff or humans at levels far exceeding the threshold established for the country or region

	Score 0 =	Score 1 =	Score 2 =	Score 3 =
Issue	No concern	Slight concern	moderate concern	major concern
Organohalogens	 No evidence of production or product contamination No evidence of air emissions No evidence of emissions from solid residues No evidence of chemical stockpiled No evidence of chemical being contaminant in production of other chemicals No evidence of use of the chemical No evidence of release from liquid effluent 	 Evidence of limited production Presence of small sources with possible emissions (e.g. small incineration plants or bleached kraft/pulp mills using chlorine) Some limited evidence of releases but on a small scale invoking local concerns Some use of the chemical in small areas Some limited evidence of releases in compliance with national standards 	- Historical production evident and production for local use ongoing. - Present as contaminant in other chemical production - Presence of major combustion related sources e.g. large municipal or industrial incinerators or large bleached kraft pulp mills - Evidence of stockpiles of the chemical - Use of chemical in agriculture or industry	- Major production of chemical for local and export use - Chemical evident as contaminant in large scale production of other chemicals - Known emission of chemical from large scale incinerators or chlorine bleaching of pulp or other related combustion facilities - Evidence of leakage from major stockpiles of the chemical poorly packaged - Large-scale use of the chemical throughout the Region
	 No known or historical levels of chemical contaminant in the environment except background levels of naturally occurring substances No available data to quantify evidence of the chemical found in fish, wildlife animal or human tissue 	 Chemical contaminants are detectable in the environment but below threshold limits defined for the country or region Chemical contaminants are detectable from fish, wildlife, foodstuff or human samples but below threshold limits established for the country or region 	 Chemical contaminants are found in the environment marginally above threshold limits defined for the country or region Limited data available to support chemical existing within fish, wildlife, foodstuff or human tissue at marginal levels above threshold standards for the country or region 	 Chemical contaminant is analysed repeatedly well above threshold limits in the environment defined for the country or region Known contamination of fish, wildlife, foodstuff or humans at levels far exceeding the threshold established for the country or region

Issue	Score 0 =	Score 1 =	Score 2 =	Score 3 =
Issue	No concern	Slight concern	moderate concern	major concern
BOD from industrial sources	 No evidence of releases from solid residues Evidence of BOD levels in Rivers in compliance with national standards Evidence of releases of all liquid industrial effluents in compliance with the national standards 	 Presence of small sources from small size industries Some limited evidence of releases but on a small scale invoking local concerns 	 Historical releases of BOD from medium size industry Evidence of periodical high BOD levels in coastal rivers 	 BOD releases are evident as contaminant in large scale industries Known releases of BOD from large scale industries Evidence of leakage from major municipal solid waste landfills Evidence of leakage from major industrial solid waste landfills
	 No known or historical levels of BOD in water bodies except background levels of naturally occurring substances No evidence of any eutrophication cases 	- BOD levels are detectable in water bodies but below threshold limits defined for the country or region	 BOD levels are found in water bodies marginally above threshold limits defined for the country or region Historical few harmful effects for marine and rivers wildlife associated with high BOD Levels 	 BOD levels are analysed repeatedly well above threshold limits in water bodies Evidence of repeated harmful effects for marine and rivers wildlife associated with high BOD levels
Issue	Score 0 =	Score 1 =	Score 2 =	Score 3 =
155uc	No concern	Slight concern	moderate concern	major concern
PCBs	 No evidence of production or product contamination No evidence of air emissions No evidence of emissions from solid residues No evidence of chemical 	 Evidence of limited production Presence of small sources with possible emissions (e.g. small incineration plants or bleached kraft/pulp mills using chlorine); Some limited evidence of releases 	 Historical production evident and production for local use ongoing. Present as contaminant in other chemical production Presence of major 	 Major production of chemical for local and export use Chemical evident as contaminant in large scale production of other
	stockpiled	but on a small scale invoking	combustion related sources	chemicals

	 No evidence of chemical being contaminant in production of other chemicals No evidence of use of the chemical No evidence of release from liquid effluent 	local concerns - Some use of the chemical in small areas - Some limited evidence of releases associated with liquid effluents - Chemical contaminants are	e.g. large municipal or industrial incinerators or large bleached kraft pulp mills - Evidence of stockpiles of the chemical - Use of chemical in agriculture or industry	 Known emission of chemical from large scale incinerators or chlorine bleaching of pulp or other related combustion facilities Evidence of leakage from major stockpiles of the chemical poorly packaged Large-scale use of the chemicals in the region Chemical contaminant is
	 No known of historical levels of chemical contaminant in the environment except background levels of naturally occurring substances No available data to quantify evidence of the chemical found in fish, wildlife animal or human tissue 	detectable in the environment but below threshold limits defined for the country or region - Chemical contaminants are detectable from fish, wildlife, foodstuff or human samples but below threshold limits established for the country or region	found in the environment marginally above threshold limits defined for the country or region - Limited data available to support chemical existing within fish, wildlife, foodstuff or human tissue at marginal levels above threshold standards for the country or region	analysed repeatedly well above threshold limits in the environment defined for the country or region Known contamination of fish, wildlife, foodstuff or humans at levels far exceeding the threshold established for the country or region
T	Score 0 =	Score 1 =	Score 2 =	Score 3 =
Issue	No concern	Slight concern	moderate concern	major concern
Solid waste	 Evidence of convenient solid waste management system in the region No noticeable interference with the recreational use of beaches due to litter 	 Evidence of temporary failure of the solid waste management system Some evidence of marine derived litter on beaches Occasional recovery of solid 	 No evidence of solid waste landfill Widespread litter on beaches giving rise to public concern regarding recreational use of beaches 	 No evidence of solid waste management system Incidence of litter on beaches sufficient to deter the public from
	 No reported entanglement of 	waste through trawling activities	- High frequency of benthic	recreational activities

	aquatic organisms with debris		litter recovery and interference with trawling activities - Frequent report of entanglement or suffocation of species by litter	 Trawling activities untenable because of benthic litter and gear entanglement Widespread entanglement and/or suffocation of aquatic species by litter
Issue	Score 0 = No concern	Score 1 = Slight concern	Score 2 = moderate concern	Score 3 = major concern
Batteries and chemicals associated to its manufacturing	 No evidence of production No evidence of air emissions No evidence of emissions from solid residues No evidence of batteries stockpiled No evidence of release from liquid effluent Evidence of extensive recycling (100%) of Batteries 	 Evidence of limited production Presence of small sources with possible emissions (e.g. small incineration plants and landfills) Some limited evidence of releases but on a small scale invoking local concerns Presence of small stockpiles Evidence of medium scale recycling (80%) 	 Historical production evident and production for local use ongoing Presence of major combustion related sources e.g. large municipal or industrial incinerators Evidence of stockpiles of batteries Evidence of small scale recycling (50%) of batteries 	 Major production of batteries for local & export use Chemicals from Batteries production are evident as contaminant in large scale production Evidence of leakage from major stockpiles Large-scale use of batteries throughout the region Evidence of no recycling of batteries
	 No known or historical levels of chemical contaminant in the environment except background levels of naturally occurring substances No available data to quantify evidence of the chemical found in fish, wildlife animal or human tissue 	 Chemical contaminants are detectable in the environment but below threshold limits defined for the country or region Chemical contaminants are detectable from fish, wildlife, foodstuff or human samples but below threshold limits established for the country or region 	 Chemical contaminants are found in the environment marginally above threshold limits defined for the country or region Limited data available to support chemical existing within fish, wildlife, foodstuff or human tissue at 	 Chemical contaminant is analysed repeatedly well above threshold limits in the environment country or region Known contamination of fish, wildlife, foodstuff or humans at levels far exceeding the threshold

			marginal levels above threshold standards for the country or region	established for the country or region
Issue	Score 0 = No concern	Score 1 = Slight concern	Score 2 = moderate concern	Score 3 = major concern
Lub Oil	 No evidence of production No evidence of air emissions No evidence of emissions from solid residues No evidence of lub oil stockpiled No evidence of release from liquid effluent Evidence of full recycling of lub oil 	- Evidence of limited production - Presence of small sources with possible emissions (e.g. small incineration plants and landfills) - Some limited evidence of releases but on a small scale invoking local concerns - Presence of small stockpiles - Evidence of medium scale recycling of lub oil	- Historical production evident and production for local use ongoing - Presence of major combustion related sources e.g. large municipal or industrial incinerators - Evidence of stockpiles of lub oil - Evidence of limited recycling of lub oil	- Major production of lub oil for local and export use - Chemicals from Batteries production are evident as contaminant in large scale production - Evidence of leakage from major stockpiles of the chemical poorly packaged - Large-scale use of lub oil throughout the region - Evidence of no recycling of lub oil
	 No known or historical levels of chemical contaminants from lub oil in the except background levels of naturally occurring substances No available data to quantify evidence of the chemicals originated from lub oil found in fish, wildlife animal or human tissue 	 Chemical contaminants from lub oil are detectable in the environment threshold limits defined for the country or region Chemical contaminants originated from lub oil are detectable from fish, wildlife, foodstuff or human samples but below threshold limits established for the country or region 	 Chemical contaminants from lub oil are found in the environment marginally above threshold limits defined for the country or region Limited data available to support chemicals originated from lub oil existing within fish, wildlife, foodstuff or human tissue at marginal levels above threshold standards for the country 	 Chemical contaminants from lub oil are analysed repeatedly well above threshold limits in the environment defined for the country or region Known contamination of fish, wildlife, foodstuff or humans by chemical originated from lub oil at levels far exceeding the threshold established for the country

UNEP(DEPI)/MED WG.404/7 Annex IV, Appendix D Page 8

Issue	Score 0 =	Score 1 =	Score 2 =	Score 3 =
Issue	No concern	Slight concern	moderate concern	major concern
All issues	 No evidence of violation of Bilateral environmental agreements No evidence of violation of regional and global environmental agreement No evidence of transboundary impacts 	- Potential transboundary impacts	- Increase of GHG emissions	 Evidence of violation of regional and global environmental agreements Potential bilateral conflict

APPENDIX E. List of indicators to assess the LBS, Dumping, Hazardous waste Protocols, NAP and Regional Plans implementation

Table of contents

1.	INTRODUCTION	2
2.	INDICATORS TO ASSESS THE IMPLEMENTATION OF THE LBS, DUMPING AND	
HA	ZARDOUS WASTE PROTOCOLS, LBS REGIONAL PLANS AND NAPS	3
3. S	SELECTION AND PRIORITIZATION METHODOLOGY OF INDICATORS PRESENTED IN N	IAP
UP	DATE DRAFT GUIDELINES	7

1. Introduction

The UNEP/MAP programme of work 2014-2015 adopted by the eighteenth meeting of the Contracting parties (COP 18), 3-6 December 2013, Istanbul, Turkey, mandated the Secretariat to update the MAP reporting system with the view to make it more user friendly, further strengthen its indicator-based dimension as well as complete it with the reporting requirements of the Regional Plans adopted under Article 15 of the LBS Protocol.

COP 18 also requested the contracting parties to update their National Action Plans (NAPs) that were endorsed by COP 14, Portoroz, Slovenia, 2005, in accordance with Article 5 of the LBS Protocol of the Barcelona Convention.

With the view to deliver the above tasks, the Secretariat developed the draft Guidelines for updating the NAPs, including an annex on "NAP follow-up and reporting indicators". The Annex provided a comprehensive list of indicators of relevance for the follow-up of NAPs implementation. The listed indicators were indicators already in use and/or in process of negotiation within and/or outside MAP system, consistent with regional and international reporting requirements relevant to MAP. This document was presented at the MED POL Focal Points (FP) meeting on 26-28 March 2014 in Athens, Greece.

The MED POL FP asked the Secretariat to:

- a) continue its work and conduct an in-depth analysis of the reporting requirements of the LBS, Dumping and Hazardous waste Protocols as well as of the Regional Plans adopted in the framework of the LBS Protocol and recommend a list of ranked indicators for assessing their implementation.
- b) streamline the Protocols and Regional Plans indicators with the NAP follow up and reporting indicators.

With the view to propose the list of potential ranked indicators that fit the reporting requirements of the LBS, Dumping and HW protocols, the Regional Plans and the NAPs the Secretariat carried out a two-step analysis:

The first step included a prioritization exercise of the list of indicators presented at the March 2014 MED POL FP meeting, based on UNEP/MAP Plan Bleu and EEA experience with indicators and presented in section three of this Appendix. In addition, the Secretariat used the opportunity of the workshop on PRTR held in the framework of SEIS Project, in Ankara, Turkey, in June 2014 to review again and carry out a second scoring exercise with participation and contribution of several country experts.

In the second step, **indicators receiving more than 50% of the total scores were** further analyzed and complemented by the Secretariat with other potential indicators based on the in-depth and concrete legal and policy analysis of the relevant provisions of the Barcelona Convention and Protocols. This list was submitted at the MED POL FP meeting held on 18 – 19 December 2014 in Barcelona for its consideration. After a careful review the meeting agreed on the list presented in section 2 of this Annex IV, Appendix E while pointing out the importance of identifying this list of common indicators for the Mediterranean and requesting the Secretariat to work further on assessing the level of maturity for each indicator, for consideration at the forthcoming meetings of the MED POL Focal Points, and as appropriate by other MAP bodies.

2. Indicators to assess the implementation of the LBS, Dumping and Hazardous Waste Protocols, LBS Regional Plans and NAPs

In case of LBS&Regional Plans&NAPs implementation, the indicators should respond to questions related to pollution reduction and prevention trends in the Mediterranean region and the improvement of marine and coastal environment (to achieve the relevant ECAP GES targets) through the implementation of the LBS Protocol, its Regional Plans, Dumping as well as the Hazardous Waste Protocols of the Barcelona Convention as well as the NAPs.

The indicators are organized according to the following structure:

- SAP MED/NAP sectors (based on Annex I of the LBS Protocol).
- Relevant legal and policy questions (from the Protocols and Regional Plans).
- Title of the candidate indicators per each sector and the related codes.
- Units.
- Link to other initiatives and policy/legal frameworks (to be further completed).
- Type.
- Indicator description.
- Information on data sets and sources (to be further completed).
- Reference to the mandatory related obligations under the Barcelona Convention and related Protocols as well as the Regional Plans.
- Total scoring per each candidate indicator (from both steps of the prioritization analysis).

For ease of reference, the legal and policy questions raised per each NAP/SAP sector are presented below together with the title of the candidate indicators as well as related ECAP indicator.

I. Urban development

a) WASTEWATER (NAP/LBS and RP on BOD from WWTP)

Are the agglomerations (areas with a population of more than 2.000 inhabitants and/or economic activities sufficiently concentrated) collecting and treating their urban waste waters before discharging them directly or indirectly into the Mediterranean Sea?

- WW01. Share of population with access to an improved sanitation system (total, urban, rural).
- WW02. Wastewater collected (in population equivalent).
- WW03. Wastewater treated (in population equivalent).

Do collecting systems consider the best technical knowledge notably regarding: (a) the volume and characteristics of urban waste water; (b) the maintenance of piping system for the prevention of leaks; (c) the maintenance of pumping and boosting equipment; and (d) the separation of storm water pipes from collection pipes of WWTP, when applicable?

- WW04. Share of the treated wastewater according to the type of treatment (primary, secondary, tertiary) and, where relevant, share of wastewater reused after treatment.

- WW05. Total loads of BOD5, Total nitrogen, Total phosphorus discharged to the Mediterranean Sea from urban wastewater treatment.

Are the coastal and marine environment and health protected from the adverse effects of the urban waste water direct and or indirect discharges, in particular regarding adverse effects on the oxygen content of the coastal and marine environment and eutrophication phenomena?

ECAP common indicator 7/[WW06]. Concentration of key nutrients in the water column.

ECAP common indicator 8/[WW07]. Chlorophyll A concentration in the water column.

b) **BATHING WATER QUALITY (Decision IG 20/9)**

Is the quality of bathing waters in the Mediterranean countries being improved?

- BW01. Share of bathing water categories: A (Excellent quality), B (Good quality), C (Sufficient) and D (Poor quality) with respect to total number of assessed bathing waters.
- **ECAP Common Indicator 15**/[IND04] "Percentage of intestinal enterococci concentration measurements within established standards")

c) <u>MUNICIPAL SOLID WASTE AND MARINE LITTER</u> (NAP/LBS and RP on Marine Litter management)

Is marine litter pollution in the Mediterranean being prevented and reduced to the minimum?

ECAP Common Indicator 16/[MW01] Trends in the amount of litter washed ashore and/or deposited on coastlines, including analysis of its composition, spatial distribution and, where possible, source.

[ECAP Common Indicator 17/[MW02] Trends in the amount of litter in the water column including microplastics and on the seafloor.

[ECAP Common Indicator 18/[MW03]. Trends in the amount of litter ingested by or entangling marine organisms focusing on selected mammals, marine birds and turtles.] (trial basis)

Is the municipal solid waste management based on the waste hierarchy (prevention, preparing for re-use, recycling, other recovery, e.g. energy recovery and environmentally sound disposal) as a priority order in waste prevention and management legislation and policy?

- MW04. Municipal waste generation per capita.

- MW05. Share of recycled, composted, incinerated, treated in waste-to-energy facilities or landfilled municipal waste with respect to collected amount.
- MW06. Share of generated municipal waste per waste composition category: paper/paperboard, textiles, plastics, glass, metals, other inorganic material, organic material.
- MW07. Number of illegal dumpsites at coastal area that have been closed/remediated over the past 10 years.

Are prevention measures related to: (a) Extended Producer Responsibility, (b) Sustainable Procurement Policies, (c) Voluntary agreements with retailers and supermarkets, (d) Fiscal and economic instruments, (e) Deposits, Return and Restoration System and, (f) Procedures and manufacturing methodologies with plastic industry, being explored and implemented to the extent possible in order to reduce the fraction of plastic packaging waste that goes to landfill or incineration without energy recovery?

- [MW0X. Share of (supermarkets) applying deposit, return and restoration system for plastic beverage bottles.]¹
- MW08. Annual consumption of plastic bags at national level per capita.
- MW09. Share of producers, manufacturer brand owners and first importers responsible for the entire life-cycle of the product with measures prioritizing the ecodesign of the product and the hierarchy of waste management.

d) Urban AIR POLLUTION (NAP/LBS Protocol Annex III)

Is air quality in coastal Mediterranean cities being improved in the Mediterranean?

Indicators already agreed under other relevant multilateral international agreements and EEA as appropriate and relevant assessment described in a concise manner

II. INDUSTRIAL DEVELOPMENT (Barcelona Convention Article 8, LBS Articles 1 and 5, Annex III, Regional Plans (Mercury, POPs, BOD from food sector, NAPs, Dumping Protocol and Hazardous Waste Protocol)

a) INDUSTRIAL POLLUTION

Are the emissions/pollution inputs from industrial land based sources and activities being eliminated, or phased out in the hydrological basin of the Mediterranean?

- **ECAP Common Indicator 11**/[IND01] Concentration of key harmful contaminants measured in the relevant matrix (biota, sediment, seawater).
- **ECAP Common Indicator 12**/[IND02] Level of pollution effects of key contaminants where a cause and effect relationship has been established.²

¹ Indicator to be considered in the future

² It is recommended to consider streamlining of these two indicators (IND01 and IND 02) in the future.

- **ECAP Common Indicator 14**/[IND03] Actual levels of contaminants that have been detected and number of contaminants which have exceeded maximum regulatory levels in commonly consumed seafood.
- IND004. National loads of pollutants from point sources:
 - (a) SO₂, NOx, NH₃, VOC, hydrocarbons, CO, CH₄, TPS, PM10, PM2.5, POPs, heavy metals;
 - (b) PAH, VOC, PCDD/PCDF, Hexachlorobenzene, Cadmium, Chromium, Lead and Mercury which are directly or indirectly discharged to the Mediterranean Sea;
 - (c) Total loads of BOD₅, Total nitrogen, Total phosphorus discharged to the Mediterranean Sea.
- IND05. Number of substances covered by national standards (ELV) for point source discharges into water or air.
- IND06. Share of contaminated sites with toxic, persistent and liable to accumulate substances in the coastal area which have been closed/remediated including spills from industrial accidents.
- IND07. Share of companies within Annex I of the LBS Protocol applying cleaner production, BAT and/or BEP.

b) HOT SPOTS

Is the state of the national hot spots in the Mediterranean periodically monitored and hot spots eliminated?

- HS01. Share of hot spots and sensitive areas covered by monitoring, projects/investments and/or eliminated.

c) DUMPING

Are the quantities of the materials dumped in the sea and their impact monitored and reported to the Secretariat in accordance with Articles 10, 11 and 12 of the Dumping Protocol?

- D01. Annual quantities of materials dumped per category.
- D02. Share of number of permits issued by national competent authorities providing for strict monitoring programmes of marine environment from dumping activities.
- [D03.Number of permits for industrial waste]..

d) HAZARDOUS WASTE

Is the amount of HW generated being reduced and disposed in an environmental sound manner in the Mediterranean?

- [HW01. Amount of hazardous waste generated by Y categories.
- HW02. Amount of hazardous waste environmentally soundly managed or exported by Y categories and by disposal/recovery operation (D disposal, R- recovery, as well as treated in waste to energy facilities).
- HW03. Number of illegal HW trafficking cases]³.

Note on the Regional Plans on the POPs

With regards to POPs Regional Plan and Stockholm Convention provisions, since the timeframe for the reporting period have already passed, related information and indicators will correspond to the reports periodically submitted by the Mediterranean countries to the Secretariat of the SC

3. Selection and prioritization methodology of indicators presented in NAP update draft Guidelines

The list of indicators included in Annex E of NAP update guidelines (Document UNEP (DEPI)MED WG.394/4) is built based on the relevant:

- a) MAP effectiveness indicators adopted in COP 16
- b) MAP reporting system indicators adopted by COP 15
- c) MSSD indicators, 2005
- d) Indicators with regards to other relevant policy frameworks, mainly Horizon 2020 Initiative and IWRM (Integrated Water Resources Management)
- e) Indicators agreed in the framework of relevant MEA.

In general, official indicators are selected based on a thematic approach as it facilitates the connection with the target and legal and political processes, while providing a clear message to policy makers.

The above mentioned indicator list consisted of a spreadsheet with all the potential indicators with fields for Indicator code, Indicator title, Units, SAP/NBB sector, Link to ECAP/Regional plans targets, Link to other policy frameworks, Type of indicator (D = Driving force, P = Pressure, S = State, I = Impact, R = Response), Description, Data source, Criteria and Total.

The selection criteria used for the Sustainable Development Indicators of the United Nations Commission on Sustainable Development (UN-CSD) are:

- Conceptually well founded.
- Understandable (clear, simple and unambiguous).
- Based on data that is readily available or available at a reasonable cost, adequately documented, of good quality and updated at regular intervals.
- Within the capacities of the governments to implement, given logistics, time, technical and other constraints.

The Secretariat used the methodology developed by UNEP/MAP Plan Bleu-RAC consisting of the following criteria:

³ Pending study reservation to ensure that are fully in line with Basel Convention.

- a. Mandatory nature of the indicator within MAP framework.
- b. Relevance
- c. Measurability
- d. Cost effectiveness
- e. Understandable

The scoring used for each criteria is described below:

- **1. Mandatory nature**: Non Mandatory=0; Overall objective (Mandatory but not legally binding)=1; Legally binding=2
 - Legally binding indicators can be those related to requirements or measures established by the Barcelona Convention, Protocols, Regional plans adopted in the framework of Article 15 of the LBS Protocol.
 - Overall objective: those indicators that track the achievement of a related objective/target,
 e.g. from non legally binding regional plans or SAP MED, ECAP indicators or MAP
 effectiveness indicators that have been adopted or approved by COP but are not strictly
 legally binding by themselves.
 - Non mandatory indicators but smart and useful for assessment purposes.
- **2. Relevance**: It is disaggregated into the following five single criterions:
- **a) Meaningful**: it measures the degree to which the indicators meet its intended purpose in coverage, content and detail.

Not meaningful=0; More or less meaningful=1; Highly meaningful=2

- Highly meaningful: the indicator seems intuitively reasonable and it adequately reflects the
 objectives/targets or phenomenon which are intended to measure and is appropriate to the
 needs of the user or purpose.
- Partially meaningful: the indicator is related with objectives/targets or phenomenon which is intended to measure but it does not fully reflect them.
- Not meaningful: the indicators not related with the objectives/targets or it is not appropriate to the needs of the user or purpose.
- **b) Applicable** to different scales: it measures the ability to be disaggregated/broken down into areas of particular interest, such as regional areas.

Applicable to a single scale=0; Applicable only to some scales=1; Applicable to different scales.

- Applicable to different scales: primarily national in scope but able to be disaggregated/broken down into areas of interest, e.g. regional areas. Allow international comparison as it is consistent with those used in international indicators programmes.
- Applicable only to some scales: limited ability to be disaggregated/broken down into areas of interest, e.g, regional areas.
- Applicable to a single scale: only able to be expressed in a single scale.
- c) Conceptually sound: it measures the degree to which the information precisely describes the objective/target or phenomena it was designed to measure. The indicator should be specific, aligned

with the objectives/targets or phenomenon of interest and not with other non-related objective/target or phenomenon.

Not conceptually sound=0; More or less conceptually sound=1; Highly conceptually sound=2

- Highly conceptually sound: the indicator measurement is methodologically sound and fits conceptually for the purpose to which it is being applied. It is specific and fully aligned with the objectives/targets and not with other non-related objective/target or phenomenon.
- More or less conceptually sound: the indicator measurement is more or less methodologically sound and partially fits for the purpose to which it is being applied. It is moderately specific and partially aligned with the objectives/targets, it can be aligned with other non-related objective/target or phenomenon.
- Not conceptually sound: the indicator measurement is not methodologically sound and
 does not fit conceptually for the purpose to which it is being applied. It is unspecific and
 not aligned with the objectives/targets.
- **d)** Responsive to change/sensitivity: it relates to how significantly an indicator varies according to changes in the objectives/targets or phenomenon.

Not responsive to change=0; More or less responsive to change=1; Highly responsive to change=2

- Highly responsive to change: the indicators respond relatively quickly and noticeably to changes, but not show false movements.
- More or less responsive to change: the indicators respond moderately slowly and noticeably to changes, and can show false movements sometimes.
- Not responsive to change: the indicators respond slowly to changes and show false movements frequently.
- **e) Useful to decision makers**: the usefulness of indicators to decision makers is related directly to the ability to track trends over time with regards the objectives/targets or phenomenon which is intended to measure.
 - Highly useful to decision makers: the indicator is related directly to the ability to track trends over time with regards the objectives/targets or phenomenon which are intended to measure.
 - More or less useful to decision makers: the indicator is more or less related to the ability to track trends over time with regards the objectives/targets or phenomenon which are intended to measure.
 - Not useful to decision makers: the indicator is not able to track trends over time with regards the objectives/targets or phenomenon which is intended to measure.
- c) Measurable. It is disaggregated into the following two criterions:
 - a) Based on data readily available: it relates to the degree to which data produced are up to date, published frequently and delivered to schedule.
 - b) Data needs to be collected and reported regularly and frequently. There should also be minimal time lag between the collection and reporting of data, to ensure that indicators are reporting current rather than historical information.

Not available=0; Potentially available=1; Fully available=2

- Fully available: data is directly collected and reported regularly and frequently. There is a minimal time lag between the collection and reporting of data.
- Potentially available: data is not directly collected or reported regularly and frequently. Changes in regular surveys; arrangements with data 'owner'; improved handling of raw data; or shorter release time are needed.
- Not available: data is not available.
- **d)** Cost-effective: it measures whether data are routinely collected either by national statistical services or through international processes.

Not available=0; Potentially available=1; Fully available=2

- Fully cost-effective: data are already collected routinely either by national statistical services or through international processes.
- Potentially cost-effective: data are not routinely collected but minor efforts need to be made for data collection and reporting.
- Not cost-effective: data are not routinely collected and costly efforts need to be made for data collection and reporting.
- d) **Understandable**: it measures whether the indicator is intelligible and easily interpreted. Indicators should be sufficiently simple to be interpreted in practice and be intuitive in the sense that it is obvious what the indicator is measuring.

Not understandable=0; More or less understandable=1; Fully understandable=2

- Fully understandable: the indicator is intelligible and easily interpreted.
- More or less understandable: the indicator is more or less intelligible and interpreted with difficulties.
- Not understandable: the indicator is unintelligible and hardly interpreted.

For each indicator, a total score was deducted from 0 to 18, with a score of 18 meaning that the indicator perfectly meets all the criteria.

APPENDIX F. Information for Developing and Drafting the NAP

Example illustrating the process for developing pollution prevention and control measures regarding marine litter starting from defining quantifiable objectives and elaboration of midterm baseline conditions, to identification of gaps, ending with the selection of required measures to be included in the NAP

Requirement	Example
SAP Requirement for solid waste	By the year 2025 at latest, to base urban solid waste management on reduction at source, separate collection, recycling, composting and environmentally sound disposal
Requirement of the Marine Litter Regional Plan	Reduction of fraction of plastic packaging waste that goes to landfill or incineration without energy recovery by 2019
Relevant ECAP state targets adopted in	Decreasing trend in the number of/amount of marine litter (items) deposited on the coast.
Decision 21.3	Decreasing trend in the number/amount of marine litter items in the water surface and the seafloor
	Decreasing trend in the cases of entanglement or/and a decreasing trend in the stomach content of the sentinel species.
Potential quantifiable objectives and operational targets	(a) To reduce 20% fraction of plastic packaging waste that goes to landfills or incinerators without energy recovery by 2019.(b) To ensure that the fraction of plastic packaging waste that goes to landfill or incinerators without energy recovering decreases at a yearly rate of 5% till 2019.
NAP Mid term Baseline conditions	 No existing quantifiable target Plans for the construction and management of landfills and incinerators in coastal areas Policies that hold industries' liable to damages caused to the marine environment by plastic packaging missing Policies that promote reduction of the amount of plastic used in packaging products or in the service sector do not address required aspects Policies that promote the development of management schemes for plastic packaging waste not yet developed Existing reports publicizing data and information on trends of marine litter in coastal areas and coastal waters
Gaps/Issues	 Lack of national/regional laws that address measures for reducing marine litter along the coastline Lack of investment measures for the construction and management of landfills and incinerators in coastal areas Lack of policies that hold industries' liable to damages caused to the marine environment by plastic packaging Weak policies that promote reduction of the amount of plastic used in packaging products or in the service industry Lack of funding and competencies to carry out monitoring activities for generation and disposal of plastic waste Ineffective public awareness campaigns that address the risk

	caused to human health and the environment as a result of marine litter entanglement or/and the stomach content of the sentinel species - Restricted public access to existing reports publicizing data and information on trends of marine litter in coastal areas and coastal waters
Potential measures for consideration in the NAPs to meet SAP/RP and GES targets	 (a) Legal measures Update industrial solid waste management law to integrate marine litter and plastic recycling Develop regulation regarding monitoring system for marine litter Enforce public access to data and information on pollutants discharges to the environment including marine litter Enforce the implementation of management schemes for plastic packaging waste (b) Technical measures Construct and operate two landfills for coastal waste disposal Establish municipal solid waste collection and segregation centre (c) Policy-driven measures Sign voluntary agreements with the Plastic industry to implement EPR Sign a voluntary agreement with supermarkets to reduce single use bags by 50% Support three public awareness campaigns every year to address the risk caused to human health and the marine environment by marine litter with special emphasis on the role of plastics and microplastics

Logical framework for implementation of selected measures

Measure	Operational Target	Implementation Timetable	Link to SAP/ECAP EO target/RP	Geographical scale	Cost	Capacity Building Needs	Leading institution	Partners	Risks and Assumptions	Monitoring tracking method	Monitoring indicator

Detailed outline and guidance information for drafting the updated NAP.

Following is a proposed table of contents for the updated NAP document with additional explanation on what each section should focus on:

- i) Preface
- ii) Executive summary
- iii) Introduction
 - Background on the national SAP-MED/NAP process.
 - Overview of achievements made in the 2004 NAP and challenges facing implementation of the updated NAP.
- iv) NAP updating process
 - Institutional arrangements.
 - Work methodology.
 - Involved stakeholders and public consultation.
- v) Development of the midterm implementation benchmark
 - Data and information on the baseline situation for each of the following sectors, categorized into policy framework, legal requirements and pollution prevention and control measures:
 - Municipal wastewater
 - Municipal solid waste and marine litter
 - Urban air pollution
 - Industrial aqueous effluents
 - Industrial air pollution
 - Hazardous wastes
 - Agricultural activities
 - Legal and institutional aspects of monitoring, enforcement, reporting, capacity building and public participation
- vi) Defining quantifiable objectives
 - List of the adopted quantifiable objectives or targets based on the requirements derived from the SAP-MED, the Regional Plans and the ECAP targets (Annex A). The list of quantifiable objectives is presented in line with the following SAP- MED priority sectors and substances:
 - Urban municipal wastewater
 - Urban Solid waste
 - Air pollution in urban areas
 - Persistent organic pollutants (POPs)
 - Heavy metals and organo-metallic compounds (Hg, Cd, Pb, Zn, Cu, Cr)
 - Organohalogen compounds (halogenated aliphatic and aromatic hydrocarbons, Chlorinated phenolic compounds and organohalogenated pesticides)
 - Radioactive substances
 - Nutrients and suspended solids from industrial development
 - Hazardous wastes (obsolete chemicals, luboil and batteries)
 - Monitoring
 - Capacity building
 - Public participation
 - Reporting
- vii) Gaps analysis and identification of issues
 - Results of the gap analysis between the midterm baseline and the proposed targets or quantifiable objectives. Gaps to be presented as a list of issues, whereby each is categorized in line with the SAP- MED priority sectors and substances included in section (vi).

viii) Prioritization of issues and identification of potential measures

- Prioritized list of identified issues on a regional level in accordance with the methodology of assessment from the issue/impacts matrix (Annex C). The list is produced for each of the SAP- MED priority sectors and substances included in section (vi).
- ix) Selection of programme of pollution prevention and control measures
 - Selected options to address each of the identified issues for the management of land-based sources of pollution contributing to the pollution of the Mediterranean Sea. Actions/measures to be categorized according to policy and legal measures and technical measures, with emphasis on these requiring significant investments for implementation.
- x) Preparation of a Prioritized List of Investment Projects
 - Top 10 to 12 priority actions/measures which require significant investments are approached as priority national projects. For each of these projects, investments portfolios (IP) and project fiches are prepared.
- xi) Monitoring plan for NAP implementation
 - Information on the institutional arrangements, resources and competencies that the Country will employ to undertake the process for monitoring NAP implementation in order to fulfill the unified list of 21 MED POL indicators included in Annex E.
- xii) Capacity building plan for NAP implementation
 - Formulation of a plan that assigns responsibilities, resources and budgets required for training and capacity-building needs for the tasks to be undertaken for implementation of the NAP.
- xiii) Arrangements for public information, awareness raising and education
 - Arrangements to be introduced to ensure that information is disseminated to the public and to explain how awareness raising and educational campaigns will be organized and implemented.

Appendix G. Guidance on cost-effectiveness and cost-benefit analysis

Table of Contents

INTRODUCTION	2
1 SECTION I: DEFINITIONS OF THE KEY TERMS AND CO	ONCEPTS3
2 SECTION II: HOW DOES THE ECONOMIC ANALYSIS F	IT IN THE NAP UPDATE PROCESS?5
2.1 TASKS UNDER THE SPECIFIC NAP STEPS	6
3 SECTION III: COST-EFFECTIVENESS AND COST-BENE PROGRAMMES OF MEASURES	
3.1 Cost-effectiveness analysis	12
3.2 Cost-benefit analysis	14
3.3 ASSESSMENT OF COSTS, VALUATION AND TEMPORAL ASPECT	S IN CEA AND CBA15
3.3.1 Costing of measures	
3.3.2 Valuation of non-market goods and services	16
3.3.3 Discounting	19
3.4 CEA, CBA OR ALTERNATIVE TOOLS?	
3.5 DATA LIMITATIONS, COMPLEXITIES AND UNCERTAINTIES	21
4 USEFUL REPORTS	23
5 LIST OF REFERENCES	24
6 FURTHER INFORMATION ON COST-EFFECTIVENESS	AND COST-BENEFIT ANALYSIS26
Cost-effectiveness	26
COST-BENEFIT ANALYSIS	27

Introduction

Following the commitment of the Contracting Parties to the Barcelona Convention to update the National Action Plans (NAPs) adopted under Article 5 of the LBS Protocol of the Convention and endorsement of the NAP update Guidelines¹ (main body) at the MED POL Focal Points meeting held in Athens in March 2014, the Secretariat proceeded with the work on finalization of the technical annexes to the Guidelines including a first draft of the guidance on the use of cost-effectiveness and cost-benefit analysis for selection of the programme of pollution prevention and reduction measures. The draft guidance on cost-effectiveness was reviewed by the by the MED POL FO meeting held on 18 – 19 December 2014 in Barcelona, and the changes recommended by the meeting are integrated in this Annex 4, Appendix G.

The principal objective of the NAP update is to identify and prioritize national programme of measures to achieve Good Environmental Status (GES) with regard to pollution-related ecological objectives under the ecosystem approach (ECAP) in the framework of the LBS Protocol and the Regional Plans adopted in line with Article 15 of the LBS Protocol.

In preparing this first draft of the proposed guidance document, the work of the Secretariat was based in particular on the large number of reports and extensive experience gained in this field in the framework of the EU Marine Strategy Framework Directive (EU MSFD) implementation. Moreover, the draft guidance document is strongly rooted in the previous work carried out under the UNEP/MAP system. This especially refers to the Plan Bleu's technical reports on economic and social analysis of the uses of coastal and marine waters in the Mediterranean and on application of different tools and approaches (e.g. cost-benefit analysis, cost of degradation) to economic analysis, as well as to the UNEP/MAP Background paper on Marine Litter Regional Plan. A number of publications discussing methodological issues and practical application of different economic analysis tools that might be particularly useful to NAP update teams are provided in chapter 4 of this document.

The overall goal of the guidance document is to assist the NAP update thematic groups, stakeholders and experts to perform cost-effectiveness (CEA) and/ or cost-benefit (CBA) assessments (or, alternatively, multi-criteria analysis) in prioritizing and selecting the NAP measures/ programmes of measures to achieve GES for pollution related ecological objectives and meet Regional Plans targets. More specifically, the document aims to contribute to:

- sound analysis to underpin the NAP update process and facilitate decision making by providing attainable levels of information (quantitative and/ or qualitative) on effectiveness, costs and benefits of proposed NAP measures;
- overcoming of data gaps and other constraints;
- consistency in the approaches and outcomes of the NAP update in different Contracting Parties (by e.g. providing definitions, advices and guidance on various aspects and components of CEA and CBA) while allowing for specificities in different countries to be taken into account;
- dissemination of knowledge acquired and lessons learnt through the application of these (CEA and CBA) methodologies in related process, in particular through the work of the UNEP/ MAP Plan Bleu and in the EU MSFD implementation;

¹ Guidelines for Updating National Action Plans for the Implementation of the LBS Protocol and its Regional Plans in the Framework of the SAP-MED to Achieve Good Environmental Status for Pollution-Related ECAP Ecological Objectives

• capacity building in the NAP update countries.

The guidance document has three main sections. Section one proposes a number of definitions of terms related to socio-economic analysis. Section two describes at which stages of the NAP update process it is needed to compile, organise and analyse different socio-economic data. Finally, section three provides details on the possible ways of assessing cost-effectiveness, costs and benefits of NAP measures/ programme of measures, discussing particularly important and challenging aspects of the analysis, choices that need to be made and ways to address expected data gaps.

1 Section I: Definitions of the key terms and concepts

For the purpose of this guidance document and the NAP update economic analysis, the following definitions/ terms are used²:

Use of marine waters: Any human activity using or influencing the marine space and/ or ecosystem goods and services provided by marine waters.

Ecosystem services: Goods and services – benefits – that the ecosystem provides to human beings.

Degradation: Reduction in the provision of ecosystem services compared to another state.

Cost of degradation/ socio-economic losses: Foregone welfare, reflecting the reduction in the value of the ecosystem services provided compared to another state.

Socio-economic analysis: A socio-economic analysis aims to identify the impact on human welfare of a given policy. This includes economic as well as social aspects, and may include consideration of the distribution of these impacts across stakeholders. In light of this definition, an explicit distinction between "economic" and "social" analysis is not necessary.

Drivers: Factors (economic sectors and policy instruments) inducing the pressures (e.g. agriculture, fishing, subsidies, regulation).

Pressures: Forces that generate changes in the state of the ecosystem and thereby the provision of its services (e.g. nutrient load, salinity, fishing effort, oil spills, invasive species).

Impacts: Impacts are the consequences for human welfare caused by the drivers and pressures affecting the state of the marine environment.

DPSIR framework: a theoretical framework used for systematically analysing environmental problems on the one hand and identifying measures on the other hand. The DPSIR framework starts with a description of the Driving forces that cause environmental Pressures. These Pressures cause a change in

² Based on WG ESA Guidance document (2010), UNEP/MAP Plan Bleu's reports on economic and social analysis in the Mediterranean, costs of degradation, and methods and tools for socio-economic assessment of forest ecosystem goods and services (2014a, 2014b, 2014 c), Arcadis report (2014) and EC Impact Assessment Guidelines (2009).

³ The NAP update process primarily uses the term 'economic' analysis, however the intention was not to exclude social aspects but rather to simplify the process and used terminology (whereas it is understood that social issues are a constituent part of the analysis).

the State of the environment. This may have Impacts on human wellbeing. If these Impacts are unwanted, policy-makers will Respond by taking actions aimed at the Driving forces to reduce their Pressures.

The Driving forces are the activities, and the social factors driving these activities, that use the marine waters, either directly or indirectly, and consequently impact the marine environment. The use of marine waters puts Pressure on the marine environment in various ways. The pressures degrade the State of the environment, which Impact upon human health and the value of ecosystem goods and services. Society can decide to Respond by acting on the Driving forces, Pressures, State as well as the Impact of the problem by implementing measures and incentives (i.e. policy instruments).

Specific examples of what is in general understood under each element in the DPSIR sequence are provided below.

Driving forces	Pressures	State (of marine waters and ecosystems)	Impacts	Responses
Socio-economic activities (uses of marine waters) i.e. economic sectors such as tourism, industries, shipping, fisheries	Emissions/ pollution loads, extractions, disturbances	E.g. deteriorating bathing water quality, raised concentrations of contaminants, declining fish stocks, etc.	E.g. loss of recreation value, negative impacts on human health, reduced revenues from fishing etc.	Policies and measures aiming to reduce pressures and impacts (e.g. pollution standards, fishing quotas) and to reach set objectives (such as GES)

Use value: The use value captures the direct link between ecosystem services and human welfare.

- <u>Direct use value</u> includes the profits from direct use of marine environment ("economic" value) and wider benefits that are more difficult to measure, since they are not captured by market interactions, for example recreational activities such as swimming, fishing, scuba diving etc., as well as the importance to local coastal communities of maintaining their marine heritage ("social" value).
- <u>Indirect use value</u> includes the benefits we derive from the environment's provision of ecosystem services such as waste decomposition or carbon sequestration.

Non-use value: The non-use value describes, for example, the importance people attach to knowing that a healthy sea surrounds them and that this resource may be passed on to future generations.

Valuation: A set of steps/ methods performed in order to determine Total Economic Value (use and non-use values) of ecosystem goods and services that do not have a market price. Valuation can be applied to assess the overall value of ecosystem services or to assess economic value of changes in ecosystem services.

Costs: Costs of measures differ depending on their type⁴. In case of technical measures, additional costs of introducing new measures mainly consist of <u>direct investment and operational costs</u>. The costs associated with the policy instruments and their implementation are indirect costs and they include:

⁴ Definitions of the different types of measures are provided in the main body of the Guidelines.

- Administrative costs for the regulator: research, information and meeting costs, enactment and lobbying costs, design and implementation costs and administration, monitoring and prosecution costs. Most of these costs are costs of labour time for researchers, court staff, legislators, government staff etc.
- Compliance costs for the regulated: investment in abatement equipment or additional costs related to changed behaviour, administrative costs e.g. costs of applying for permits, monitoring costs;
- External costs: environmental and resource costs.

Benefits: The benefits from measures can be described by identifying use and non-use values. The use values can be separated into direct use values such as fishery production and recreation and indirect use values such as values of environmental functions or the effects on living conditions. Non-use values capture the less tangible values derived from the implementation of the measures (for example the values of preserving certain ecosystems for future generations).

Once identified, expected benefits (both environmental and socio-economic ones) associated with implementation of measures can be either fully monetised or (in cases large uncertainties are involved) given for illustrative purposes only. The monetization and/ or description of benefits normally requires to carry out a literature review of available studies in the area of the proposed policy and verify whether economic estimates can be adopted in that context. There are areas where economic benefits are easier to ascertain (for example financial savings associated with the proposal or recreational and tourism benefits) whereas for others it might be more challenging due to many scientific and economic uncertainties (e.g. ecosystem services valuation, health effects, etc.). It is good practice to explain at minimum in qualitative term what are the benefits associated with the measure in question.

Cost-effectiveness analysis (CEA): A decision support method which relates the costs of alternative ways of producing the same or similar outcomes to a measure of those resulting outcomes.

Cost-benefit analysis (CBA): A decision support method which aims to compare all relevant benefits and costs (in monetary terms) of an alternative (project, policy or programme), including impacts on environmental goods and services.

Multi-criteria analysis (MCA): A decision support method that can be used to evaluate and compare different alternatives according to their performance with regard to a selected set of evaluation criteria.

2 Section II: How does the economic analysis fit in the NAP update process?

The steps in the NAP update process have been recommended in the main body of the *Guidelines* (UNEP(DEPI)MED WG.393/10). Economic analysis, that is the compilation of data necessary to perform them and the very application of cost-effectiveness and cost-benefit assessments, will need to be carried out throughout the entire process, whereas the following NAP phases are particularly important:

- Step 1: assessment of the NAP midterm implementation benchmark;
- Step 4: prioritizing issues and identifying potential measures (based on *inter alia* socio-economic losses):
- Step 5: selection of the programme of pollution reduction measures (based on criteria that will include costs and benefits from their implementation, among others).

The role of the economic analysis and specific tasks that will need to be undertaken in each NAP update step are described below. The steps for which economic assessments are of major significance are paid special attention and elaborated in more detail. The economic analysis should be undertaken by the appropriate specialists in the NAP update teams and tightly linked to the other analytical segments, drawing from them, supporting them and/ or serving as a basis for their development.

The Contracting Parties may build on other policy processes where similar economic analysis methods and approaches have been used to support their NAP update processes to ensure coherence and effectiveness.

2.1 Tasks under the specific NAP steps

Step 1: Assessment of the NAP midterm implementation benchmark

Within the first step in the NAP update, measures implemented since the first NAP was adopted need to be described and the current baseline established. Following the establishment of midterm implementation benchmark, future trends in pressures and impacts also need to be described assuming the existing policies and measures.

In conducting this part of the analysis, the NAP update teams should also compile information on economic sectors and activities affecting marine environment and analyse them in a way as to establish what are the main uses of marine environment having in mind their significance in socio-economic and in terms of their environmental impacts. Two important tasks at this phase of the economic analysis are to: 1) identify and describe different uses of marine environment with related pressures and impacts; and 2) assess direct and indirect benefits from different uses. For both, description of current conditions and projection of trends is needed.

1. <u>Identifying and describing different uses of marine environment; identifying and describing pressures from these uses and related impacts</u>. The key questions that need to be answered are: what are the different human activities and their impacts on the coastal and marine environment? To the extent possible, all information should be quantified. Data on pressures and impacts should be acquired from thematic experts and consultants working on the analysis of policies, NBB preparation and other pollution related aspects of the assessment of NAP midterm implementation benchmark. Additional sources (such as national and regional statistics, analytical reports and studies) will be needed to compile information on specific socio-economic topics.

At this stage the following information is recommended to be taken over from the baseline description, amended as appropriate and organised in order to enable further steps in economic analysis:

- number and size of settlements,
- quantities of treated and untreated municipal wastewater discharged into the sea/ tributaries; municipal waste and principal disposal methods;
- number, size and type of industries having an impact on marine environment,
- quantities and type of industrial waste and wastewater generated (the disposal of which affects marine environment);
- extent of agricultural activities in the coastal area,
- fishing (e.g. size of the fishing fleet, total catches etc.) and aquaculture activities (areas used for aquaculture, production, etc.);

- tourism data accompanied with pressures and impacts from tourism;
- *number and type of ports and related pressures;*
- use of marine waters for energy generation, if any; etc.

In addition to the description of existing conditions, a projection of pressures and impacts under the assumed continuation of existing policies and measures need to be made. The role of the economic analysis will be to provide a projection of expected changes in the uses of marine environment to allow for estimation of pressures and impacts. UNEP/ MAP Plan Bleu's report on economic and social analysis of the uses of marine waters in the Mediterranean (2014a) can be used as a good example of how to structure and organize socio-economic data. The report is also relevant for the assessment of benefits (described in the following paragraphs).

2. Making an inventory of, and to the extent possible <u>assessing direct and indirect benefits of different uses of marine environment.</u> This entails collection of data on e.g. revenues, turnover, gross value added, employment, direct and indirect contribution to GDP, etc. from different economic activities⁵. In cases when adequately disaggregated (e.g. gross value added from coastal industries; employment in coastal agriculture etc.) and quantified data will not be readily available, the NAP update teams/ consultants should make an effort to come up with closest possible approximations and/ or qualitative description of benefits with the overall aim to have a clear picture of the magnitude and significance of different economic sectors.

In addition to standard economic measures of benefits (such as figures on employment, revenues, etc.), it will be also necessary to consider less conventional measures of benefits provided by marine environment (such as goods and services provided by ecosystems). Since these do not necessarily have market value, there will be a need to carry out their valuation using some of the established techniques (discussed in more detail in section III of this document) or to rely on valuation studies, if existent, that have already assessed benefits provided by respective marine ecosystems. A growing number of such studies is available in different countries and they can serve as a valuable source to overcome data gaps and/ or avoid time and resource demanding assessments being carried within NAP update. In this phase of NAP update assessment, it will be necessary to identify and describe direct and indirect benefits and compile existing information from various sources, while as the valuation itself, when necessary and opted for, will be carried out at later stages of the analysis (e.g. for estimation of socio-economic losses and selection of measures under steps 4 and 5 of the NAP update).

In carrying out the two tasks (describing the human activities affecting the marine environment and the benefits deriving from it), it is recommended that the economic expert/s in NAP update teams follow the approach to determination of geographic scope⁶ applied in the NBB preparation and use the related data

⁵ The indicators that are most commonly used to asses socio-economic benefits/ use values from different sectors are value added, production value, income and employment.

⁶ The available guidance on MSFD implementation (e.g. WG ESA, 2010) highlights the importance of adequate definition of spatial, sectoral and temporal aspects. First of all, there is a need to define the size of the ecosystem, that is, to define the relevant borders of the ecosystem subject to the analysis. In the analysis one must also determine what economic sectors should be included in order to address the consequences of the problem as well as the policy responses. To include all sectors impacting on or being affected by the marine ecosystem services or all sectors affected by measures /policy instruments might not be practically possible or even justified. For practical reasons, focus might have to be restricted to capture the main sectors connected to the problem either as drivers or as those economic sectors affected by the impacts. The temporal aspect means addressing the following two questions: i) what are the dynamics of the system? and ii) how do drivers, pressures, and states change over time? The temporal

from identification and classification of pollution sources (with related emissions). Due to the complexity of marine environment and expected lack of (disaggregated) data, the teams performing the analysis are likely to face difficulties particularly in their efforts to link certain impacts to relevant pressures and sources. Useful advices on the challenging task of establishing causal relationship between the state of ecosystems and economic activities can be found, amongst others, in the UNEP/MAP Plan Blue's report on setting the scope for assessment of costs of degradation.

Discussion of future trends in pressures and impacts, as well as discussion of effects these may have on the benefits from different uses of marine environment, in the first step of the NAP analysis will need to include information such as what pollution loads are expected over time if there is no change in current policies and measures and what will be the related impacts. Examples of the questions that need to be answered through integration of the economic and other segments of the analysis (if possible in a quantified manner) include:

- will the existing industries (as well as tourism, population, agriculture, etc.) grow or decline and to what extent/ at what pace;
- what will it mean in terms of quantities of the main pollutants reaching marine waters, direct or indirect uses of marine ecosystems;
- what impacts will it have on the state of marine ecosystems; and
- what will be the resulting impacts (gains or losses) for human wellbeing.

These projections will not be an exclusive or even predominant responsibility of the economic expert/s in the NAP update teams, however it is very important that close cooperation and coordination with experts working on pollution reduction is ensured and that all available data and knowledge are mobilized to arrive at the best possible projection of trends.

This is pivotal for determination of gaps (difference between baseline and set objectives), which make a starting point for identification of potential (new) measures that are needed to bridge the gaps. Omissions and mistakes in one phase of the analysis are likely to be carried over into the next one, thus affecting (in a negative way) accuracy and usefulness of the overall assessment. When quantification of future pressures and impacts (as well as of expected changes in benefits) will not be possible, qualitative assessments should be made to give as detailed as possible picture of the likely developments in human activities affecting marine environment over time.

Step 2: Definition of quantifiable objectives and operational targets

The definition of objectives and targets will primarily rely on the commitments stemming from the ECAP-GES and Regional Plans in the framework of SAP-MED as well as on the national priorities. Nevertheless, it is important to consider socio-economic conditions and have in mind possible specific concerns when setting up the environmental targets. A good baseline description of economic sectors (uses of marine waters) and related benefits, with projection of trends (resulting from the 2 economic analysis tasks performed in the NAP update step 1) will be of a great use for objectives and targets setting.

scale of the socio-economic and environmental impacts of concern can be addressed through scenarios analysis. Understanding the dynamics of the ecosystem is vital in order to make scenarios as well as identify the appropriate policy responses.

Step 3: Identification of gaps/issues

Identification of gaps between midterm baseline and set objectives/ targets and assessment of the ability of existing measures to bridge the gap will also entail analysis of economic factors (including financial and/ or fiscal ones) and issues that prevent achievement of desired objectives. For example, barriers relating to wastewater management that are found in many countries are low levels of water tariffs, which slows down development of wastewater collection and treatment systems. Similarly, uptake of cleaner technologies in coastal industries is frequently hindered by the fact that there are no instruments (such as tax alleviations, pollution charges) to incentivise or dis-incentivise their introduction.

Step 4: Prioritization of issues and identification of potential measures

Prioritisation of issues and identification of measures is another step in the NAP update process where economic analysis will play a very important role, as one of the envisaged criteria for prioritisation of issues are socio-economic losses that will ensue if the set objectives are not met and if there is deterioration in the state of marine environment. The role of economic analysis at this stage of the NAP update is to provide as precise as possible data on the extent of losses that can be expected if appropriate measures are not introduced to close the gap between baseline and GES targets.

The main task under this step is to describe in qualitative and, if possible, in quantitative terms the costs that are expected to occur if the status of marine waters and ecosystems deteriorates. According to the UNEP/ MAP Plan Blue's report (2014 b), to cost of degradation corresponds to a loss of welfare and can be assessed in different ways, e.g. through a foregone benefit, a loss of profits, the increase in production costs or rise of mitigation costs. The main challenges highlighted in the report include definition of the reference against which the degradation will be assessed, establishment of causal relationships and assigning a monetary value on impacts that result from environmental change.

Various approaches – ecosystem, thematic and cost-based approach – to estimating the costs of degradation have been developed and used, mainly in the context of the EU MSFD implementation (the main elements of the three approaches are presented in table 2-1). Experiences are also gained in non-EU countries, for example as a part of the Regional Governance and Knowledge Generation (ReGoKo) project⁷, and should be utilised to the greatest possible extent in the NAP update process.

Each of these approaches employs different valuation methods including qualitative, quantitative and monetary valuation. The assessments can be qualitative and quantitative in the sense that they can provide evidence of the types of ecosystem services that might be lost and the extent of that loss, without monetisation (e.g. assessment of a decline in fish stocks without assigning a value to the change).

Monetary valuation is a way of capturing people's valuation of the ecosystem services and is applied for services that are not traded and priced in any market. To be able to compute the economic value of environmental change influencing non-market ecosystem services, special valuation methods have been developed. Valuation methods fall broadly into two main categories: economic and non-economic. Each valuation technique has its advantages and disadvantages. Market data, cost-based data (including use of abatement costs) and the "production function approach" can elicit monetary values that have a strong foundation in robust data, but these methods cannot derive values that are not traded in any market.

⁷ Under the project, UNEP/MAP Plan Bleu supports activities on strengthening the knowledge base on the socio-economic importance of maritime activities in the Mediterranean basin and on the cost of degradation of the marine environment at national level. This initiative includes the development of socio-economic assessments of key maritime activities and of ecosystem service losses for selected Mediterranean countries.

Choice modelling and contingent valuation can capture more of the total economic value of an ecosystem service (particularly non-use values), but the theoretical foundation for these analyses has been questioned. A summary table of the *pros* and *cons* of various valuation techniques is provided in the section III, preceded with a more detailed explanation of different valuation methods.

Step 5: Selection of a programme of pollution reduction measures

Selection of a programme of pollution reduction measures is a crucial step in the NAP update where NAP teams will propose a set of the most needed and effective measures from the list of prioritised potential measures. The criteria of selection will include priority rank, ability to integrate with other measures, impact on marine environment, technical feasibility, implementation timetable as well as costs of implementation and cost-effectiveness/ cost-benefit ratios (or net present values). This is therefore the NAP update stage where CEA/ CBA will be used (to the applicable/ practicable extent). More details on why, how and when to apply CEA/ CBA (or use alternative tolls) are provided in Section III of this document.

Step 6: Development of NAP follow-up and reporting plan

A set of indicators that will be included in the NAP and the plan on how to follow-up and report on NAP implementation will also need to include data/ indicators from the economic analysis the countries will deem appropriate for monitoring and eventual updating of programme of measures. It is suggested that the NAP follow up plan includes recommendations on the main research needs and adjustments in the information and statistical systems to allow for better assessment of the effectiveness and sustainability of NAP measures.

Step 7: Drafting the NAP

The final step in the NAP update includes evaluation of the overall sustainability of the programme of measures and consultations, thus offering an opportunity to check rigorousness and consistency of the economic analysis once again. In the consultation phase in particular, principles and methods used in the economic analysis should be explained and results checked with a wide range of stakeholders. Any comments and suggestions regarding the estimation of costs and benefits (how realistic are they, have any significant omissions been made etc.) should be considered ad integrated to the greatest possible extent in the final version of the NAP in a concise manner. The results of the economic analysis will help decision makers to include in the final NAP an effective and sustainable set of measures to achieve ECAP GES and Regional Plans targets in the framework of SAP-MED.

2-1: Approaches to estimating the cost of degradation, UNEP/MAP Plan Bleu (2014b)

Key issues	The ecosystem services approach	The thematic approach	The cost-based approach
Ways of addressing the costs	The cost of degradation is defined as the difference in values of ecosystem services provided in two different situations: the Good Environmental Status (GES) and a "Business as Usual" (BAU) Scenario.	The cost of degradation is analysed through costs, expenses and losses of benefits incurred by degradation themes arising from current environmental situation compared to a reference status characterized by GES achievement.	The cost of degradation is analysed through current quantified spending for preventing further degradation in comparison to the current situation.
Objective	Communicate at an early stage on the potential lost benefits if an environmental policy is not implemented. Benefits of implementing the policy could also later on be compared with the costs of implementing it.	Assess current cost of degradation and compare them with a GES situation (extracosts). Get an overview of current socio-economic impacts of environmental degradation. Provide a knowledge base to assess costs and benefits of future measures.	Get a quantified overview of current socio- economic impacts of environmental degradation. Inform on the financing structure for more appropriate decisions regarding who should bear future costs.
Main steps (as defined by WG ESA)	 Define GES using the qualitative descriptors listed in the MSFD. Assess the environmental status in a Business As Usual (BAU) scenario. Describe in qualitative and, if possible, quantitative terms the difference between the GES and the environmental status in the BAU scenario, i.e. the degradation of the marine environment. Describe the consequences to human well-being of degradation of the marine environment, either qualitatively, quantitatively or in monetary terms. 	 Define degradation themes, e.g. marine litter, chemical compounds etc.; Define a reference condition, for example a condition where targets for good environmental status are achieved; Describe in qualitative and, if possible, quantitative terms the difference between the reference condition and the present environmental status, i.e. the degradation of the marine environment, for all the degradation themes; Describe the consequences to human well-being of degradation of the marine environment, either qualitatively, quantitatively or in monetary terms. 	 Identify all current legislation that is intended to improve the marine environment; Assess the costs of this legislation to the public and private sectors; Assess the proportion of this legislation that can be justified on the basis of its effect on the marine environment (as opposed to health or on-shore environmental effects); Add together costs that are attributable to protecting the marine environment from all the different legislation you have assessed.
Example of costs considered	If more fish were available in the sea, fishing quotas could be increased and fishermen could make X € more profits. Non-use values could also be increased.	Today $X \in$ are spent to mitigate the negative effects of water pollution on aquaculture.	Today X € are spent for less environmentally damaging anti-fouling materials and other technical measures built into ships to comply with the International Oil Pollution Compensation (IOPC) Fund

3 Section III: Cost-effectiveness and cost-benefit analysis of measures/ programmes of measures

The aim of this section is to:

- provide brief explanation of the tools and outline their possible uses;
- recommend practical steps in potential application of the CEA/ CBA in the NAP update process and suggest alternative approaches in case full scale economic assessments will not be doable;
- provide more information on methodologies and particularly challenging aspects of conducting the CEA/ CBA and point out possible ways for overcoming the challenges.

More detailed formation on the CEA and CBA (with references to different sources) can be found in chapter 6 of this document.

3.1 Cost-effectiveness analysis

The cost-effectiveness analysis has been widely applied in evaluating different policy options and specific measures/ projects and an extensive literature on both the theoretical underpinnings of the concept and on the practical experiences and *pros* and *cons* of its applications is available.

CEA is an analysis of the costs of alternative individual and/ or sets or programmes of measures designed to meet a well specified/ quantified objective. It is often interpreted as a tool that helps find the least-cost solution for meeting a prescribed target (for example, how to attain a set level of nitrogen in coastal waters at least costs). The cost-effectiveness is calculated by dividing the annualised costs of the assessed measures/ sets of measures by a quantified physical effect. Marginal costs of different assessed options can, for example, be defined as the increase in total abatement costs when pollution loads are decreased by 1 ton or 1 kilogram per year. As long as marginal costs are not equal, it is possible to obtain the same level of pollution reduction at lower costs by shifting emission reduction from high cost to lower cost measures. CEA is normally used when it is difficult or impossible to express benefits from different measures in monetary terms.

In the steps 1-4 of the NAP update process, baseline will be defined, specific environmental objectives/ operational targets (e.g. reduction in nutrient inputs, bringing concentrations of contaminants below the levels giving rise to pollution effects, etc.) will be determined and potential measures to bridge the gaps between the baseline and target situations identified. Provided that the data is available and the national NAP teams deem it appropriate (within the step 5 of the NAP update), it is recommended to conduct a CEA for specific measures/ sets of measures by carrying out the following tasks:

- 1. Assess the effectiveness of these measures in reaching the environmental objective;
- 2. Assess the costs of these measures;
- 3. Rank measures in terms of increasing unit costs;
- 4. Assess the least cost way to reach the environmental objective/ target.

In case sufficient data will not be available for monetary expression of costs of all measures, the experiences with the implementation of the EU MSFD show that the use of qualitative and semi-

quantitative approaches is also possible and can give valuable results. Examples of several possible approaches are summarised in points a) to d) below.

a) <u>Collecting opinion of experts, civil servants and scientists</u> (through workshop and interviews) on the contribution of each measure to the GES indicators. This approach is useful in situations when physical effects of potential measures can be identified but not quantified. An illustration referring to marine litter is presented below.

Measures	Effect
Additional fishing for litter	Negative effect: decreased seafloor integrity
Additional beach cleaning on non- bathing beaches (once a year)	Less litter on the beach
Adding individually recognisable markers to fishing nets and wires	Reduce illegal or improper spill of nets (the first source of litter on the beach)

- b) A scoring system can be applied to classify:
 - expected reduction of different pressures for each measure, and
 - the relation (and importance) of each pressure for each individual target (and indicator)

as low, moderate, high or very high, based on the set of pre-determined criteria. Multiplying the expected reduction in pressure with the importance of a pressure for a certain target gives the on-site effect for a certain measure (displayed on a scale 1 to 5). The pressures are then scored according to their geographic dimension using the same classes (low to very high). Multiplying the on-site effect and scale of the effect gives the overall effectiveness of the measure. The effectiveness scores are then compared with costs scores in a matrix form to allow for conclusion on the overall cost-effectiveness of measures. This approach is particularly useful to overcome the knowledge gaps regarding driver-effect-pressure relations.

- c) <u>Environmental effectiveness of measures can be evaluated and classified</u> (as strong, potentially strong, or uncertain) <u>and compared with categories of implementation costs</u> (low, moderate and high). Based on such an analysis, four levels of cost-effectiveness can be defined:
 - cost-effective measures,
 - moderate cost-effective measures,
 - low cost-effective measures, and
 - non cost-effective measure.
- d) A 'scale' ("+++" to "---") system can be used to assess costs and effectiveness (and possibly other criteria including benefits, feasibility, etc.) of NAP measures when monetized assessments will not be possible.

It is recommended that NAP update teams consider using the approach of evaluating and comparing effectiveness and costs (example c) to categorise measures in terms of their overall cost-effectiveness. The advantage of the approach is its simplicity. On the other hand, its application leaves a large room for arbitrary assessments and efforts should be made in the NAP update process to reduce subjectivity (by e.g. conducting the assessment in a workshop setting and reaching an agreement of various stakeholders on the assigned categories, or by defining detailed criteria on how to evaluate effectiveness).

3.2 Cost-benefit analysis

CBA is a method for comparing policy measures against the baseline situation in terms of their advantages (benefits) and disadvantages (costs). This essentially involves estimating all of the negative and positive economic, social and environmental impacts. CBA can be done at various levels, depending on data availability. It can be either a full CBA when the most significant part of both costs and benefits can be monetised, or a partial CBA in cases when quantification/ monetisation will only be possible for a part of the costs and benefits. The results of this analysis can be interpreted as a benefit to cost (B-C) ratio (total benefits divided by total costs) where a ratio larger than one indicates that the policy measure is beneficial, or as a net present value (NPV - the present value of the net benefits) where a positive NPV indicates a welfare improvement.

When conducting a full CBA in the NAP update process will be deemed appropriate, the following steps are recommended (adapted from Turner et al, 2010):

- 1. Definition of the details of each measure/ set of measures subject to the analysis, including the 'do nothing' option (i.e. projection of trends in pressures and impacts without analysed intervention/s).
- 2. Determining the spatial and temporal scales of the analysis (i.e. over what population is it appropriate to sum the costs and benefits and over what time period do the costs and benefits arise?).
- 3. Identification of the costs and benefits and their monetary values. Monetary value may be based on the market value of a good or service or on its replacement cost (if that can be calculated), or, in the case of some environmental goods and services, by use of various valuation techniques. To enable valid comparisons, all monetary values must refer to a common point in time the base year to give 'present' values. A standard discount rate is applied so that costs and benefits of measures with varying time scales can be compared (some considerations to support the choice of discount rate are provided in sub-section 3.3.3).
- 4. Compare the economic efficiency of various options through comparison of their benefit-cost ratios or net present values.

If the resources would permit it, it is also recommended to carry out a sensitivity analysis to assess the impact (on the benefit cost ratio and/ or net present value) of changes in the values of central parameters, e.g. the value of costs and benefits or the discount rate. By examining the impact that increasing costs (or reduced benefits) may have on the net present value, the breakeven point can be determined whereby the assessed option would be no longer justifiable.

It is preferred that the costs and benefits are expressed in monetary terms, but this is not a requirement to call an analysis a cost-benefit analysis. In cases full monetisation will not be possible, a qualitative description of costs and benefits could be performed instead to meet the needs of the NAP update and aid the decision making process.

Specific examples of the application of cost-benefit analyses are available from the UNEP/MAP Plan Bleu's (2014c) and Arcadis (2014) reports. The Plan Bleu's report is particularly valuable as it describes in detail concrete steps and methods that need to be applied at each CBA stage with an illustration for a project-level analysis (example of CBA for an afforestation project is provided). A limited number of examples from applying CBA in the framework of the EU MSFD implementation is also available.

3.3 Assessment of costs, valuation and temporal aspects in CEA and CBA

Three very important and challenging aspects in conducting CEA and/or CBA are related to techniques and approaches used to assess the costs of measures, include values for non-market goods and services and to allow for comparison of costs and benefits that occur at different times. The following sub-sections provide more information and the main guidance points for each of these.

3.3.1 Costing of measures

The main question to be answered in costing of potential NAP measures (as an input for CEA/ CBA or criteria for prioritisation of measures) is how much the implementation of the given measure costs the society (in terms of public and private costs). To answer this question, nature of the given measure needs to be determined and its breakdown into basic components and/ or inputs needed for implementation provided. Different types of measures require different types of input to be implemented, and these inputs are fundamental for costing i.e. for estimation of costs.

- Technical measures: some benchmarks or indicators usually exist for concrete interventions with tangible results (covering investment and operational costs). For example, feasibility studies may have been carried out for WWTP in a given region of the country and unit costs per population equivalent can be derived and used for similar projects/ measures. Alternatively, some international costing methods could be applied⁸, while for example using Purchasing Power Parities to adjust the costs to national circumstances. Waste management strategies can be also a useful source of information for the assessment of costs as they may include information on e.g. number of improper waste disposal sites in the coastal region the remediation of which is needed and a number of landfills to be constructed with estimation of costs. Other national plans may be a useful source of information on costs and contain e.g. information on number of industries in which technological changes are needed to address contaminants, scale of investments needed and similar. UNEP MAP Background document on marine litter regional plan (2013) and indicative costs provided therein on e.g. clean-up costs (per km of coast cleaned, per person to control litter, costs associated with fishing gear retrieval etc.) could be used for the assessment of costs of marine litter management measures.
- <u>Legislative measures</u> the time needed to draft the laws and administer them are the main cost elements for this type of measures. Private costs (i.e. costs to entities to which the regulation applies) can be assessed by translating legal provisions into specific requirements needed to comply with the law and by estimating their costs.
- Policy instruments tax breaks to stimulate introduction of cleaner technologies will have a clear cost for the national (regional and/ or local) budgets in terms of public revenues forgone. In addition to that, some indirect costs will incur relating to additional work of civil servants needed to administer the scheme. Introduction of economic instruments (e.g. pollution taxes and/ or charges, deposit-refund systems and similar) will also have a distinct cost linked to administration and enforcement (work of relevant tax and other public services, perhaps environmental funds, to collect the revenues, costs of monitoring the discharges, work of inspectorates to enforce the regulation etc.).

⁸ UfM report *Update priority investment projects for protecting the Mediterranean Sea from pollution: evaluation of NAP investment portfolio – regional analysis*, for example, assessed investment costs of priority wastewater projects by using cost functions developed by COWI under FEASIBLE model whereas an adjustment (reduction) of 80% was applied for Southern Mediterranean countries.

• <u>Capacity building and awareness raising</u> measures can be costed by e.g. determining how many people need to undergo training courses, take part in study visits and similar. Public campaigns costs can be assessed by breaking down the measures into type of communication materials, media time, work of specialized consultants etc.

A more difficult part of the analysis will be estimation of costs/ losses that would be incurred to the economy and society if the degradation is allowed (due to continuation of current measures and policies or under 'no measures' assumption) since these estimates include both use (direct and indirect) and non-use values.

As regards the benefits, the main questions are: How to quantify benefits? Is it always possible? How to provide for monetary expression of certain benefits that are expected to be generated by identified measures⁹? How do we value achievement of good ecological status yet make sure the estimates are not arbitrary? Answers to some of these questions can be found through the use of techniques and approaches that are not always straightforward, are somewhat sensitive and frequently disputed (such as valuation of non-market goods and services and discounting – briefly discussed in the following sub-sections).

3.3.2 Valuation of non-market goods and services

Costs of positive and negative changes in an ecosystem as well as benefits from implementing certain measures can be captured through valuation of ecosystem services and products. The UNEP/ MAP Plan Bleu report (2014c) is a useful source of information on valuation as it presents the basic concepts and describes selected valuation methods (market price, cost based, hedonic pricing, travel cost as well as stated preferences and other methods).

In order to understand the value of an ecosystem it is necessary to characterise and quantify the relationships between ecosystems and the provision of ecosystem services, and to identify the ways in which these impact on human welfare. Contributions to human welfare i.e. benefits from ecosystem services can be translated into economic value using economic valuation techniques. To arrive at economic value of changes in ecosystem services, the following steps are recommended (based on Defra, 2007):

- 1. Establish the environmental baseline;
- 2. Identify and provide qualitative assessment of the potential impacts of measures on ecosystem services;
- 3. Quantify the impacts of measures on specific ecosystem services;
- 4. Assess the effects on human welfare;
- 5. Value the changes in ecosystem services.

Valuation is the last stage of an often detailed assessment of the impacts on ecosystem services arising from a given measure/ set of measures or policies. As already mentioned, there are two types of valuation methods: economic, which is consistent with use in a cost-benefit analysis context, and non-economic (deliberative and participatory methods). The concept of total economic value (TEV) consisting from use and non-use values with different sub-categories is presented in figure 3-1 as it is important for understanding and comparing different valuation methods.

⁹ For example, how much will BOD₅ emissions be reduced if certain measure is implemented and what benefit will it generate for the marine ecosystems and society.

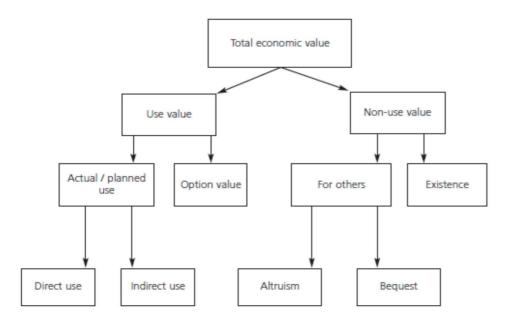


Figure 3-1: Total economic value framework, Defra, 2007

Economic valuation methods attempt to elicit public preferences for changes in the state of the environment in monetary terms. The main types of economic valuation methods available are Revealed Preference and Stated Preference methods.

Revealed Preference (RP) methods rely on data regarding individuals' preferences for a marketable good which includes environmental attributes. These techniques rely on actual markets. Specific techniques falling into this group are: market prices, averting behaviour, hedonic pricing, travel cost method, and random utility modelling. Market prices and averting behaviour can also be classified under pricing techniques¹⁰.

Stated Preference (SP) methods use carefully structured questionnaires to elicit individuals' preferences for a given change in a natural resource or environmental attribute. In principle, SP methods can be applied in a wide range of contexts and are the only methods that can estimate non-use values which can be a significant component of overall TEV for some natural resources. Contingent valuation and choice modelling are the main SP techniques used.

An indicative applicability of these methods in the context of specific categories of ecosystem services is presented in the table 3-1 which at the same time provides information on benefits and limitations of different approaches.

¹⁰ Pricing approaches use observed market prices either as direct measures of economic value of an ecosystem service (e.g. market prices, avertive expenditure, damage costs avoided) or as a proxy for the value (referred to as cost-based approaches). Cost-based approaches to valuing environmental goods and services consider the costs that arise in relation to the provision of environmental goods and services, which may be directly observed from markets such as: opportunity cost; cost of alternatives, and replacement costs. However, as these methods are based on costs, they do not strictly measure utility (and are therefore not included under the TEV framework), that is, they are non-demand curve methods and need to be used with care.

Table 3-1: Choice of valuation methods, Defra, 2007

Valuation	Element of	Ecosystem service(s) valued	Benefits of	Limitations of
method	TEV captured		approach	approach
Market	Direct and	Those that contribute to marketed	Market data	Limited to those
prices	indirect use	products e.g. timber, fish, genetic	readily available	ecosystem services for
		information	and robust	which a market exists
Cost-based	Direct and	Depends on the existence of	Market data	Can potentially
approaches	indirect use	relevant markets for the ecosystem	readily available	overestimate actual
		service in question. Examples	and robust	value
		include man-made defences being		
		used as proxy for wetlands storm		
		protection; expenditure on water		
		filtration as proxy for value of		
D 1 (T 1'	water pollution damages	36 1 . 1 .	D
Production	Indirect use	Environmental services that serve	Market data	Data-intensive and
function		as input to market products e.g.	readily available	data on changes in
approach		effects of air or water quality on	and robust	services and the impact
		agricultural production and forestry		on production often
Hedonic	Direct and	output	Based on	missing
	indirect use	Ecosystem services that contribute	market	Very data-intensive
pricing	mairect use	to air quality, visual amenity, landscape, quiet i.e. attributes that	data, so	and limited mainly to services related to
		can be appreciated by potential	relatively	
		buyers	robust figures	property
Travel cost	Direct and	All ecosystems services that	Based on	Generally limited to
Traver cost	indirect use	contribute to recreational activities	observed	recreational benefits.
	maneet use	contribute to recreational activities	behaviour	Difficulties arise when
			benaviour	trips are made to
				multiple destinations.
Random	Direct and	All ecosystems services that	Based on	Limited to use values
utility	indirect use	contribute to recreational activities	observed	
			behaviour	
Contingent	Use and non-use	All ecosystem services	Able to capture	Bias in responses,
valuation		•	use and non-use	resource-intensive
			values	method, hypothetical
				nature of the market
Choice	Use and non-use	All ecosystem services	Able to capture	Similar to contingent
modelling			use and non-use	valuation above
			values	

Non-economic valuation – deliberative or participatory – approaches¹¹ tend to explore how opinions are formed or preferences expressed in units other than money. The decision on the choice of valuation methods does not need to be eliminatory (economic or non-economic). Instead (depending on the context) a combination of the two can be applied.

_

¹¹ Include qualitative semi-structured surveys, group deliberative discussions (such as focus groups or deliberative forums), citizens' juries, health-based approaches (such as quality-adjusted life years or health-year equivalents) and others.

3.3.3 Discounting

Discounting is a method used to value at the same date economic flows and stocks which have originated in different points in time. Discount rate is the rate used for discounting future values to the present. In cost-benefit analysis, there is a distinction between a private and a social rate of discount. A private rate of discount reflects the time preference of private consumers; a social rate is based on the government's view, which can be more long-sighted as it attempts, in most cases, to take into account the welfare of future generations (WATECO, 2003).

The discount rate used may have a significant impact on the outcome of the analysis, as it affects the value of future costs and benefits. Since benefits usually occur quite some time after measures are taken the temporal weight of these, given by the discount rate, will have a significant effect on the benefit side in a cost-benefit analysis. Since present values of future benefits becomes less the further ahead in the future they occur, assuming a positive discount rate, a hyperbolic discount rate is used in some cases. A hyperbolic discount rate implies a discount rate that is decreasing between different time periods (an example used by WG ESA in their 2010 Guidance document is provided in the table below).

Time horizon	Discount rate
0-10 years	3 %
10-30 years	2 %
30-75 years	1 %
> 75 years	0.5%

By using a hyperbolic discount rate the benefits occurring far into the future are given a relatively larger weight, than if a constant discount rate had been used. This might be justified by the fact that uncertainty increases as the impacts of projects occur further into the future.

Since any level of discount rate used will be questioned, a sensitivity analysis with regard to the discount is recommended to be applied in any assessment. It is also recommended to provide an explanation on the motivation behind the specific choice of discount rate.

3.4 CEA, CBA or alternative tools?

When evaluating different policy options, measures or projects, the economic analysis normally looks at two questions: i) is a given objective worth achieving, and ii) if yes, what is the most cost-effective way of achieving it. Cost-benefit analysis is used to address the first question while the second one can be answered by applying the cost-effectiveness analysis.

Another way of making the choice of using the CEA or CBA is to look at the nature of the question that is being analysed. If the task is meeting some environmental standard, complying with a law or achieving a target, then CEA is the appropriate course of action. If the question is one of choosing between a number of different possible policy or project options which do not involve compliance with standards or targets, then CBA is the most appropriate assessment tool.

Further questions to be considered in determining whether to undertake a CEA are:

- Have functional relationships between measures, pressures and impacts been described?
- Is the socio-economic data collected in the first step of the NAP update sufficient to allow a cost-effectiveness assessment?
- What are the gaps in information and what actions are needed to fill the gap?

While as CEA can help to prioritise measures, its limitation is that the estimation of costs for the application of this tool does not consider the full socio-economic and environmental impacts. The effectiveness assessment is based on the contribution of a measure to a specific target and not the full range of benefits. Another important limitation of CEA is to do with the assessment of the effectiveness of combination of measures.

CBA can provide a very useful and reliable input into the decision-making system, provided that it is carried out fully and impartially. However, translating all the costs and benefits of a project, policy or management scenario into monetary terms can be impractical or it may not give useful results. It should be remembered that CBA only provides an aid to decision making and that the option providing highest benefit per unit cost may not be the most appropriate on other grounds. In these situations multi-criteria analysis (MCA) can provide an alternative as it permits the inclusion of non-monetary criteria into the assessment and explicitly allows for stakeholder deliberations and dialogue.

Multi-criteria analysis (MCA) is a decision support method that can be used to evaluate different alternatives (e.g. different policy options) according to their performance against a selected set of evaluation criteria. These performances are presented in a so called performance matrix, or consequence table. MCA applies cost-benefit thinking to cases where it is necessary to deal with impacts that are a mixture of qualitative, quantitative and monetary data and where are varying degrees of certainty.

The main steps of MCA, as recommended in the UNEP/MAP Plan Bleu's report (2014 c), are:

Step 1: Establish the aims of the MCA, the decision makers and other stakeholders

Before starting the MCA, it is crucial to clearly define the objective of the MCA (why it is done) and to define who should be involved in the MCA process (e.g. decision makers and other stakeholders).

Step 2: Identify alternatives

After the objectives and the stakeholders are identified, the alternatives (e.g. alternative management approaches, measures or similar) to be evaluated should be listed.

Step 3: Define the criteria (and the corresponding objectives) that reflect the relevant consequences of each option

Defining the criteria is a crucial part of the MCA. The selected criteria should reflect all the important characteristics of the evaluated alternatives.

Step 4: Describe the performance of each alternative against the criteria in the performance matrix and determine the score matrix (scoring)

Before the scoring can be performed, all evaluated alternatives should be described, with regards to the selected criteria. These descriptions should be done in a neutral and objective way, not to influence the evaluation process.

Step 5: Assign weights to each of the criteria to reflect their relative importance (weighting).

This step introduces the relative importance of the criteria, and thus adds another dimension to the evaluation process. The users involved in a MCA may not only differ in their judgment of the performance on criteria, but also in the relative importance they attach to different criteria).

Step 6: Combine the weights and scores for each of the options to derive overall values.

Step 7: Analyse the results

Based on the obtained results, recommendations can be made regarding which alternative would be the best (overall) or which performs best on a single criterion.

The following strengths and weaknesses of multi-criteria analysis have been identified:

Strengths	Weaknesses
 Enables taking into account impacts that are not easily given monetary values. Facilitates stakeholder involvement. Makes the appraisal and decision-making process more transparent. 	 No built-in standard value, as it applies values (criteria and weights) specific to the evaluated option. Comparisons between studies with different valuation criteria and weights are very limited. Requires well developed participation processes and strongly depends on stakeholder willingness to participate.

In case the countries will choose to apply MCA to support selection of the programme of measures, the analysis itself will be conducted in the step 5 of the NAP update. Some elements of the MCA will however need to be determined in earlier NAP phases (e.g. alternatives to be assessed will in fact be determined in the NAP step 4 when potential measures will be identified).

3.5 Data limitations, complexities and uncertainties

Complexities of marine environment¹² pose numerous difficulties for assessing the cause-effect relationships between pressures, impacts, state and related socio-economic losses or gains. This in turn makes the assessment of effectiveness and benefits of different measures more complicated. In a cost-effectiveness analysis, for example, effectiveness can be either assessed by looking at a pressure (tons of emissions reduced) or an impact (avoided damage or improvements in environmental quality). Which of the two is applicable depends on how the objectives (which the assessed measures are set to achieve) are defined. In practice, most assessments tend to focus on pressures, since they are less challenging to measure and since the causality between measures and effects is easier to establish.

Lack of data and uncertainties due to complexity of marine environment, insufficient monitoring and information systems in many of the countries that will perform NAP update as well as other factors are expected to affect significantly economic analysis and possible application of CEA and CBA. Nevertheless, these limitations should not be used as a justification not to conduct the analysis and every effort should be made to apply the logic and elements of cost-effectiveness and cost-benefit assessments in determining programmes of pollution reduction measures and to utilise to the greatest possible extent potential of these tools.

Available studies and reviews show that carrying out full scale CBA and monetising all the costs and benefits is a significant challenge but at the same they provide examples of good practices in overcoming such challenges. These can provide ideas and point out to useful practices for the development of the NAP economic analysis.

¹² Including for example the following facts: the seas are an open access resource; there are transboundary effects and mixing/ accumulation of pollutants and impacts; there are gaps in scientific knowledge on the dynamics of marine ecosystems and their reaction to external stresses; and similar.

To address data gaps, the NAP update teams need to make sure that all the useful sources of information are identified in the beginning of the process including in particular any information on non-economic uses of marine waters, non-use values, correlations between drivers, pressures and state/ impacts. Available data should be used in the best possible way and a pragmatic approach should be employed, while setting the basis for more comprehensive analyses in the future. Usage of a mix of quantitative and qualitative data and expert judgments is strongly encouraged in all the cases when full quantification will not be possible.

The following simple recommendations drawn from the existing experiences with similar types of the analysis can be useful:

- Start preparations early;
- Identify all relevant national sources and studies; identify comparable regional/ international sources and examples;
- Know (agree upon) what role will the economic analysis have in the decision making process;
- Assess available data and decide on appropriate tools to be used;
- Organise data in the manner that will allow consequent steps in the analysis (e.g. develop a database of measures with uniform data on costs and effects of measures)
- Identify any areas where new assessments/ data collection is necessary having in mind time and resource limitations;
- Try to keep the analysis simple, focusing on the main pressures and impacts;
- When quantification is not possible, use qualitative approaches;
- Identify research needs and adjustments in the monitoring and statistical systems for the future.

It is also strongly recommended to the NAP update teams to note down any gaps in knowledge, lack of data, and uncertainties that will be faced in the process, to explain clearly assumptions and approximations made, and to discuss possible effects all of these may have on the deployed methodologies and obtained results.

4 Useful reports

European Commission DG ENV (2010). WG ESA: Economic and social analysis for the Initial assessment for the marine strategy framework directive: a guidance document [Provides a comprehensive overview of issues relevant for the EU MSFD Implementation most of which are highly significant for the NAP update too. The most relevant topics covered include economic and social analysis of the use of marine waters; cost of degradation; and valuation methods]

Plan Bleu (2014a), Economic and social analysis of the uses of the coastal and marine waters in the Mediterranean, Characterization and impacts of the Fisheries, Aquaculture, Tourism and recreational activities, Maritime transport and Offshore extraction of oil and gas sectors, Technical Report, Plan Bleu, Valbonne, available from: www.planbleu.org [Report prepared in the context of implementation of the MAP Ecosystem Approach Initiative EcAp; it analyzes fisheries, aquaculture, tourism and recreational activities, maritime transport and offshore exploitation of oil and gas at the scale of the Mediterranean basin as well as at a sub-regional level. Production and socioeconomic indicators are presented for each sector]

Plan Bleu, ACTeon (2014b), Scoping study for the assessment of the costs of degradation of the Mediterranean marine ecosystems, Technical Report, Plan Bleu, Valbonne [Discusses the relevance of different assessment methods that can be applied for assessing the costs imposed on society by the current state of degradation of the Mediterranean marine & coastal ecosystems]

Plan Blue, EFIMED and CTFC (2014c) Methods and tools for socio-economic assessment of goods and services provided by Mediterranean forest ecosystems, Technical Report, Plan Bleu, Valbonne [Provides useful information on the theory behind valuation methods, cost-benefit and multi criteria analysis together with concrete examples on the application of these tools and methodologies]

Arcadis (2014), Background document summarising experiences with respect to economic analysis to support member states with the development of their programme of measures for the Marine Strategy Framework Directive [Prepared in the framework of WG ESA activities, contains discussion of the concepts and practices from different Member States (including ongoing work) on the role and approach of economic analysis in the EU MSFD PoM development]

European Commission (2003). WATECO Guidance document n.o. 1. Economics and the environment [Contains information on the methodological tools for undertaking the economic analysis and on preparations for conducting the cost-effectiveness analysis]

5 List of references

- 1. Arcadis (2014). Background document summarising experiences with respect to economic analysis to support member states with the development of their programme of measures for the Marine Strategy Framework Directive. Report prepared for the EC DG Environment, Working group on economic and social assessment (WG ESA)
- 2. Defra (Department for Environment, Food and Rural Affairs) (2007). An Introductory Guide to Valuing Ecosystem Services. London: Department of Food and Rural Affairs.
- 3. European Commission (2003). Common Implementation Strategy for the Water Framework Directive (2000/60/EC). Guidance document n.o. 1. Economics and the environment. The implementation challenge of the Water Framework Directive. Available online: http://ec.europa.eu/environment/water/water-framework/economics/pdf/Guidance%201%20-%20Economics%20-%20WATECO.pdf
- 4. European Commission (2009). Impact assessment guidelines. Available online: http://ec.europa.eu/smart-regulation/impact/commission_guidelines/commission_guidelines_en.htm
- 5. European Commission (2014). Programmes of measures under MSFD; Recommendations for establishment / implementation and related reporting, Draft, 27 May 2014
- 6. European Commission DG ENV (2010). Working group on economic and social assessment (WG ESA): Economic and social analysis for the Initial assessment for the marine strategy framework directive: a guidance document
- 7. Goerlach, B. Interwies, E and Newcombe, J. (2006). How are we performing? The Role of expost Cost-Effectiveness-Analyses in European Environmental Policies. Paper presented at the 2006 Berlin Conference on the Human Dimensions of Global Environmental Change
- 8. Joint Research Centre of the European Commission (2013). Research needs with regard to the socio-economic analysis under the Marine Strategy Framework Directive; Report from the workshop held in October 2013 under STAGES (Science and Technology Advancing Governance of Good Environmental Status) project
- 9. Plan Bleu (2014a). Economic and social analysis of the uses of the coastal and marine waters in the Mediterranean, Characterization and impacts of the Fisheries, Aquaculture, Tourism and recreational activities, Maritime transport and Offshore extraction of oil and gas sectors, Technical Report, Plan Bleu, Valbonne
- 10. Plan Bleu, ACTeon (2014b). Scoping study for the assessment of the costs of degradation of the Mediterranean marine ecosystems, Technical Report, Plan Bleu, Valbonne

- 11. Plan Blue, EFIMED and CTFC (2014c). Methods and tools for socio-economic assessment of goods and services provided by Mediterranean forest ecosystems, Technical Report, Plan Bleu, Valbonne
- 12. Renda, A. Schrefler, L. Luchetta, Giacomo, L. Zavatta, R. (2013) Assessing the Costs and Benefits of Regulation, Study for the European Commission, Secretariat General; Final report
- 13. Turner, R. Hadley, D. Luisetti, T. Lam, V. and Cheung, W. (2010). Socio-economic assessment within a marine strategy framework. London: Department for Environment, Food and Rural Affairs. Available at: http://www.defra.gov.uk
- 14. UNEP/ MAP (2013), Background Document on Marine Litter Regional Plan Measures and Indicative Cost Estimation of Measures Implementation (UNEP(DEPI)/MED WG.387/Inf.13)

6 Further information on cost-effectiveness and cost-benefit analysis

Cost-effectiveness

Elaboration of the concept and possible application	Source
CEA is used to establish the "least cost solution" to achieve a certain predetermined output. A CEA is an analysis of the costs of alternative individual and/ or sets or programmes of measures designed to meet well specified objective (quantified in physical terms). It can be used to identify the highest level of a physical benefit given available resources (e.g. delivering the maximum reduction in risk exposure subject to a budget constraint), as well as the least-cost method of reaching a prescribed target (e.g. a given concentration level of nitrogen in coastal waters at least costs).	Arcadis report, 2014
CEA is used when measurement of benefits in monetary terms is difficult, or in any other case when any attempt to make a precise monetary measurement of benefits would be redundant due lack of scientific evidence and/ or open to considerable dispute, or where associated uncertainties are high. In the case of multiple objectives a more sophisticated weighted CEA is required, which gives weights to objectives to measure their priority scale.	
In a CEA, the focus lies in first instance on the direct costs ¹³ i.e. the cost of investment and operation associated with the implementation of measures. However if the measure is a policy instrument, an estimation would be necessary of the indirect costs as well. Typically a CEA mainly looks into the financial compliance costs; sometimes a rough estimation of (part of) the administrative costs is made but external costs are rarely known and usually not used.	
The purpose of a cost-effectiveness analysis is to find out how predetermined targets, e.g. threshold values for nutrients or other pollutant loads in a catchment/ coastal waters can be achieved at least cost. Theoretically speaking, the least cost allocation of pollution abatement strategies is found if the marginal costs of the proposed measures are equal. The marginal costs of these abatement measures can for example be defined as the increase in total abatement costs when pollution loads are decreased by 1 ton or 1 kilogram per year. As long as marginal costs are not equal, it is theoretically possible to obtain the same level of pollution reduction at lower costs by shifting emission reduction from high cost measures to lower cost measures.	Turner et al, 2010
A cost-effectiveness analysis seeks to find the best alternative activity, process, or intervention that minimises resource use to achieve a desired result. An <i>ex-ante</i> CEA is performed when the objectives of the public policy have been identified and an analyst or an agency has to find the least cost-option of achieving these objectives. The cost-effectiveness of a policy option is calculated by dividing the annualised costs of the option by a quantified measure of the physical effect, such as animal or plant species recovered,	Goerlach et al, 2006

¹³The direct cost is the cost of investment and operation associated with the implementation of measures. Indirect costs are costs associated with the policy instruments and their implementation and the policy's impact on other environmental targets and on other sectors in the economy.

tons of emissions of a given pollutant reduced, kilometres of river length restored, and so	
on. In this context, the effects of a policy can be both reduced pressures (for example, the	
least-cost option to reduce CO ₂ emissions), or avoided impacts (for example, the cheapest	
way to keep global warming below 2°), where the latter is usually more difficult to assess.	
Different options that achieve/ have achieved the same effect are then compared based on	
their cost. CEA, therefore, does not ask, nor attempts to answer, the question whether the	
policy is justified, in the sense that its benefits to society will exceed its costs to society.	
CEA is sometimes used as a second-best option when a full-blown CBA would be	
desirable, but many effects cannot be captured in monetary form.	
An analysis of the costs of alternative programmes designed to meet a single objective. The	WATECO,
programme which costs less will be the most effective.	2003

Cost-benefit analysis

Elaboration of the concept and possible application	Source
CBA is a method for comparing policy measures against the baseline situation in terms of	Arcadis
their advantages (benefits) and disadvantages (costs). This essentially involves estimating	report, 2014
all of the negative and positive economic, social and environmental impacts, including	
items for which the market does not provide an observable measure of value, accruing to	
all affected societal parties. According to the EC Impact Assessment Guidelines, a CBA	
can be done at various levels, depending on data availability. It can be either a full CBA	
when the most significant part of both costs and benefits can be monetised utilising	
economic values derived through various economic techniques (e.g. market, revealed and	
stated preference-based methods); or a partial CBA in cases where only a part of the costs	
and benefits can be quantified and/or monetised.	
CBA is a means of project or policy appraisal. It involves identifying and measuring, in	Turner et al,
monetary terms, as many of the costs and benefits as possible that relate to a particular	2010
project or course of action. This helps to determine whether the project or policy will	
produce a net gain or loss in economic welfare for society as a whole. As a rule, a project	
(or policy option) is deemed to be efficient if total benefits exceed total costs.	
A CBA compares the costs and benefits in monetary terms. The results of this analysis can	
be interpreted as a benefit to cost (B-C) ratio, i.e. total benefits divided by total costs,	
where a ratio larger than one indicates that the policy measure is economically beneficial,	
or as a net present value (NPV), that is the present value of the net benefits where a	
positive NPV indicates a welfare improvement. Strictly speaking, only those costs and	
benefits are included in a CBA that can be quantified in monetary terms. However, it will	
hardly ever be possible to monetise all impacts all the time: those impacts that cannot be	
monetised are often left out of the analysis. Non-monetised impacts, if considered relevant,	
can nonetheless be included in a qualitative discussion accompanying the discussion of the	
CBA results.	
Cost-benefit analysis (CBA) is a technique for the assessment of the relative desirability of	UNEP/MAP
competing alternatives (events, project, management or policy measures). The assessment	Plan Bleu,
involves the comparison of the current (base case) situation to one or more alternatives	2014c
considering the differences between the base case and the alternatives. For example, to	
evaluate the impact of the application of thinning on the output of forest goods and	
services in a particular forest, the base case (without thinning) would be compared to the	

1	I
alternative scenario (with thinning). The analysis would focus on the differences in costs and benefits, in the situations with and without the management measure. The CBA	
compares the costs and benefits measured in monetary terms.	
The cost-benefit analysis can be conducted from different perspectives. <i>Private CBA</i>	
considers only those costs and benefits from the analysed alternative, which are imposed onto or accrue to a private agent (e.g. individual or firm). Thus, it also considers transfer	
payments (e.g., subsidies, taxes), which the private agent receives or pays to the administration. This type of CBA is also often called financial appraisal. <i>Social CBA</i> in	
turn attempts to assess the overall impact of an alternative on the welfare of the society as	
a whole.	
CBA is carried out in order to compare the economic efficiency implications of alternative	Goerlach et
actions. The benefits from an action are contrasted with the associated costs (including the opportunity costs) within a common analytical framework. To allow comparison of these	al, 2006
costs and benefits measured in widely differing units, a common denominator is used:	
money. This is where most problems usually start since some resources, especially	
environmental resources, are difficult to evaluate in monetary terms. Many of the goods	
and services provided by ecosystems, such as amenity, clean air, biodiversity sustenance, are not traded on a market, hence, no market price is available which reflects their	
economic value. Such prices need to be estimated instead through the use of valuation	
studies, for example eliciting people's willingness to pay for a particular environmental	
good. By comparing costs and benefits in monetary terms, a CBA provides an assessment	
of whether a policy option (or a project) is worth implementing (that is whether the benefits outweigh the costs).	
benefits outweigh the costs).	
The evaluation of an investment project with a long-term perspective from the viewpoint	WATECO,
of the economy as a whole by comparing the effects of undertaking the project with not	2003
doing so.	

APPENDIX H. Reference information on technical guidelines produced by UNEP/MAP for selecting management options for pollution prevention and control

- UNEP/MAP/MED POL/WHO: Municipal wastewater treatment plants in Mediterranean coastal cities Inventory of treatment plants in cities of between 2,000 and 10,000 inhabitants. MAP Technical Reports Series No. 169, UNEP/MAP, Athens, 2008.
- UNEP/MAP/CP RAC: State of the art of sustainable production in the Mediterranean. MAP Technical Reports Series No. 165, UNEP/MAP, Athens, 2006. (English, French, Spanish).
- UNEP/MAP/MED POL/WHO: Municipal wastewater treatment plants in Mediterranean coastal cities (II) UNEP/MAP: Athens, 2004. (English, French).
- UNEP/MAP/MED POL: **Inventories of PCBs and nine pesticides**. UNEP/MAP: Athens, 2004. (English, French)
- UNEP/MAP/MED POL: Plan for the management PCBs waste and nine pesticides for the Mediterranean Region. UNEP/MAP: Athens, 2004. (English, French).
- UNEP/MAP/MED POL/WHO: Guidelines for the management of industrial wastewater for the Mediterranean Region. UNEP/MAP: Athens, 2004. (English, French).
- UNEP/MAP/MED POL/WHO: Guidelines on sewage treatment and disposals for the Mediterranean Region. UNEP/MAP: Athens, 2004. (English, French).
- UNEP/MAP/MED POL: Guidelines for river (including estuaries) pollution monitoring programme for the Mediterranean Region. UNEP/MAP: Athens, 2004. (English, French).
- UNEP/MAP/MED POL/WHO: **Reference handbook on environmental compliance and enforcement in the Mediterranean region.** UNEP/MAP: Athens, 2004. (English, French).
- UNEP/MAP/MED POL/WHO: Guidelines on environmental inspection systems for the Mediterranean region. UNEP/MAP: Athens, 2004. (English, French).
- UNEP/MAP/MED POL/WHO: **Guidelines on management of coastal litter for the Mediterranean region**. UNEP/MAP: Athens, 2004. (English, French).
- UNEP/MAP/MED POL: Plan for the management of hazardous waste, including inventory of hazardous waste in the Mediterranean region. UNEP/MAP: Athens, 2004. (English, French).
- UNEP/MAP/RAC/CP: Guidelines for the application of Best Available Techniques (BATs), Best Environmental Practices (BEPs) and Cleaner Technologies (CTs) in industries of the Mediterranean countries. UNEP/MAP: Athens, 2004. (English, French).
- UNEP/MAP/RAC/CP: Plan for the reduction by 20% by 2010 of the generation of hazardous wastes from industrial installations for the Mediterranean region. UNEP/MAP: Athens, 2004. (English, French).
- UNEP/MAP/MED POL: Plan on reduction of input of BOD by 50% by 2010 from industrial sources for the Mediterranean region. UNEP/MAP: Athens, 2004. (English, French, Arabic).
- UNEP/MAP/RAC/CP: Guidelines for the application of Best Environmental Practices (BEPs) for the rational use of fertilisers and the reduction of nutrient loss from agriculture for the Mediterranean region. UNEP/MAP: Athens, 2004. (English, French, Arabic).

- UNEP/MAP/RAC/CP: Guidelines for the application of Best Available Techniques (BATs) and Best Available Practices (BEPs) in industrial sources of BOD, nutrients and suspended solids for the Mediterranean region. UNEP/MAP: Athens, 2004. (English, French).
- UNEP/MAP/MED POL: Riverine transport of water, sediments and pollutants to the Mediterranean Sea. UNEP/MAP: Athens, 2003. (English)
- UNEP/MAP/MED POL: **Mariculture in the Mediterranean**. UNEP/MAP: Athens, 2004. (English).
- UNEP/MAP/MED POL: **Sea Water Desalination in the Mediterranean: Assessment and Guidelines.** UNEP/MAP: Athens, 2003. (English, French)
- UNEP/MAP/MED POL: Guidelines for the management of fish waste or organic materials resulting from the processing of fish and other marine organisms. UNEP/MAP: Athens, 2002. (English, French, Spanish & Arabic)
- UNEP/MAP: Atmospheric Transport and Deposition of Pollutants into the Mediterranean Sea: Final Reports on Research Projects. UNEP/MAP: Athens, 2001. (English)
- UNEP/MAP/WHO: Remedial Actions for Pollution Mitigation and Rehabilitation in Cases of Non-compliance with Established Criteria. UNEP/MAP: Athens, 2001. (English)
- UNEP/MAP/WMO: Atmospheric Input of Persistent Organic Pollutants to the Mediterranean Sea. UNEP/MAP: Athens, 2001. (English)
- UNEP/MAP/MED POL: Guidelines for the Management of Dredged Material. UNEP/MAP: Athens, 2000. (English, French, Spanish and Arabic)
- UNEP/MAP/MED POL/WHO: Municipal Wastewater Treatment Plants in Mediterranean Coastal Cities. UNEP/MAP: Athens, 2000 (English, French).
- UNEP/MAP/WHO: **Identification of Priority Hotspots and Sensitive Areas in the Mediterranean.** UNEP/MAP: Athens, 1999. (English, French).
- UNEP/MAP/WMO: **Atmospheric Input of Mercury to the Mediterranean Sea.** UNEP/MAP: Athens, 1998. English).
- UNEP/MAP/WMO: The Input of Anthropogenic Airborne Nitrogen to the Mediterranean Sea through its Watershed. UNEP/MAP: Athens, 1997 (English).
- UNEP/MAP/WHO: Guidelines for submarine outfall structures for Mediterranean small and medium-sized coastal communities. UNEP/MAP: Athens, 1996 (English, French).
- UNEP/MAP/WHO: Guidelines for treatment of effluents prior to discharge into the Mediterranean Sea. UNEP/MAP: Athens, 1996 (English).
- UNEP/MAP/FAO: Baseline studies and monitoring of DDT, PCBs and other chlorinated hydrocarbons in marine organisms (MED POL III). UNEP/MAP: Athens, 1986 (Parts in English, French or Spanish only).
- UNEP/MAP/FAO: Baseline studies and monitoring of metals, particularly mercury and cadmium, in marine organisms (MED POL II). UNEP/MAP: Athens, 1986 (Parts in English, French or Spanish only).
- UNEP/MAP/IOC/WMO: **Baseline studies and monitoring of oil and petroleum hydrocarbons in marine waters.** UNEP/MAP: Athens, 1986 (Parts in English, French or Spanish only).