



Stocktaking of activities and actions on the GPML Digital Platform since its establishment (UNEP) (10 min)

Forum on the Multi-stakeholder Platform on Marine Litter and Microplastics


Global Challenges and Solutions Needed

- From **Duplication and lack of data and information**
 - ► To integrated Knowledge and Data
- From Lack of harmonization
 - To promoting unified approaches
- From Lack of coordinated action
 - → To a common framework to implement Action Plans and measure progress
- From Lack of ad hoc and regular collaboration among Stakeholders
 - To co-developed solutions

How?

The GPML is working with Partner to create a common digital platform that brings together curated data, information, and innovative technologies AND convenes stakeholders across sectors to give access to all







The Implementation Timeline **GPML** Digital **Platform** Final Phase (Jun 2023) Phase 2 (Sep 2021) Phase 1 (Feb 2021) - Full fledged release - Database integration - Geo-spatial component - Stakeholder engagement - Data catalogue Phase 4 (Sep 2022) - Events sharing - 7IMDC Phase 5 (2023) Phase 3 (Feb 2022) - UNEA-6 - resumed UNEA-5







What does success look like?

By 2023

GPML Digital Platform



Integrate data and information from multiple sources



Connect stakeholders



Facilitate target setting and measuring progress



Identify gaps and priority actions



Coordinate and guide action based on the best available information



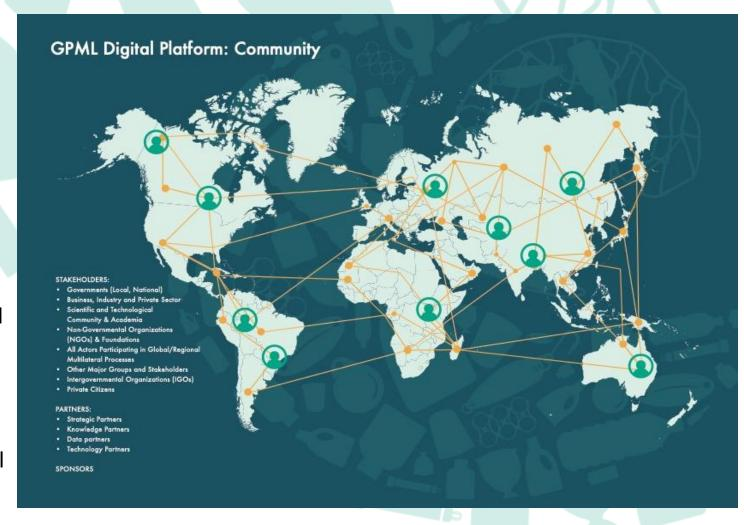
Multi-stakeholder Platform

How does the GPML link individuals and entities from different groups?

- Governments
- Private Sector
- Non-profit Organizations and Other Major Groups and Stakeholders
- Intergovernmental Organizations and Global/Regional multilateral processes
- Scientific and Technological Community and Accademia
- Private Citizens

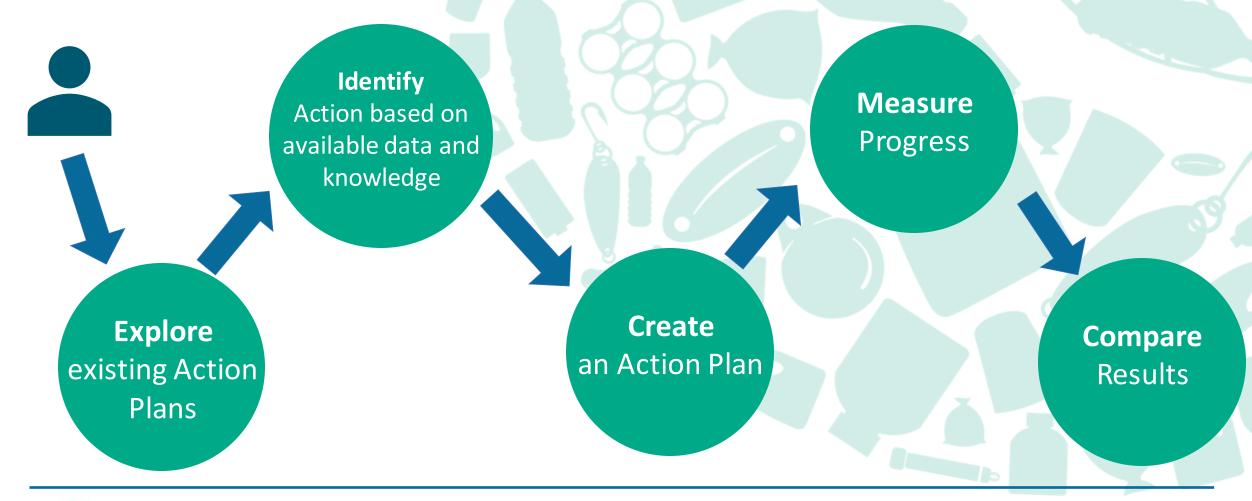
Broad Geo-coverage reach:

- Global, Transnational, National, Sub-national
- Open to Entities and Individuals

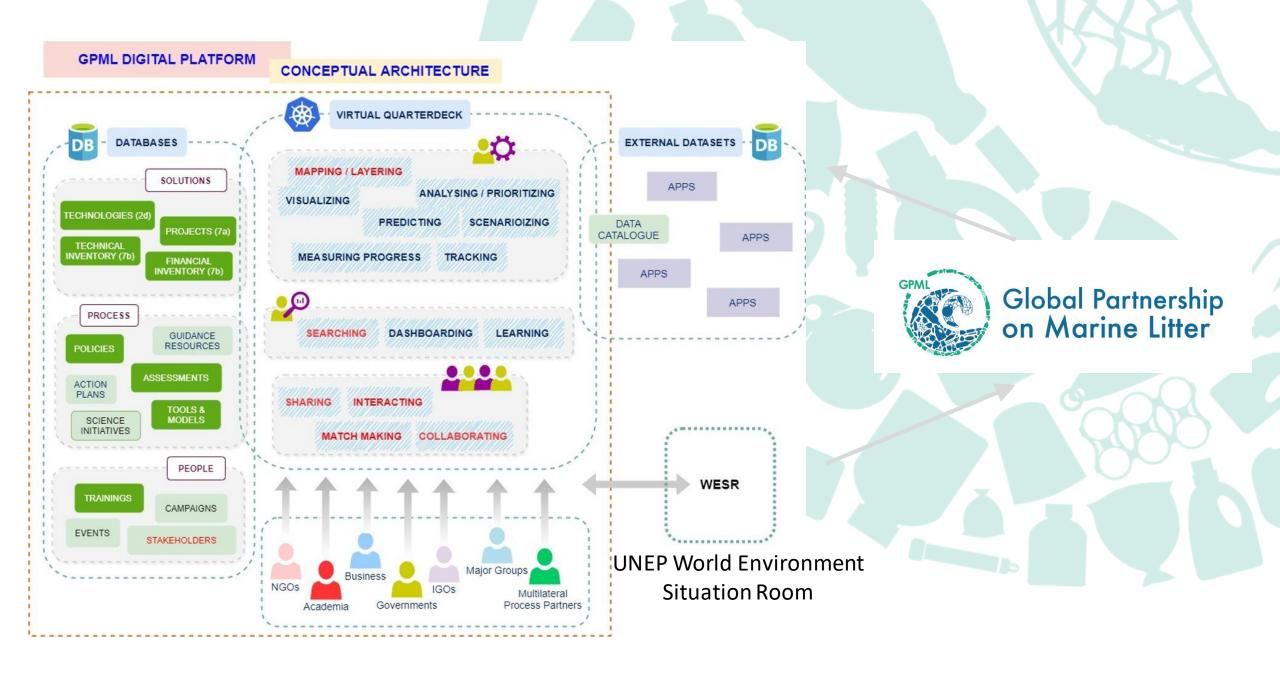




How does the GPML Digital Platform support the development and implementation of Action Plans?





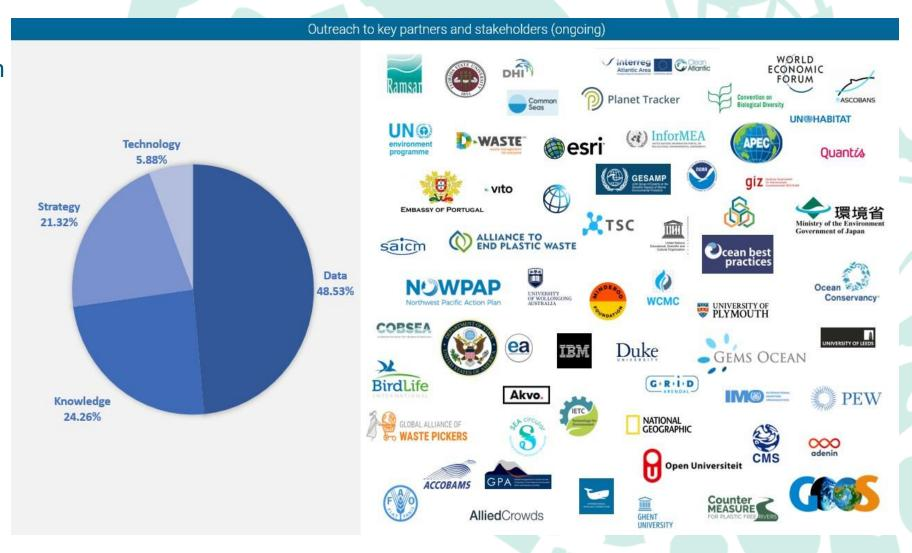


Partnership

Stakeholders' coordination

Stakeholders' coordination

- Partners which range from strategic, to data, knowledge and technology partners
- Data focus on the entire lifecycle (e.g., water, waste, ocean...etc.)





Resources for Action

Stakeholders' coordination

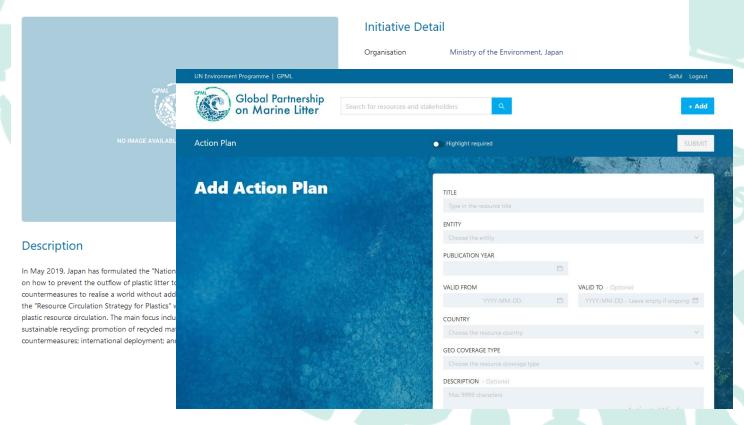
378 Total **INITIATIVES**

- 61 Legislation, Standards, Rules
- 115 Working with People
- 44 Technology and Processes
- 46 Monitoring and Analysis
- 112 Other
- 25 Product By Design
- 216 Waste Management
 - 148 Technical Resources
 - 77 Financing Resources
 - 46 Action Plans
 - 276 Policies
 - 75 Technologies
 - 54 Events



Formulation of Policy Frameworks



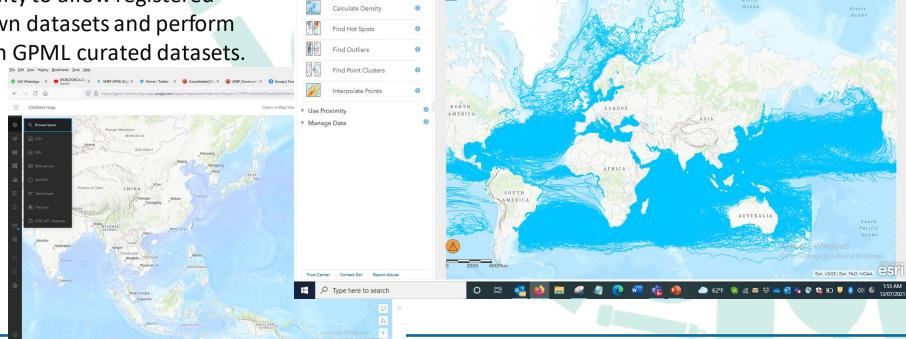


Continuous data capturing and curation through simple online forms.



Phase 2 Release: Data Hub Component (Geospatial & Data Catalog)

- Advanced geospatial analytics (ArcGIS Hub Premium).
- Open access to GPML big datasets provisioned by data provider and centre of excellence partners (thematic and geographic).
- Online community facility to allow registered stakeholders upload own datasets and perform integrated analysis with GPML curated datasets.



Home V FSU Global Ocean Litter Trajectory 2010 01 L

Share ♣ Print ▼ | ♦ Directions ➡ Measure ⚠ Bookmarks Find address or place



What's coming next

Stakeholders' coordination

September 2021:

Phase 2 Release: Data Hub Component (Geospatial and Data Catalog)

Ongoing:

User Consultation Sessions

- https://digital.gpmarinelitter.org/ (GPML Digital Platform)
- https://www.gpmarinelitter.org/ (GPML main website)
- unep-gpmarinelitter@un.org (email)



Thank you





Heidi Savelli, UNEP Programme Management Officer Saiful Ridwan, UNEP Chief Enterprise Solutions Section

Unep-gpmarinelitter@un.org

United Nations Avenue, Gigiri PO Box 30552 – 00100 GPO Nairobi, Kenya www.gpmarinelitter.org