





Mediterranean Action Plan Barcelona Convention

> 9 August 2021 Original: English

8th Meeting of the Ecosystem Approach Coordination Group

Videoconference, 9 September 2021

Agenda Item 6: Technical Guiding Elements on IMAP Implementation: Assessment Criteria and Scales, Thresholds, Baseline Values

Updated Baseline Values and Proposal for Threshold Values for IMAP Common Indicator 22

For environmental and economic reasons, this document is printed in a limited number. Delegates are kindly requested to bring their copies to meetings and not to request additional copies.

Note by the Secretariat

In 2016, the 19th Meeting of the Contracting Parties adopted the marine litter Baseline Values (Decision IG.22/10). The 2016 Baseline Values were established for IMAP Common Indicator 22 (i.e. beach macro-litter), Common Indicator 23 (i.e. seafloor macro-litter, and floating micro- and macro-litter), and Candidate Indicator 24 (i.e. affected (%) sea turtles and ingested (gr) marine litter). The 2016 Baseline Values were complimented with marine litter environmental reduction targets (Decision IG.22/10) including a reduction target of 20% for beach marine litter by 2024, and significant and measurable decrease of other marine litter types.

With the view to further updating the marine litter assessment criteria and related baseline values; and taking into consideration the work undertaken in this field, and in line with UNEP/MAP Programmes of Work (PoW) for the biennia 2018-2019 and 2020-2021; MED POL was assigned the task for proposing updated Baseline Values (BV), and recommending Threshold Values (TV) for IMAP Ecological Objective 10 (Marine Litter) and its Common Indicator 22 (CI22). Those values were initially presented for review during the Regional Meeting on Pilot Projects and Assessment Tools for Marine Litter (Athens, Greece, 19-20 November 2019 - UNEP/MED WG.476/3) and to the Integrated Meetings of the Ecosystem Approach Correspondence Groups on IMAP Implementation (Videoconference, 1-3 December 2020 – UNEP/MED WG.482/23).

Based on the comments received during the Integrated CorMon Meeting (Dec. 2020) and the relevant conclusions and recommendations, MED POL prepared an advanced version of the working document (i.e. UNEP/MED WG.482/23/Rev.1) with updated datasets from Italy. This version was further submitted to the participants of the Integrated CorMon Meeting requesting for their non-objection on the suggested changes during a period of two weeks. Further to received inputs, MED POL prepared its updated version (i.e. UNEP/MED WG.509/11) which was presented, reviewed and approved during the resumed session of the MED POL Focal Points Meeting on 9 July 2021. The MED POL Focal Point Meeting recommended its submission to EcAp CG meeting for its consideration and pending their approval, the Table with the proposed Updated Baseline Values and Establishment of Threshold Values for Marine Litter CI 22 may also be presented to the MAP Focal Points meeting as part of the proposed Decision on the Marine Litter Regional Plan for COP 22 consideration.

Table of Contents

1.	Objec	ctive	1
2.		eptual Approach, Definition and Estimation of Marine Litter Baseline and Testimation of Marine Litter Baseline and T	
2	2.1	Baseline Values	1
2	2.2	Threshold Values	2
3.	Data	Sets and Data Management	2
4.		odological Approach to determine Baseline and Threshold Values on Marin onal and Sub-Regional Levels in the Mediterranean	
	4.1	IMAP Candidate Indicator 22: Beach Marine Litter	3
5.	Deter	mination of Baseline and Threshold Values	4
	5.1	IMAP Candidate Indicator 22: Beach Marine Litter	4
6		osal for Updated Baseline Values and Establishment of Threshold Values for	
An	nex I:	List of References	

Annex I:	List of References
Annex II:	Guidance elements, to further strengthen data submission and corresponding data flow for marine litter, for the determination of baseline and threshold values
Annex III:	Top-X vs. TOP-10 marine litter items per different Country contributing with the data to the current exercise for updating the Baseline Values and proposing Threshold Values for Beach Marine Litter.
Annex IV:	Relative and Cumulative Frequency for the Full UNEP/MAP List for Beach Marine Litter Items

List of Abbreviations / Acronyms

AD	Adriatic Sea
CI	Common Indicator
СМ	Central Mediterranean
DD	Data Dictionaries
DS	Data Standards
EM	Eastern Mediterranean
EU	European Union
IMAP	Integrated Monitoring and Assessment Program of the Mediterranean Sea and Coast and Related Assessment Criteria
MED POL	Mediterranean Pollution Assessment and Control Programme
ML	Marine Litter
MSFD	Marine Strategy Framework Directive
TGML	Technical Group on Marine Litter
TV	Threshold Values
UN	United Nations
WM	Western Mediterranean

1. Objective

1. The objective of the present document is to elaborate/formulate/update marine litter assessment criteria at regional and sub-regional levels, taking into account recent developments on the national and regional levels concerning marine litter monitoring and assessment, and most importantly the outcomes of implementation of the Integrated Monitoring and Assessment Program of the Mediterranean Sea and Coast and Related Assessment Criteria (IMAP). This document includes a proposal for updated the Baseline Values (BV) for IMAP Common Indicator 22 (CI22) (beach macro-litter), to replace those agreed in 2016 (Decision IG.22/10 – Annex III), as well as to establish Threshold Values (TV) for IMAP CI22 underpinning comparable and compatibly assessment criteria at regional and sub-regional levels.

2. Conceptual Approach, Definition and Estimation of Marine Litter Baseline and Threshold Values

2.1 Baseline Values

2. After the adoption of the Regional Plan on Marine Litter Management in the Mediterranean in 2013 (Decision IG.21/7), UNEP/MAP adopted in 2016 the Marine Litter Baseline Values (Decision IG.22/10 – Annex II) against which the implementation of the Regional Plan programs of measures could be assessed. These baseline value would enable the establishment of Marine Litter Environment Reduction Targets (Decision IG.22/10), as well as assessing whether Good Environmental Status (GES) is met. They also provide guidance on the way forward for the effective marine litter management in the region.

3. <u>Definition of Baseline Values</u>: According to definition provided by the UNEP/MAP Informal Online Group on Marine in 2015¹, "A baseline is a description of environmental state at a specific point against which subsequent values of state are compared. It may refer to a specified level of an impact or a pressure and act as a reference against which limit can be set or trends for the assessment of GES. Baselines can be derived from reference conditions, initial assessment values, the present state or a potential/predicted issue."

4. The Joint Research Centre (JRC) of the European Commission (EC), introduced a similar definition: "A baseline value for marine litter refers to the information related to marine litter abundance that can be used as reference point in time in order to test the achievement of quantitative litter reduction goals (JRC, 2019)."

5. In the framework of the Ecosystem Approach (EcAp), UNEP/MAP adopted in 2016 a series of Baseline Values for marine litter based on a thorough analysis of existing marine litter data and information, taking into consideration the IMAP marine litter-related indicators 22, 23 and 24. This analysis was conducted by the UNEP/MAP Informal Online Group on Marine Litter in 2014-2015 and was considered and approved by the Meeting of the Integrated Monitoring Correspondence Group in 2015 (Athens, Greece, 30 March – 1 April 2015).

6. Baseline values will and can be used at different organizational levels for evaluating the compliance with reduction goals, and thus their setting is crucial in the entire process for reducing marine litter.

¹ UNEP/MED WG.411/Inf.10: First Report of the Informal Online Group on Marine Litter. Meeting of the Integrated Monitoring and Assessment Group (Athens, Greece, 30 March – 1 April 2015).

2.2 Threshold Values

7. <u>Definition of Threshold Values:</u> The New GES Decision (2017/848) of the European Commission (EC) provides a definition for the Threshold Values for marine litter: "*Threshold value means a value or range of values that allows for an assessment of the quality level achieved for a particular criterion, thereby contributing to the assessment of the extent to which good environmental status is being achieved.*"

8. For the determination of Threshold Values (TV), pristine or next to pristine areas/ environments should be considered. Due to the ubiquity of plastic in the marine environment worldwide, it is very difficult to define/find a pristine area, which for some experts does not even exists (Matiddi M. et Al., 2019).

9. The European Union (EU) Marine Strategy Framework Directive (MSFD) Technical Group on Marine Litter (TGML) proposes a threshold value, not based on evidence of ecological harm, which cannot be assessed in practice. Rather, it considers that there is some degree of freedom to establish a threshold value and an assessment method which shows a good level of ambition, is feasible (e.g. by selecting a low percentile value; percentile 1 and percentile 5), practical, and robust to apply (e.g. using the low percentile threshold value and the median assessment value). In that respect, a lower threshold value results in a lower residual risk of ecological harm (Willem van Loon et al. 2019).

10. For the determination of the baseline and threshold values in the Mediterranean, UNEP/MAP has embarked on the IMAP implementation, establishing and implementing national monitoring programmes for marine litter across the Mediterranean. Relevant data sets deriving from national monitoring programmes will be gradually available during the 2020-2021 biennium. These programmes are expected to support the process for achieving GES with quality controlled and quality assured data.

3. Data Sets and Data Management

11. Marine litter Baseline and Threshold Values are strongly linked and associated with data availability and data quality. Data should be acquired through harmonized monitoring methodologies in order to provide comparable data. This continues to be a challenge, though much progress has been made in the framework of IMAP, whereby data are streamlined through the development of relevant information standards (i.e. Data Standards (DS) and Data Dictionaries (DD)) for the pollution and marine litter indicators, as well as the finalization of the IMAP InfoSystem.

12. Quantitative data necessary to assess abundance, trends and distribution of marine litter are required in order to put in place and implement targeted and effective prevention and reduction measures for marine litter in the Mediterranean. While monitoring of marine litter has been ongoing for several years, it is not yet possible to get a comprehensive overview and thus to analyze the abundance of marine litter; distribution; categories; and trends in different spatial scales from local areas throughout the Mediterranean Sea. In that regard, there is still a need to further harmonize data collection methods, protocols and their analysis at all levels (e.g. categories, units, etc.).

13. The following information and data are required in order to establish marine litter baseline values:

- Ideally, data collected using the same, or a comparable, monitoring protocol;
- Data with sufficient spatial coverage;
- Data with sufficient temporal coverage;
- Data with sufficient "fit-for-purpose" quality;
- Agreement on a procedure for data clean-up; and
- Agreement on a baseline calculation method.

14. Moreover, it is crucial to agree on several variables related to data management and treatment (JRC, 2019), which include the following:

- The time period from which data is used for the calculation of baselines;
- The temporal aggregation of data;
- The spatial aggregation of data; and
- The mathematical procedure used for baseline calculation.

15. Guidance elements, to further strengthen data submission via corresponding data flows, as well as how these can be used for the determination of baseline and threshold values for marine litter are provided under Annex I to the present document.

4. Methodological Approach to determine Baseline and Threshold Values on Marine Litter at Regional and Sub-Regional Levels in the Mediterranean

16. For the definition of baseline and threshold values for each common IMAP marine litter indicator (i.e. beaches, sea bottom and water column), the data used correspond to data collected from Contracting Parties to the Barcelona Convention between 2016 and 2018 deriving from monitoring programmes, projects and initiatives, after taking into consideration the comparability of the submitted data sets. The selection of the 2016-2018 period is due to the availability of full years data in a significant number of countries compared to previous years in which data availability was rather limited.

17. Considering all available information from Contracting Parties, all steps have been undertaken in close collaboration with, scientific community and other sources from the literature. The discussion and set-up of baseline values has also taken into consideration the ongoing discussions on marine litter monitoring, top-litter item identification and establishment of threshold values (i.e. JRC, 2019).

4.1 IMAP Candidate Indicator 22: Beach Marine Litter

18. For IMAP Common Indicator 22 (beach marine litter), thirteen (13) Countries have contributed with data for the present exercise. The set of data resulting from different surveys and initiatives were based on protocols with several differences. Therefore, the datasets were homogenized towards ensuring comparability, before performing the statistical analysis. Under the present exercise, it is presumed that data provided by the respective Focal Points have undergone thorough quality checks and do not contain erroneous data.

19. All the surveys have been collected in a database in accordance with the templates proposed by UNEP/MAP in accordance with monitoring programs on marine litter in the Mediterranean (UNEP/MAP, 2017). The extreme values that have been observed (outliers) were retained in the datasets and were checked and verified case by case. The number of surveys conducted in each country and the year when it was undertaken for beach marine litter (IMAP CI22) are presented in Table 1.

Sub- regions ²	Country	Surveys	Years	Sources
regions	Algeria	111	2018	SWIM H2020 Support Mechanism
	France	88	2016, 2017, 2018	MED POL Focal Point France
	Italy	162	2016, 2017, 2018	MEDPOL Focal Point Italy
WM	Malta	24	2017, 2018	MED POL Focal point Malta
	Morocco	16	2018	MED POL Focal point Morocco
	Spain	139	2016, 2017, 2018	MED POL Focal Point Spain
	Greece	3	2018	MED POL Focal Point Greece
СМ	Italy	66	2016, 2017, 2018	MED POL Focal Point Italy
	Libya	12	2018	MED POL Adopt-a-Beach Pilots in Libya
	Italy	132	2016, 2017, 2018	MED POL Focal Point Italy
	Slovenia	16	2017	MED POL Focal Point Slovenia
AD	Montenegro	4	2018	MED POL Adopt-a-Beach Pilots in
AD				Montenegro
	Albania	4	2018	MED POL Adopt-a-Beach Pilots in Albania
	Croatia	6	2017, 2018	MED POL Focal Point Croatia
FM	Cyprus	31	2016, 2018	EMODnet
EM	Israel	8	2017, 2018	MED POL Focal Point Israel

 Table 1: Number of surveys by country (beach litter)

5. Determination of Baseline and Threshold Values

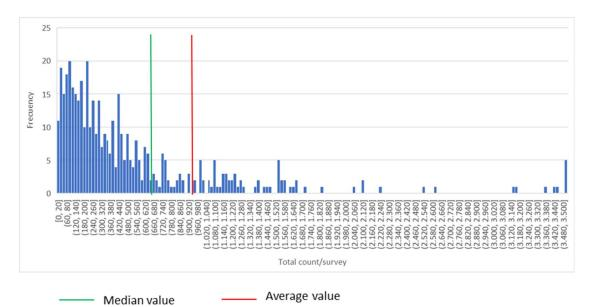
5.1 IMAP Candidate Indicator 22: Beach Marine Litter

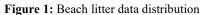
20. For each country and subregion, the basic statistical values have been calculated together with average and median values corresponding to the total amounts of marine litter found in each survey by year and then by country as illustrated in Table 4. The beach litter data distribution is shown in Fig. 1.

Country	Average	Standard Deviation	Median
Albania	757	375	681
Algeria	782	587	625
Croatia	936	928	768
Cyprus	339	409	218
France	893	1513	436
Greece	1502	1501	708
Israel	157	154	128
Italy	762	872	475
Libya	2206	1185	2002
Malta	204	237	127
Montenegro	1440	1372	968
Morocco	1744	1398	1327
Slovenia	374	273	328
Spain	306	367	167
Total average	924	832	659

Table 4: Descriptive statistics parameters by country

² Western Mediterranean (WM); Central Mediterranean (CM); Adriatic Sea (AS); Eastern Mediterranean (EM)





As can be seen, non-symmetrical distributions are predominant in the marine litter count 21. (Table 4 and Figure 1). Further examination of data presented in both Figure 5 and Table 2 indicate that the standard deviation is very high, even greater than the average for some countries, and at the level of the Mediterranean, it gives a very wide range of average values (i.e. Spain: average 306 items/100 m; standard deviation 367 items/100 m, Table 4). The graphic representation under Figure 1 shows that the data distribution for IMAP CI22 (beach marine litter) is very irregular; and thus, the median value is the most representative. In fact, the median value is considered a better measure of the central location of a value than the average value in the case of a non-symmetric distribution (Baggelaar, Paul K. and Van der Meulen Eit C.J., 2014; Willem van Loon et al., 2019). This is due to the reason that, the median value is not sensitive to extreme values (Willem van Loon et al. 2019). For example, the median beach litter abundance values of France (Table 4) are much more comparable with other countries' median abundance values than the average values. Extreme values may sometimes occur, e.g. due to a storm event or an accidental loss of litter at sea. For all countries, the use of the median value will make the assessment insensitive to these occasional extreme values (Willem van Loon et al. 2019).

22. The best spatial coverage is considered to be the combination of "Country" and "Sub-region" (i.e. Country-SubRegion) (JRC, 2019). The Top-X calculation was conducted for each consecutive year for the period 2016-2018 (i.e. 2016, 2017 and 2018), and for each Country-SubRegion (e.g. IT-AD, IT-CM, IT-WM, etc.).

23. The Mediterranean Top-X marine litter items list that contributed to the 80th percentile of the total recorded items for the period 2016-2018 for each Country-SubRegion are presented in Table 5 (Baggelaar, Paul K. and Van der Meulen Eit C.J., 2015). The Top-X and Top-10 marine litter lists per country can be found under Annex II to this document.

		UNEP Code	Item name	Relative Frequency. ⁴	Cumulative Frequency
		G76	Plastic/polystyrene pieces 2.5 cm > < 50 cm		
Mediterranean Top-10 Marine Litter				0,16504423	0,16504423
		G27	Cigarette butts and filters	0,12921627	0,2942605
		G21/G24	Plastic caps and lids (including rings from bottle caps/lids)	0,08743357	0,38169407
M		G95	Cotton bud sticks	0,05249481	0,43418888
-10		G7/G8	Drink bottles	0,04973091	0,48391979
Top	IS	G30/G31	Crisps packets/sweets wrappers/Lolly sticks	0,03998183	0,52390162
anean	Mediterranean Top-X (80%) Marine Litter Items	G124	Other plastic/polystyrene items (identifiable) including fragments	0,03299665	0,55689827
terr	Litt	G50	String and cord (diameter less than 1 cm)	0,02712216	0,58402043
ledi	ne]	G208a	Glass fragments >2.5cm	0,02302928	0,60704971
	Aari	G200	Bottles (including identifiable fragments)	0,02032637	0,62737608
	(%) N	G73	Foam sponge items (i.e. matrices, sponge, etc.)	0,01956879	0,64694487
	(80%	G34/G35	Cutlery, plates and trays / Straws and stirrers	0,01892997	0,66587484
	-X (G3	Shopping bags incl. pieces	0,0179509	0,68382574
	Top	G10	Food containers incl. fast food containers	0,01342144	0,69724718
	an '	G33	Cups and cup lids	0,01306833	0,71031551
	rane	G204	Construction material (brick, cement, pipes)	0,01288535	0,72320086
	liter	G152	Cigarette packets	0,01184849	0,73504935
	Med	G67	Sheets, industrial packaging, plastic sheeting excluding agriculture and greenhouse sheeting	0,01109412	0,74614347
		G4	Small plastic bags, e.g. freezer bags incl. pieces	0,01085015	0,75699362
		G175	Cans (beverage)	0,01072495	0,76771857
		G54	Nets and pieces of net > 50 cm	0,01030122	0,77801979
		G158	Other paper items (including non-recognizable fragments)	0,01023381	0,7882536
		G145	Other textiles (including pieces of cloths, rags, etc.)	0,01013108	0,79838468

Table 5: Relative and cumulative frequency of marine litter in the Mediterranean (Top 10 and Top X)³

24. The Mediterranean Top-X list includes 23 items (from G76 to G145) and represents approximately 80% of the information collected, while the Top-10 list only represents 63% of the information (Table 5).

25. The parameter used in the analysis (median) was defined and a weighing factor was applied. The weighing factor has been calculated as the percentage of the length of the coast corresponding to each country within its subregion and within the entire Mediterranean coast (JRC, 2019) (Table 6).

26. Accordingly, it was found that the data provided by the Contracting Parties represent 60% of the total length of the Mediterranean coastline. The analysis must take into account a weighting factor based on the length of coast of each country in each subregion, and of each subregion in the total Mediterranean coast to increase spatial representativeness. This approach significantly increased the data representativeness as illustrated in Table 6.

³ The Relative and cumulative frequency for the full UNEP/MAP list for beach marine litter items is presented under Annex III.

⁴ Objects with relative frequencies <0.01 are excluded from the Top X (Baggelaar, Paul K. and Van der Meulen Eit C.J., 2015).

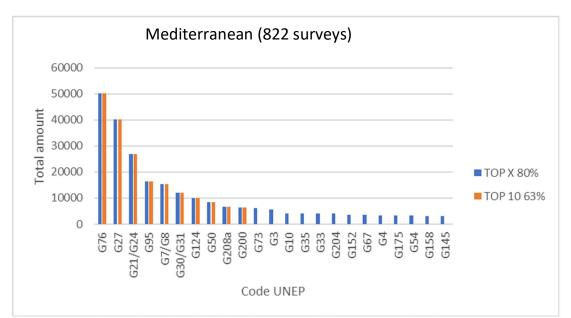


Figure 2: Top-X vs. TOP-10 marine litter items per Mediterranean (Table 6)

Mediterranean	% Coast	Country Code	% subregion coast
Sub-region	Length		length
		DZ	14
		ES	27
		FR	15
WM	29	IT	20
		MA	5
		MT	2
		TN	17
		AL	2
СМ	12	GR	42
CIVI		IT	15
		LY	43
		AL	4
	34	BA	0,4
AD		HR	44
AD		SI	0,6
		IT	50
		ME	1
		CY	7
		EG	11
EM	25	GR	30
	2.5	IL	2
		LB	3
		TR	47

Table 6: Percentage of the Mediterranean coast by country (World Resources Institute, 2016)

27. This methodology was applied to 100% of the data obtained to determine the baseline that will be compared to the values previously proposed (UNEP/MAP, 2016). Further to the above analysis, the baseline values for beach marine litter were calculated as depicted in Table 7:

	Median (item/100m)	
Mediterranean	100% data set	
Sub-regions		
WM	384	
СМ	338	
AD	547	
EM	205	
Mediterranean Sea AVERAGE	369	

Table 7: Median by sub-region and Mediterranean

28. Hence, for IMAP Common Indicator 22 (beach marine litter), the proposed, updated Baseline Value for the Mediterranean is 369 item/100 m (Table 8). The beach litter baseline proposed by 19th Ordinary Meeting of the Contracting Parties to the Convention for the Protection of the Marine Environment and the Coastal Region of the Mediterranean and its Protocols (Athens, Greece, 9-12 February 2016) was 450-1400 items/100 m.

29. To calculate the threshold value, it was proceeded with the estimation of the 15th percentile of the baseline results (Willem van Loon, David Fleet and Georg Hanke, 2019). Against which to compare the state of beach marine litter in the Mediterranean, following the marine litter descriptor aim.

30. In order to give each sub-region an equal contribution, it is proposed to give each an equal weight while calculating the corresponding threshold value/s in accordance with the 15th percentile as shown in Table 8. This method will prevent data of one or more countries with many surveys or with extremely high or low total abundance values from dominating the threshold value (Van Loon et al, 2019).

31. As can be inferred from Table 8 (Q15), for IMAP Common Indicator 22 (beach marine litter), the proposed Threshold Value is 130^5 items/100 m.

⁵ The proposal of a Threshold Value is a strategic decision. The value 130 items/100m corresponds to the average value for the Mediterranean.

Sub regions	Q15 (items/100m)
	100% data set
WM	87
СМ	135
AD	225
EM	73
Total average	130

32. In order to reach achieve GES, a reduction percentage should be applied in order to give overall information about the reduction level that should be applied on the baseline value in order to comply with the proposed/calculated Threshold Value. The reduction percentage is calculated as per Van Loon et al. (2019) as follows:

Reduction Percentage = $((median - TV) / median) \times 100$

33. Accordingly, it is found that the reduction percentage between the proposed Baseline Values and the proposed Threshold Value for the Mediterranean is approximately 65%

6 Proposal for Updated Baseline Values and Establishment of Threshold Values for Marine Litter

34. Based on the datasets that were made available to UNEP/MAP and its MED POL Programme and the relevant analysis elaborated to the present document a proposal for updated Baseline Values and Threshold Values, at this stage can be considered only for IMAP Common Indicator 22 (beach macro-litter). Those proposals are presented hereunder under Table 12.

 Table 11: 2016 (Agreed) and 2019 (Proposed/Updated) Baseline Values; Proposed Threshold Values; and percentage reduction in baseline values to achieve GES.

IMAP	Categories of	BV-2016	Proposed	Proposed
Indicators	Marine Litter		BV-2021	TV-2021
CI22	Beach Marine Litter	450-1400 items/100m	369 items/100m	130 items/100m

 Table 8: Percentile calculation

Annex I

List of References

Annex I: List of References

- Baggelaar, Paul K. and Van der Meulen Eit C.J. "Evaluation and fine-tuning of a procedure for statistical analysis of beach litter data" (2014).
- Baggelaar, Paul K. and Van der Meulen Eit C.J., "Litter Analyst 2.0, User Manual". OSPAR Comision (2015).
- Cheshire, A.C., Adler, E., Barbière, J., Cohen, Y., Evans, S., Jarayabhand, S., Jeftic, L., Jung, R.T., Kinsey, S., Kusui, E.T., Lavine, I., Manyara, P., Oosterbaan, L., Pereira, M.A., Sheavly, S., Tkalin, A., Varadarajan, S., Wenneker, B., Westphalen, G. (2009). UNEP/IOC Guidelines on Survey and Monitoring of Marine Litter. UNEP Regional Seas Reports and Studies, No. 186; IOC Technical Series No. 83: xii + 120 pp.
- Ioakeimidis, C., Galgani, F., and Papatheodorou, G. "Occurrence of Marine Litter in the Marine Environment: A World Panorama of Floating and Seafloor Plastics". Springer International Publishing AG 2017.
- JRC within the MSFD Technical Group on Marine Litter in close collaboration with EU Member States. "Marine Beach Litter Baselines. Scenario analysis of a pan-European 2012-2016 beach litter dataset". Luxembourg: Publications Office of the European Union, 2019.
- Marcus Schulz a, Dennis J.J. Walvoort b, Jon Barry c, David M. Fleet d, Willem M.G.M. Van Loon. "Baseline and power analyses for the assessment of beach litter reductions in the European OSPAR region". Environmental Pollution 248. Pp 555-564. (2019)
- Matiddi, M., deLucia, G.A., Silvestri, C., Darmon, G., Tomás, J., Pham, C.K., Camedda, A., Vandeperre, F., Claro, F., Kaska, Y., Kaberi, H., Revuelta, O., Piermarini, R., Daffina, R., Pisapia, M., Genta, D., Sözbilen, D., Bradai, M.N., Rodríguez, Y., Gambaiani, D., Tsangaris, C., Chaieb, O., Moussier, J., Loza, A.L., Miaud, C., , I.c. "Data Collection on Marine Litter Ingestion in Sea Turtles and Thresholds for Good Environmental Status". J. Vis. Exp. (147), e59466, doi:10.3791/59466 (2019).
- Public enterprise for coastal zone management of Montenegro. "Adopt a Beach, FINAL PROGRESS REPORT" (2019).
- R Core Team (2018). R: A language and environment for statistical computing. R Foundation for Statistical Computing, Vienna, Austria. URL https://www.R-project.org/.
- UNEP. "Integrated Monitoring and Assessment Guidance". 19th Ordinary Meeting of the Contracting Parties to the Convention for the Protection of the Marine Environment and the Coastal Region of the Mediterranean and its Protocols. Athens, Greece, 9-12 February 2016.
- UNEP. "Meeting of the Ecosystem Approach Correspondence Group on Pollution Monitoring". Podgorica, Montenegro, 2-3 April 2019.
- Urban Research Institute (Albania) "Marine Litter Management, Adopt a Beach, 2019 Final Report". (2019)
- Van Loon, W., Fleet, D., Hanke, G., Werner, S., Barry, J., Eriksson J., Gräwe, D., Kinsey, S., Schulz, M., Vlachogianni, Th., Press, M. and Blidberg, E. "Proposal towards a SMART Threshold Value for Beach Litter". MLWG UE 2019 (Draf).

Annex II

Guidance elements, to further strengthen data submission and corresponding data flow for marine litter for the determination of baseline and threshold values

Annex II: Guidance elements, to further strengthen data submission and corresponding data flow for marine litter, for the determination of baseline and threshold values

1 Field guides and litter identification tools are important elements which ensure sampling consistency throughout the region. Guides should be developed in local languages and address cultural aspects.

2 Under UNEP/MAP IMAP framework, the most comprehensive document for data collection is provided through the "Integrated Monitoring and Assessment Guidance" (UNEP, 2016) where the sampling and data collection methodologies are detailed for different environments under study. The aforementioned document addresses the following survey categories:

- A. Beach litter surveys.
- B. Benthic litter surveys, which include:
 - a. Observations made by divers, submersibles or camera tows.
 - b. Collection of litter via benthic trawls.
- C. Floating litter surveys, which include:
 - a. Observations made from ship or aerial based platforms.
 - b. Collection of litter via surface trawls.

3 During the 2019 Meetings of the MED POL Focal Points (Istanbul, Turkey, 29-31 May 2019), and 7th EcAp Coordination Group (Athens, Greece, 9 September 2019), Data Standards (DS) and Data Dictionaries (DD) for marine litter IMAP Common Indicators were agreed based on the work of CorMon on Marine Litter (Podgorica, Montenegro, 4-5 April 2019), including a detailed list of parameters and relevant elements that should be recorded during the monitoring surveys. Based on these parameters, single forms in excel format were recommended for reporting of marine litter data in different environments (e.g. beach, seafloor, floating, etc.). The forms are to include relevant information for subsequent data analysis (e.g. country, sub-region, location, survey date, etc.). The following steps are recommended for the submission and analysis of relevant data for marine litter items in a coherent and coordinated manner:

4 Step 1: Development of Datasets

5 Contracting Parties' Focal Points should send a file in excel format annually with data corresponding to each survey category.

6 The file name should have the following labeling:

Sub-regionCode_CountryCode_Year (yyyy)

7 Step 2: Statistical analysis (beach macrolitter, seafloor macrolitter and floating macrolitter)

8 The collected marine litter data and relevant excel sheets are subsequently developed in R-Language6 with which data files are read and analyzed. Accordingly, a final report is generated.

9 For the exercise elaborated under the present document, the 2016-2018 datasets were consolidated in R-Language in ".csv" format under schematic representation shown in Figure 1:

⁶ Statistical programme

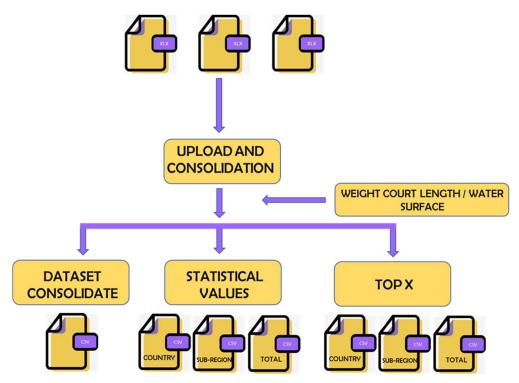


Figure 1: Schematic representation of the methodological approach for the collection of the available datasets and the statistical treatment of the data.

- 10 Step 3: Calculation of Baseline and Threshold Values
 - A. Baseline Values: The schematic representation of the methodological approach for the calculation of baseline values based on median approach are depicted in Figure 2.

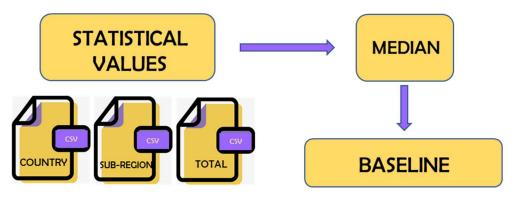


Figure 2: Schematic representation of the methodological approach for the calculation of baseline values.

B. Threshold Values: There is some freedom to establish a threshold value and an assessment method which shows a good level of ambition and is considered feasible and realistic. Here we show one possibilities based on the 15Q) (Figure 3).

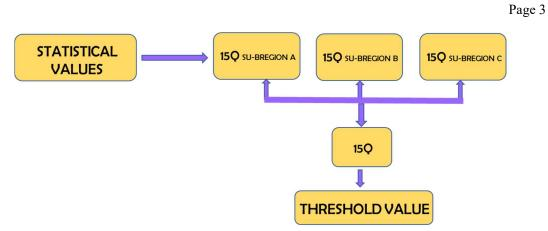
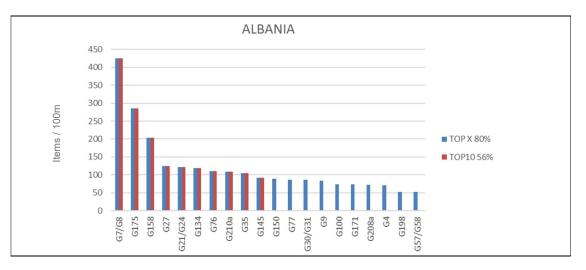


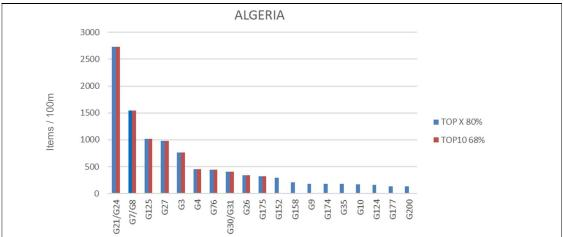
Figure 3: Schematic representation of the methodological approach for the calculation of threshold values.

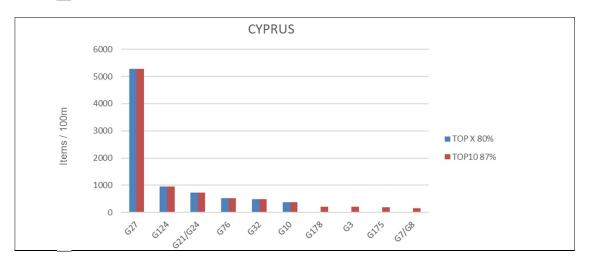
Annex III

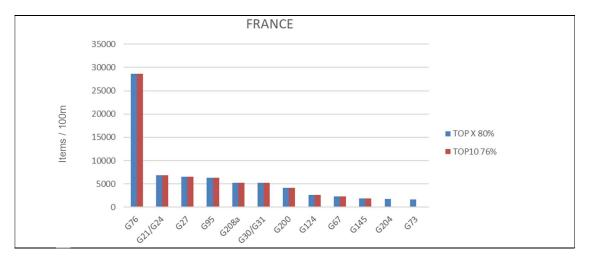
Top-X vs. TOP-10 marine litter items per different Country contributing with the data to the current exercise for updating the Baseline Values and proposing Threshold Values for Beach Marine Litter

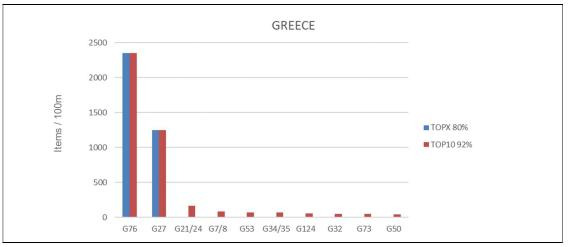
Annex III: Top-X vs. TOP-10 marine litter items per different Country contributing with the data to the current exercise for updating the Baseline Values and proposing Threshold Values for Beach Marine Litter.

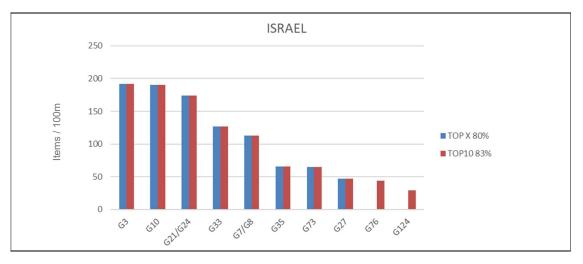


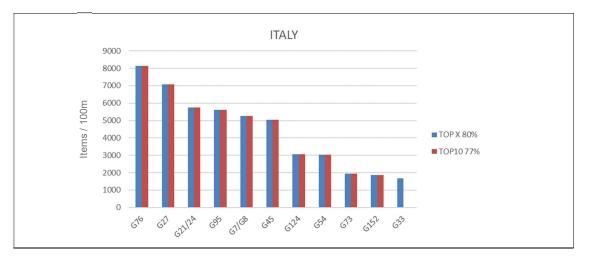


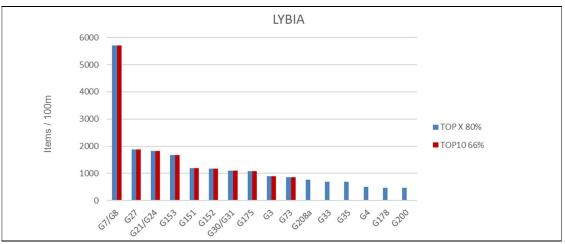


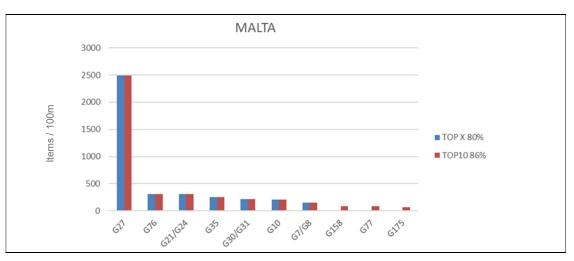


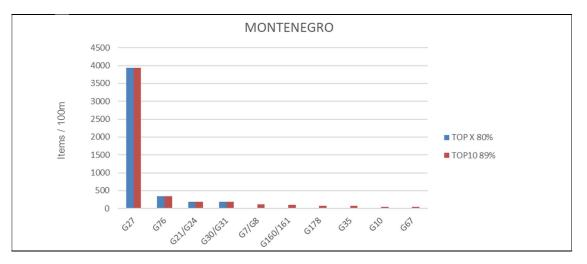


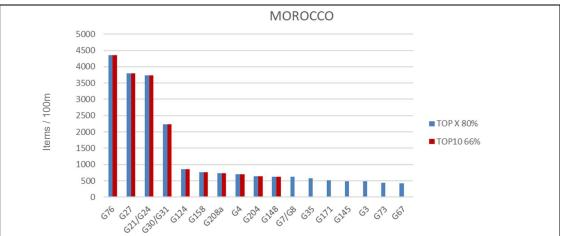


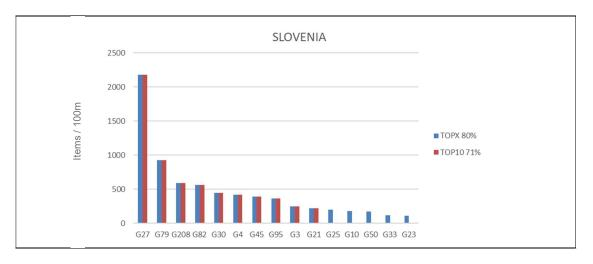


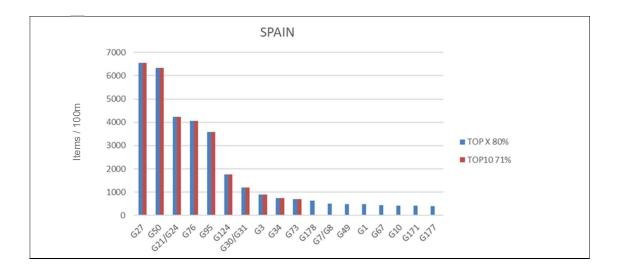












Annex IV

Relative and Cumulative Frequency for the Full UNEP/MAP List for Beach Marine Litter Items

		UNEP Code	Item name	Relative Frequency.	Cumulative Frequency
5		G76	Plastic/polystyrene pieces 2.5 cm > < 50 cm	0,16504423	0,16504423
itte		G27	Cigarette butts and filters	0,12921627	0,2942605
Mediterranean Top-10 Marine Litter		G21/G24	Plastic caps and lids (including rings from bottle caps/lids)	0,08743357	0,38169407
M		G95	Cotton bud sticks	0,05249481	0,43418888
o-10		G7/G8	Drink bottles	0,04973091	0,48391979
Tol	JS	G30/G31	Crisps packets/sweets wrappers/Lolly sticks	0,03998183	0,52390162
anean	Mediterranean Top-X (80%) Marine Litter Items	G124	Other plastic/polystyrene items (identifiable) including fragments	0,03299665	0,55689827
iterr	Litt	G50	String and cord (diameter less than 1 cm)	0,02712216	0,58402043
1edi	ine	G208a	Glass fragments >2.5cm	0,02302928	0,60704971
2	Mari	G200	Bottles (including identifiable fragments)	0,02032637	0,62737608
	%) I	G73	Foam sponge items (i.e. matrices, sponge, etc.)	0,01956879	0,64694487
	(80	G34/G35	Cutlery, plates and trays / Straws and stirrers	0,01892997	0,66587484
	Ň	G3	Shopping bags incl. pieces	0,0179509	0,68382574
	Top	G10	Food containers incl. fast food containers	0,01342144	0,69724718
	can	G33	Cups and cup lids	0,01306833	0,71031551
	rane	G204	Construction material (brick, cement, pipes)	0,01288535	0,72320086
	liter	G152	Cigarette packets	0,01184849	0,73504935
	Med	G67	Sheets, industrial packaging, plastic sheeting excluding agriculture and greenhouse sheeting	0,01109412	0,74614347
		G4	Small plastic bags, e.g. freezer bags incl. pieces	0,01085015	0,75699362
		G175	Cans (beverage)	0,01072495	0,76771857
		G54	Nets and pieces of net > 50 cm	0,01030122	0,77801979
		G158	Other paper items (including non-recognizable fragments)	0,01023381	0,7882536
		G145	Other textiles (including pieces of cloths, rags, etc.)	0,01013108	0,79838468
		G26	Cigarette lighters	0,00905249	0,80743717
		G178	Bottle caps, lids & pull tabs	0,00897545	0,81641262
		G13	Other bottles, drums and containers	0,00709112	0,82350374
		G77	Plastic/polystyrene pieces > 50 cm	0,00704297	0,83054671
		G153	Cups, food trays, food wrappers, drink containers	0,00675406	0,83730077
		G171	Other wood < 50 cm	0,00615056	0,84345133
		G151	Cartons/Tetrapack (non-milk)	0,00594190	0,84939323
		G9	Cleaner bottles & containers	0,00591301	0,85530624
		G32	Toys and party poppers	0,00583276	0,861139
		G177	Foil wrappers, aluminium foil	0,00575571	0,86689471
		G125	Balloons, balloon ribbons, strings, plastic valves and balloon sticks	0,00531593	0,87221064
		G148	Cardboard (boxes & fragments)	0,00468675	0,87689739
		G49	Rope (diameter more than 1cm)	0,00462576	0,88152315
Γ		G100	Medical/Pharmaceuticals containers/tubes	0,00446204	0,88598519
		G70	Shotgun cartridges	0,00432722	0,89031241
		G45	Mesh bags (e.g. mussels nets, net sacks, oyster nets including pieces and plastic stoppers from mussel lines	0,00406720	0,89437961

Annex IV: Relative and Cumulative Frequency for the Full UNEP/MAP List for Beach Marine Litter Items

G134	Other rubber pieces	0,00397411	0,89835372
G198	Other metal pieces < 50 cm	0,00394201	0,90229573
G53	Nets and pieces of net < 50 cm	0,00384249	0,90613822
G11	Beach use related cosmetic bottles and containers, e.g. Sun blocks	0,00370125	0,90983947
G137	Clothing / rags (clothing, hats, towels)	0,00368841	0,91352788
G66	Strapping bands	0,00360816	0,91713604
G71	Shoes and sandals made of artificial polymeric material	0,00327751	0,92041355
G59	Fishing line/(tangled and not tangled)	0,00288267	0,92329622
G96	Sanitary towels/panty liners/backing strips	0,00287946	0,92617568
G5	The part that remains from rip-off plastic bags	0,00279279	0,92896847
G28	Pens and pen lids	0,00269970	0,93166817
G208b	Ceramic fragments >2.5cm	0,00263549	0,93430366
G159	Corks	0,00261302	0,93691668
G160/G161	Pallets / Processed timber	0,00262586	0,93954254
G176	Cans (food)	0,00246536	0,9420079
G199	Other metal pieces > 50 cm	0,00244931	0,94445721
Gl	4/6-pack yokes, six-pack rings	0,00237869	0,9468359
G150	Cartons/Tetrapack Milk	0,00215719	0,94899309
G191	Wire, wire mesh, barbed wire	0,00212830	0,95112139
G210a	Other glass items	0,00209299	0,95321438
G172	Other wood > 50 cm	0,00200310	0,95521748
G98	Diapers/nappies	0,00199668	0,95721416
G174	Aerosol/Spray cans industry	0,00193809	0,95915225
G133	Condoms (incl. packaging)	0,00190359	0,96105584
G128	Tyres and belts	0,00184581	0,96290165
G144	Tampons and tampon applicators	0,00183297	0,96473462
G68	Fibre glass items and fragments	0,00182655	0,96656117
G60	Light sticks (tubes with fluid) incl. Packaging	0,00182334	0,96838451
G165	Ice-cream sticks, chip forks, chopsticks, toothpicks	0,00178161	0,97016612
G56	Tangled nets/cord	0,00173988	0,971906
G147	Paper bags	0,00156974	0,97347574
G99	Syringes/needles	0,00149912	0,97497486
G138	Shoes and sandals (e.g. Leather, cloth)	0,00148307	0,97645793
G57/G58	Fish boxes	0,00131293	0,97777086
G202	Light bulbs	0,00121663	0,97898749
G18	Crates and containers / baskets (excluding fish boxes)	0,00120700	0,98019449
G211	Other medical items (swabs, bandaging, adhesive plaster etc.)	0,00119095	0,98138544
G37	Mesh bags (e.g. vegetables, fruits and other products) excluding aquaculture mesh bags	0,00105933	0,98244477
G154	Newspapers & magazines	0,00098229	0,98342706
G141	Carpet & Furnishing	0,00089883	0,98432589
G44	Octopus pots	0,00087957	0,98520546
G19	Vehicle parts (made of artificial polymer or fiber glass	0,00083142	0,98603688
G91	Biomass holder from sewage treatment plants and aquaculture	0,00082179	0,98685867
G14	Engine oil bottles & containers <50 cm	0,00079932	0,98765799

UNEP/MED WG.514/7 Annex IV Page 3

G16	Jerry cans (square plastic containers with handle)	0,00079932	0,98845731
G166	Paint brushes	0,00078327	0,98924058
G62/G63	Buoys (e.g. marking fishing gear, shipping routes, mooring boats etc.)	0,00078327	0,99002385
G65	Buckets	0,00069980	0,99072365
	Other sanitary waste	0,00066128	0,99138493
G29	Combs/hair brushes/sunglasses	0,00063239	0,99201732
G17	Injection gun containers (including nozzles)	0,00061955	0,99263687
G186	Industrial scrap	0,00060671	0,99324358
G97	Toilet fresheners	0,00058103	0,99382461
G101	Dog faeces bag	0,00049115	0,99431576
G162	Crates and containers / baskets (not fish boxes)	0,00045583	0,99477159
G43	Tags (fishing and industry)	0,00038521	0,9951568
G15	Engine oil bottles & containers >50 cm	0,00037558	0,99553238
G40	Gloves (washing up)	0,00036916	0,99590154
G23	Plastic caps and lids (including rings from bottle caps/lids)	0,00033706	0,9962386
G187	Drums and barrels (e.g. oil, chemicals)	0,00033385	0,99657245
G36	Heavy duty sacks (e.g. fertilizer or animal feed sacks	0,00031780	0,99689025
G182	Fishing related (weights, sinkers, lures, hooks)	0,00030175	0,997192
G47	Plastic sheeting from mussel culture (Tahitians)	0,00028891	0,99748091
G41	Gloves (industrial/professional rubber gloves)	0,00027286	0,99775377
G210b	Other ceramic/pottery items	0,00027286	0,99802663
G69	Hard hats/Helmets	0,00026965	0,99829628
G140	Sacking (hessian)	0,00022792	0,99852420
G164	Fish boxes	0,00019582	0,99872002
G42	Crab/lobster pots and tops	0,00019582	0,99891584
G127	Rubber boots	0,00018619	0,99910203
G180	Appliances (refrigerators, washers, etc.)	0,00018298	0,99928501
G190	Paint tins	0,00015730	0,99944231
G46	Oyster trays (round from oyster cultures)	0,00011235	0,99967985
G213	Paraffin/Wax	0,00010112	0,99978097
G179	Disposable BBQ's	9,63E-05	0,99987727
G207	Octopus pots	4,82E-05	0,99992547
G184	Lobster/crab pots	3,85E-05	0,99996397
G163	Crab/lobster pots	3,60E-05	1