

Thematic Focus: Ecosystem Management and Resource Efficiency

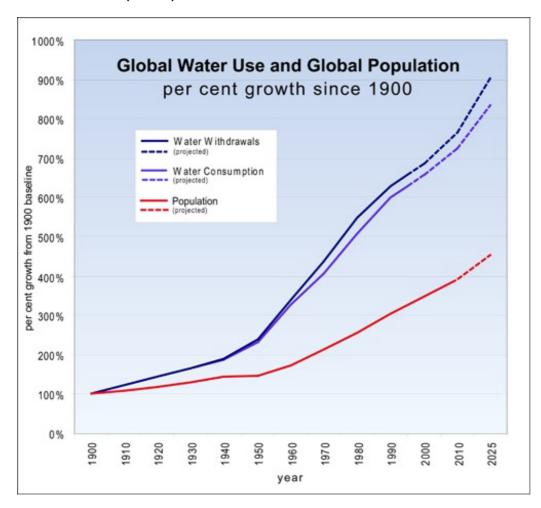
A Glass Half Empty: Regions at Risk Due to Groundwater Depletion

Why is this issue important?

The tiny fraction of freshwater not bound up in ice sheets and glaciers comprises only a very small fraction of total global water volume (about 0.79 %) (1). Global use of that freshwater, however, has been growing at roughly twice the rate of global population for the past century (2,3) (Figure 1). Even so, this volume of unfrozen freshwater is still more than adequate to meet all human needs. However, this essential resource, which is mostly stored as groundwater, is distributed quite unevenly around the globe. Furthermore, physical and economic constraints make it impractical in most cases to move great volumes of water from areas of surplus to areas of need (4). Therefore regional scarcity has become a serious and growing problem, as rapidly growing populations in many areas rely on regional water supplies which are being depleted, degraded, and divided among more and more users (4). Alarmingly, aquifers in some of the world's major agricultural regions, including China, India and the United States — all of them crucial to the food security of 100s of millions of people — are being exploited unsustainably.



Mechanized pumping of groundwater makes it possible to improve crop production in many arid and semi-arid areas of the world but has also led to serious overexploitation of aquifers in many cases. Photo: P. Casier (CGIAR)/Flickr



Full Size Image

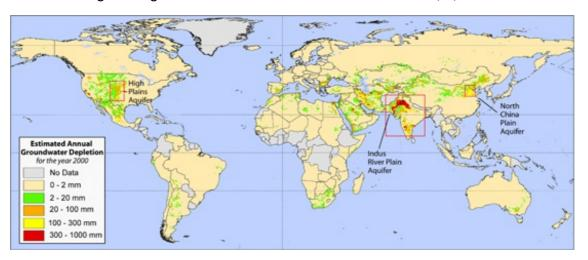
Figure 1: The rate of growth in freshwater withdrawal and consumption has been even more rapid than global population growth. Sources: Shikomanov 1999, US Census Bureau 2011

Growing Global Reliance on Groundwater

Intensive use of groundwater is a relatively recent phenomenon beginning in industrialized countries in the 1950s and reaching much of the developing world between 1970 and 1990 (5). The development of cheaper drilling and pumping techniques has helped to make it an increasingly popular alternative to surface water for meeting the growing global demand (5). Groundwater is generally of higher quality than surface water (5,6) and it is much less subject to seasonal or interannual variation making it more reliable than surface water sources. In contrast to large surface water development such as dams and reservoirs, groundwater infrastructure and development can be done in phases, as needed, thus scaling investment to current demand (7). Many cities have turned to groundwater for domestic and drinking water supply as surface water sources have become contaminated (6). Almost half the global population now uses groundwater for their drinking water and an increasing proportion of agriculture relies on groundwater (8). Across North Africa and in the Arabian Peninsula, enormous reserves of non-renewable groundwater have enabled large irrigation projects in the middle of the Sahara and Arabian Deserts (9,10). In the Punjab of India and Pakistan — the heart of the 1970s' "Green Revolution" — groundwater, along with new crop varieties and improved inputs, has enabled enormous gains in agricultural productivity (11).

Problems caused by overexploitation

In spite of the many successes of groundwater development around the globe there are very serious problems as well. In general these problems are the result of abstracting water faster than it is replenished by rainfall and surface water flows (12). Even when abstraction does not exceed recharge, it can alter complex aquifer system dynamics, decreasing spring and stream flow and degrading water quality (12). In addition to undermining the sustainability of continued human uses, depletion of many aquifer systems in arid and semi-arid areas has been linked to diminished capacity for support of ecosystem functions and to environmental damage (12,13). Such unsustainable overexploitation can generally be avoided with proper management incorporating understanding of the given resource and realistic use scenarios (12).



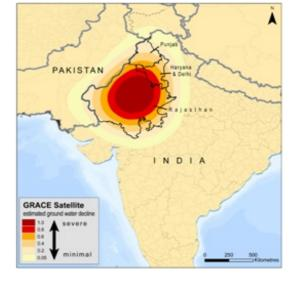
Full Size Image

Figure 2: By modeling groundwater abstraction and average groundwater recharge, Wada and others (2010) have estimated groundwater depletion for most of the globe. West Asia, the central United States, northwestern India and northeastern China are among the areas showing the most serious groundwater depletions. Source: Wada and others 2010

Groundwater overexploitation in many locations has already caused local or regional water tables to decline making continued water abstraction more difficult and expensive. Three of the most serious instances of overdraft occur in areas of intense irrigation in China, India and the central United States.

Several recent studies have identified the **Indus River plains aquifer**, underlying the India-Pakistan border, as having experienced some of the world's worst groundwater depletion (11,14,15,16,17). The Indian Ministry of Water Resources classified a large proportion of northwestern India as "overexploited," with significant declines in the water table already being measured (Figure 3) (17, 18). This finding is supported by satellite data showing changes in total water storage as inferred from gravity measurements, which estimated a decline of the water table (averaged across the states of Rajasthan, Punjab and Haryana and Delhi) at roughly one-third of a metre per year between 2002 and 2008 (Figure 4) (11). Some urban areas are reported to have experienced water table declines of up to 10 metres in a single year (19).





Full Size Image

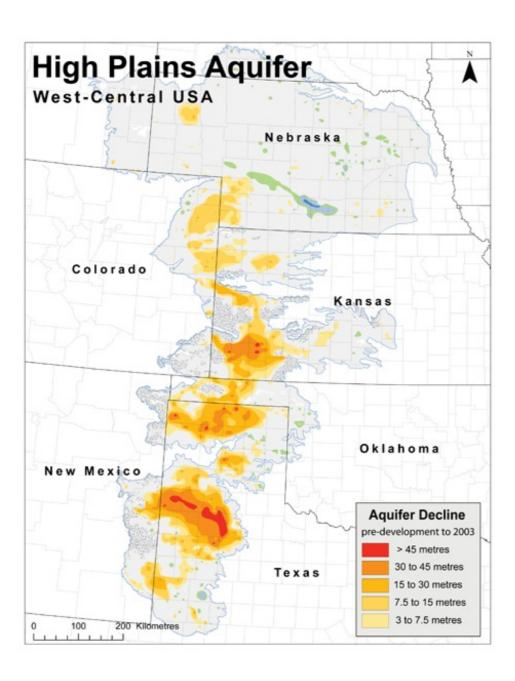
Figure 3: Indian government estimates show areas where groundwater is being overexploited (red hatching). The greatest concentration is in the states of Punjab, Rajasthan and Haryana and Delhi over the Indus Plains aquifer system. Sources: WHYMAP 2008, Ministry of Water Resources, India 2006; Redrawn: UNEP GRID Sioux Falls

Full Size Image

Figure 4: Rodel and others (2009) used the GRACE gravity sensing satellite to estimate the change in groundwater storage in northern India. They found the most severe depletion centered over the same three states that Indian Government data had also found to be depleting groundwater. Source: Rodel and others 2009; Redrawn: UNEP GRID Sioux Falls

Since the 1950s, population and area under irrigation have grown dramatically in all three states and the proportion of irrigation relying on groundwater has grown still faster (20). The unsustainable rate of abstraction is a serious threat to future agricultural productivity and domestic water supply for a population which is expected to reach 130 million people for these states by 2015 (11,21).

In the west-central United States, the **High Plains Aquifer** is heavily exploited for large-scale irrigation in one of the world's major agricultural regions (22). Irrigated agriculture here uses roughly 30 per cent of the total of all groundwater used for irrigation in the United States and accounts for 27 per cent of all irrigated land in the country (23). The growth in total area irrigated over the aquifer grew by over 650 per cent between 1949 and 1971, but had generally leveled off by 1980 (22). By 1980, average water levels had dropped by just under four metres and as of 2009 by over 4.2 metres across the entire aquifer relative to pre-development levels (24,25). The average aquifer level declined the most in Texas (25), with large parts of several counties experiencing declines of over 45 metres (Figure 5) (25). A 2010 study estimated that depletion of groundwater in the Texas Central High Plains area of the aquifer was ten times the rate of recharge (26). The drop in water levels began impacting the viability of agriculture regionally before 1980 (24).



Full Size Image

Figure 5: The High Plains Aquifer in the central United States has been heavily exploited for irrigation since the 1940s. Large parts of several counties in Texas have seen the water table decline by over 45 metres relative to pre-development levels. Source: McGuire 2004; Redrawn: UNEP GRID Sioux Falls

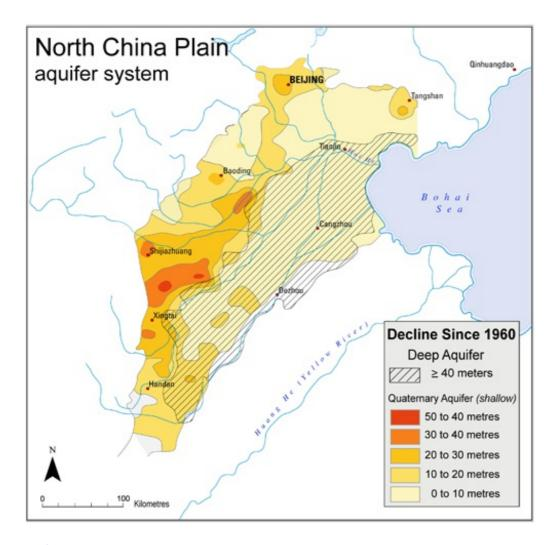


Full Size Image

Figure 6: The Landsat (Aug. 2010) image shows intense concentration of center pivot irrigation in Castro, Swisher, Lamb and Hale Counties of Texas coincides with some of the worst aquifer depletion on the High Plains Aquifer in the central United States.

The **North China Plain aquifer** system, another of the world's most overexploited groundwater resources, gets over 70 per cent of its total water supply from groundwater (27). Introduction of mechanized groundwater irrigation to this semi-arid region in the 1960s enabled dramatic increases in agricultural production (28). A part of that gain was the result of adopting a double-cropping system that grows wheat in winter and maize in summer, but also increases water demand during the dry winter months (29). Population has grown significantly over the past 25 years and the number of people living in the counties directly over the aquifer will be approaching 100 million by 2015 (21).

A significant proportion of the shallow aquifer has seen water levels drop by 20 metres since 1960 with some small areas experiencing declines of over 40 metres (Figure 7) (30). The deeper, semi-confined aquifer, which has very little recharge, has declined by more than 40 metres across much of its extent (30). The lowered water table is already increasing the cost of abstraction and threatens the viability of local agricultural production (30). In addition, the high rates of pumping create risk of salinization from coastal saltwater intrusion and from brackish water layers within the aquifer (30).



Full Size Image

Figure 7: Intensive irrigation over the North China Plain aquifer system has seriously lowered the water table in both the shallow quaternary aquifer and the semi-confined deep aquifer. The water table has dropped by over 40 metres in parts of the shallow aquifer and much of the deep aquifer since 1960. Source: Foster and Garduño 2004

Similar overexploitation is occurring in many Middle Eastern and North African countries with Yemen, Oman and Iran among the most often cited examples. Several of Iran's key aquifers have declined between 13 and 20 metres in recent decades (31). The rapidly growing populations in many parts of this mostly arid region rely heavily on irrigated agriculture, much of it using groundwater (32,33).

Salinization often occurs in coastal aquifers where overexploitation of groundwater can stimulate recharge from more saline waters within the groundwater system and seriously degrade water quality (34,12). Several areas in North Africa have experienced this type of seawater intrusion, including Tunisia, Libya and the Nile Delta (34).

Excessive withdrawal of water from some aquifers has led to significant land subsidence. This is of particular concern in urban areas where the damage can be substantial. A study in Mexico's Toluca Valley estimated areas of subsidence up to two metres between 1952 and 2009 (35). On the Southern Yangtze Delta in China, subsidence from over abstraction of as much as three metres has caused cracking of buildings and failure of buried pipelines (36).

Declining water tables can reduce stream flow, affect water quality in wetlands and lakes, dry up wetlands, diminish the capacity of rivers to dilute inflowing pollutants and change areas of groundwater discharge to areas of groundwater recharge (6,37). These changes can directly eliminate or degrade habitat and result in loss of biodiversity, and can indirectly cause repercussions throughout aquatic and terrestrial ecosystems (37).

The current state of understanding and management

In spite of a growing global reliance on groundwater, there are still large uncertainties about the volume, distribution, recharge and withdrawal of the planet's groundwater resources (8). Various estimates of total global groundwater storage disagree by more than an order of magnitude, (38,39). Historically, most global estimates of groundwater recharge have been built upon data collected at national and sub-national scales, which may be estimated by different methods and based upon differing definitions and which are often out of date (8,38,40). International efforts to improve compatibility and completeness of global groundwater data have made some progress in developing international standards for data collection (38). Recent estimates of global groundwater recharge have used sophisticated hydrological models which have the advantage of consistency across national boundaries but remain difficult to validate (15,40)

However, in many respects groundwater management is inherently local or regional, based around regional stocks and flows of water and regional demand and use practices. While groundwater resources have interactions at much broader scales, the aquifer scale is the most commonly used for management and study and captures most of the important flow information of recharge, use and discharge as is relevant to management decisions (41). Adequate data and a good working model of the flows in aquifer systems are essential for maintaining sustainable use and avoiding damage to long-term functions of the system (5,12,42). Even when good data and well-designed models are available, uncertainty can be considerable due to the complexity of groundwater systems and the difficulty in defining variables such as future rainfall, land use and surface flows (12). The uncertainty that already exists in global climate model (GCM) projections is compounded by downscaling to the scale of individual aquifer systems (43,44,45) making any projections regarding specific groundwater systems under climate change still more uncertain (45) and largely speculative. In spite of these limitations, better data, ongoing monitoring and improved modeling of aquifer systems are the basis upon which sustainable management of groundwater resources can be developed (46).

Even as hydrogeological understanding of many groundwater systems has improved and even when sustainable-use can be reasonably well defined, effective management of groundwater remains elusive (13,46). Groundwater is a common-pool resource where users see little personal motivation to limit use when they have no expectation that others would do the same; i.e. groundwater is subject to the concept of "the tragedy of the commons" (47).

Major Findings and implications

Groundwater overexploitation — defined as use that leads to ongoing water table drawdown, water quality degradation, increasing cost of abstraction or ecological damage (12) — has become a serious problem in many of the world's semi-arid and arid environments (15,46,48,50,54). The lowering of water tables increases the difficulty and cost of abstracting water and threatens the viability of irrigated agriculture and in turn the food security of these regions. Projected population growth, irrigation expansion and economic growth is expected to create increasing groundwater demand in the coming decades (15). Great uncertainty remains in the understanding of what impact future climate change could have on groundwater resources, particularly at the local and regional scale where most management considerations are addressed (44,45). However, the growing global reliance on groundwater makes it increasingly important that we better understand existing groundwater systems upon which a large proportion of the world's population is dependent, and that we manage this most fundamental of resources sustainably.

It is widely stated in the groundwater literature that there is a need for better data regarding existing groundwater resources — including their recharge, use and discharge rates — to support management of this increasingly important resource (5,40,46,48,49,50). New technologies such as the GRACE satellite may eventually provide some of this data as well. In addition, research regarding the behavior of aquifer recharge under changing land use, changing climate and changing surface water patterns will help improve groundwater management (43,51,52).

Reduced demand through regulation, economic incentives and improved technologies may lessen the pressure on overtaxed aquifers (50). There may also be gains through augmenting aquifer recharge with rainwater harvesting, managing surface water use to enhance recharge and engineered artificial recharge (50). To a limited extent, trade in "virtual water" or water embedded in products may alleviate water stress in some regions (53). In some settings, joint management of surface water and groundwater can help make the most of limited renewable water resources. One example of this type of strategy is to draw down aquifer levels during dry months, creating additional storage capacity for recharge during wet months (33). In some cases, wastewater can be deliberately infiltrated into groundwater. This both augments groundwater levels and provides at least partial filtration and treatment of wastewater (33). Agriculture is the largest user of groundwater, thus, increased efficiency through improved irrigation techniques such as drip and sprinkler systems, use of pipe transport rather than open furrows, mulching to mitigate water loss and water-efficient crop varieties has the potential to reduce water demand (33).



More efficient technologies, such as this drip irrigation of lettuce in Argentina, may help to reduce the pressure on groundwater demand. Photo: SuSanA Secretariat / Flickr

The groundwater literature makes some recommendations regarding the role institutional reforms might play in furthering sustainable use of groundwater. Among the recommendations is shifting the orientation of national water agencies from a "supply-development" perspective to a "resourcecustodian" perspective (5,33). It is also suggested that in some cases, collective action — in effect stakeholder management — can be a way to overcome the common pool resource challenge (54). Cooperative management of aquifers shared by two or more countries is a relatively recent development (55). A few examples of multi-national arrangements to meet these challenges exist — such as in the case of the Nubian Sandstone Aquifer in North Africa and the Genevese Aquifer on the France-Switzerland border (55). The common pool nature of groundwater makes it particularly important that countries come to a common understanding to avoid the "tragedy of the commons" played out at an international scale (56). Management of groundwater can often take place indirectly and unintentionally; for example, through agricultural policy, energy policy or economic development policy. Giordano (2009) gives an example of development and energy policy in India where a simplified flat rate on electricity used for irrigation inadvertently removed much of the incentive for efficient water use. Overuse of water and loss of revenue has persuaded the government of India to try changing back to a metered system (54).

Acknowledgment:

Written by: Bruce Pengra^a
Production and Outreach Team: Arshia Chander^c, Erick Litswa^d, Kim Giese^c, Michelle Anthony^c,
Reza Hussain^c, Theuri Mwangi^d
(*a UNEP GRID Sioux Falls, *b UNEP Nairobi)

References

- 1. Shiklomanov, I. (1993) World Fresh Water Resources. In P. Gleick (Ed) Water in Crisis. Pp 13-24. Oxford University Press, Oxford, UK
- 2. Shiklomanov, I. (1999) International Hydrological Programme Database, State Hydrological Institute, St. Petersburg, Russia. Accessed December 15, 2011 at http://webworld.unesco.org/water/ihp/db/shiklomanov/
- 3. US Census Bureau (2011) U.S. Census Bureau, International Data Base. Accessed April 19, 2011 at http://www.census.gov/ipc/www/idb/worldpopinfo.php

- 4. Gleick P, and Palaniappan M. (2010) Peak water limits to freshwater withdrawal and use. Proc Natl Acad Sci. USA 107:11155–11162.
- 5. Foster, S. and Chilton, P. (2003) Groundwater: the processes and global significance of aquifer degradation. Philosophical Transactions of the Royal Society Biological Sciences 358:1957-1972. doi: 10.1098/rstb.2003.1380.

- 6. Zektser I. and Everett L. (eds) (2004) Groundwater resources of the world and their use. IHP-VI, Series on Groundwater No. 6. UNESCO, Paris
- 7. Foster, S., Lawrence, A. and Morris, B. (1998) Groundwater in urban development: assessing management needs and formulating policy strategies. World Bank Technical Paper; no. 390.
- 8. Siebert S, Burke J, Faures J, Frenken K, Hoogeveen J, Döll, P. and Portmann, F. (2010) Groundwater use for irrigation a global inventory. Hydrology and Earth System Sciences 14: 1863–1880.
- 9. Al-Zahrani, K. (2009) Sustainable Development of Agriculture and Water Resources in the Kingdom of Saudi Arabia. Conference of the International Journal of Arts and Sciences. 1(17):3-37.
- 10. Abdelrhem, I., Rashid, K. and Ismail, A. (2009) Simulation of Groundwater Level at Murzuk Basin Due to Great Man-Made River Project-Libya. European Journal of Scientific Research 26(4):522-531.
- 11. Rodel, M., Velicogna, I. and Famiglietti, J. (2009) Satellite-based estimates of groundwater depletion in India. Nature 460(20):999-1003.
- 12. Custodio, E. (2002) Aquifer overexploitation: what does it mean? Hydrogeology Journal 10:254-277.
- 13. Esteban, E. and Albiac, J. (2011) Groundwater and ecosystems damages: Questioning the Gisser-Sánchez effect. Ecological Economics 70:2062-2069.
- 14. Tiwari, V., Wahr, J. and Swenson, S. (2009) Dwindling groundwater resources in northern India, from satellite gravity observations. Geophysical Research Letters 36: L18401, doi:10.1029/2009GL039401.
- 15. Wada, Y., van Beek, L., van Kempen, C., Reckman, J., Vasak. S. and Bierkens, M. (2010) Global depletion of groundwater resources. Geophysical Research Letters 37: L20402, doi:10.1029/2010GL044571.
- 16. Sidhu, R., Vatta, K. and Dhaliwal, H. (2010) Conservation Agriculture in Punjab Economic Implications of Technologies and Practices. Indian Journal of Agricultural Economics 65(3):413-427.
- 17. Chatterjee, R. and Purohit, R. (2009) Estimation of replenishable groundwater resources of India and their status of utilization. Current Science 96(12):1581-1591.
- 18. Ministry of Water Resources (2006) Dynamic Ground Water Resources of India (As on March, 2004). Central Groundwater Board, Ministry of Water Resources. Government of India, Faridabad, 2006
- 19. Shajan, B. (2004) NGOs welcome High Court order on water table "The Hindu" 15 January 2004. Accessed December 14, 2011 at http://www.thehindu.com/2004/01/15/stories/2004011509010400.htm
- 20. Narayanamoorthy, A. (2006) Trends in Irrigated Area in India: 1950/51 to 2002/03. Presented at The First International Workshop on Global Irrigated Area Mapping, September 25–27, 2006, Colombo, Sri Lanka. Accessed December 14, 2011 at http://www.iwmigiam.org/info/main/presentations.asp
- 21. SEDAC (2010) Gridded Population of the World: Future Estimates. Socioeconomic Data and Applications Center (SEDAC); collaboration with CIESIN, UN- FAO, CIAT. Accessed December 14, 2011 at http://sedac.ciesin.columbia.edu/gpw
- 22. McGuire, V. (2004) Water-level changes in the High Plains aquifer, predevelopment to 2003 and 2002 to 2003: U.S. Geological Survey Fact Sheet 2004–3097, 6 p. Accessed December 14, 2011 at http://pubs.usgs.gov/fs/2004/3097/
- 23. Strassberg, G., Scanlon, B. and Chambers, D. (2009) Evaluation of groundwater storage monitoring with the GRACE satellite: Case study of the High Plains aquifer, central United States. Water Resources Research Vol 45, W05410, doi:10.1029/2008WR006892.

- 24. Luckey, R., Gutentag, E., and Weeks, J. (1981) Waterlevel and saturated-thickness changes, predevelopment to 1980, in the High Plains aquifer in parts of Colorado, Kansas, Nebraska, New Mexico, Oklahoma, South Dakota, Texas, and Wyoming: U.S. Geological Survey Hydrologic Investigations Atlas HA–652, 2 sheets, scale 1:2,500,000. Accessed December 14 2011 at http://pubs.er.usgs.gov/publication/ha652.
- 25. McGuire, V. (2011) Water-level changes in the High Plains aquifer, predevelopment to 2009, 2007–08, and 2008–09, and change in water in storage, predevelopment to 2009: U.S. Geological Survey Scientific Investigations Report 2011–5089, 13 p., Accessed December 14, 2011 at http://pubs.usgs.gov/sir/2011/5089/.
- 26. Scanlon, B., Reedy, R., Gates, J. and Gowda, P. (2010) Impact of agroecosystems on groundwater resources in the Central High Plains, USA. Agriculture, Ecosystems and Environment 139:700-713.
- 27. Liu, J. Cao, G. and Zheng, C. (2011) Sustainability of Groundwater Resources in the North China Plain. In J.A.A. Jones (Ed), Sustaining Groundwater Resources International Year of Planet Earth. Pp. 69-87. Springer Netherlands.
- 28. Kendy, E., Molden, D., Steenhuis, T., Liu, C. and Wang, J. (2003) Policies drain the North China Plain: Agricultural policy and groundwater depletion in Luancheng County, 1949-2000. Research Report 71. IWMI, Colombo, Sri Lanka.
- 29. Qiu, J. (2010) China faces up to groundwater crisis. Nature 466:308
- 30. Foster S. and Garduno, H. (2004) China: Towards sustainable groundwater resource use for irrigated agriculture on the North China Plain. Sustainable Groundwater Management, Lessons from Practice, Case Profile Collection, Number 8, the World Bank, Washington, D.C. Accessed December 14, 2011 at http://siteresources.worldbank.org/EXTWAT/Resources/4602122-1210186345144/GWMATE_English_CP_08.pdf
- 31. Motagh, M., Walter, T., Sharifi, M., Fielding, E., Schenk, A., Anderssohn, J. and Zschau, J. (2008) Land subsidence in Iran caused by widespread water reservoir overexploitation. Geophysical Research Letters 35: L16403, doi:10.1029/2008GL033814, 2008
- 32. UN Data (2010) United Nations, Department of Economic and Social Affairs, Population Division, World Population Prospects: The 2010 Revision, New York, 2011. Accessed January 3, 2012 at http://data.un.org
- 33. Shah, T., Burke, J. and Villholth, K. (2007) Groundwater: a global assessment of scale and significance. In D. Molden (Ed). Water for Food, Water for Life: A Comprehensive Assessment of Water Management in Agriculture. Colombo, Sri Lanka. Earthscan/IWMI.
- 34. Steyl, G. and Dennis, I. (2010) Review of coastal-area aquifers in Africa. Hydrogeology Journal 18:217-225.
- 35. Calderhead, A., Therrien, R., Rivera, A., Martel, R. and Garfias, J. (2011) Simulated pumping-induced regional land subsidence with the use of InSAR and field data in the Toluca Valley, Mexico. Advances in Water Resources 34:83-97.
- 36. Zhang, Y., Zue, Y., Wu, J., Yu, J., Wei, Z. and Li, Q (2008) Land subsidence and earth fissures due to groundwater withdrawal in Southern Yangtse Delta, China. Environmental Geology 55:751-762.
- 37. Sophocleous, M. (2001) Environmental implications of intensive groundwater use with special regard to streams and wetlands. In R. Llamas and E. Custodio (Eds) Intensive Use of Groundwater: Challenges and Opportunities. Pp 93-112. Lisse, Netherlands. A.A. Balkema.
- 38. Jones, J. (2011) Groundwater In Peril. In J.A.A. Jones. (Ed), Sustaining Groundwater Resources International Year of Planet Earth. Pp.1-19. Springer Netherlands.
- 39. Nace, R. (1971) Scientific framework of the world water balance. UNESCO Technical Papers in Hydrology, vol. 7. Accessed December 14, 2011 at http://unesdoc.unesco.org/images/0007/000730/073095eo.pdf
- 40. Döll, P. and Fiedler, K. (2008) Global-scale modeling of groundwater recharge. Hydrological and Earth System Sciences. 12:863-885.

- 41. Van der Gun, J., Vasak, S. and Reckman, J. (2011) Geography of the World's Groundwater: A Hierarchical Approach to Scale-Dependent Zoning. In J.A.A. Jones. (Ed), Sustaining Groundwater Resources International Year of Planet Earth. Pp.131-158. Springer Netherlands.
- 42. Wang, J., Huang, J., Blanke, A., Huang, Q. and Rozelle, S. (2007) The Development, Challenges and Management of Groundwater in Rural China. In Giordano, M. and Villholth, K. (Eds) The Agricultural Groundwater Revolution. IWMI. Colombo, Sri Lanka.
- 43. Allen, D., Cannon, A., Toews, M. and Scibek, J. (2009) Variability in simulated recharge using different GCMs. Water Resources Research 46: W00F03, doi:10.1029/2009WR008932.
- 44. Chen, J., Brissette, F. and Leconte, R. (2011) Uncertainty of downscaling method in quantifying the impact of climate change on hydrology. Journal of Hydrology 401:190-202.
- 45. Beven, K. (2011) I believe in climate change but how precautionary do we need to be in planning for the future? Hydrological Processes 25:1517-1520.
- 46. Konikow, L. and Kendy, E. (2005) Groundwater depletion: A global problem. Hydrogeological Journal 13:317-320.
- 47. Hardin, G. (1968) The Tragedy of the Commons. Science 162:1243-1248.
- 48. Pandey, V., Shrestha, S. Chapagain, S. and Kazama, F. (2011) A framework for measuring groundwater sustainability. Environmental Science and Policy 14:396-407.
- 49. Custodio, E. (2000) Some Relevant Ethical Issues in Relation to Freshwater Resources and Groundwater. Bolet&in Geológico y Minero. Vol. 111(6):121-130. Accessed December 14, 2011 at http://www.igme.es/internet/boletin/2000/111_6-2000/%207-SOME%20RELEVANT.pdf
- 50. Shah, T., Molden, D., Sakthivadivel,R. and Seckler, D. (2000) The global groundwater situation: Overview of opportunities and challenges. Colombo, Sri Lanka. International Water Management Institute.
- 51. Taylor, R., Kongola, L. Maurice, L., Nahozya, E., Sanga, H., MacDonald, A. and Martin, T. (2011) Dependence of groundwater resources in semi-arid East Africa on extreme, ENSO-related rainfall events. Presented at AGU Fall Meeting 2011: 5-9 December, San Francisco, CA.
- 52. Bellot, J., Bonet, A., Sanchez, J. and Chirino, E. (2001) Likely effects of land use changes on the runoff and aquifer recharge in a semiarid landscape using a hydrological model. Landscape and Urban Planning 55:41-53.
- 53. Chapagain, A. and Hoekstra, A. (2008) The global component of freshwater demand and supply: an assessment of virtual water flows between nations as a result of trade in agricultural and industrial products. Water International 33(1):19-32.
- 54. Giordano, M. (2009) Global Groundwater? Issues and Solutions. Annual Reviews of Environment and Resources 34:153-178.
- 55. Eckstein, G. (2010) Managing Hidden Treasures Across Frontiers: The International Law of Transboundary Aquifers. Presented at "Transboundary Aquifers: Challenges and New Directions (ISARM2010). Accessed December 14, 2011 at: http://hispagua.cedex.es/sites/default/files/hispagua_documento/documentacion/documentos/tesoros.pdf
- 56. Chermak, J., Patrick, R. and Brookshire, D. (2005) Economics of Transboundary Aquifer Management. Ground Water 43(5):731-736.
- 57. WHYMAP (2008) Groundwater Resources of the World. World-wide Hydrogeological Mapping and Assessment Programme. Accessed December 14, 2011 at http://www.whymap.org/whymap/EN/Home/whymap_node.html

Information is regularly scanned, screened, filtered, carefully edited, and published for educational purposes. UNEP does not accept any liability or responsibility for the accuracy, completeness, or any other quality of information and data published or linked to the site. Please read our <u>privacy policy</u> and <u>disclaimer</u> for further information.