

Re-orientation of ROPME Programme Activities

<u>Draft</u>

(Current and proposed future programmes)

By ROPME Secretariat

Implementation of the Decision of the 16th Ordinary Meeting of the ROPME Council (CM16/31-e)

28 Nov. 2013, Jeddah, KSA

"ROPME's Programme Activities to be re-oriented toward

<u>UNEP's Regional Seas Strategic Directions during the period of 2016 – 2020,</u>

and to be continued as further enhanced afterwards "

Implementation of the Decision of the 16th Ordinary Meeting of the ROPME Council (CM16/31-e)

28 Nov. 2013, Jeddah, KSA

"ROPME to invite the participation of Senior Scientists from Member States and UNEP Regional Seas to review and revise ROPME Programme Activities with reference to the emerging environmental issues and the challenges facing the Region due to the potential threat of urbanization, industrialization, coastal manipulation and the increase in the volume of maritime traffic. The revised Programme Activities are to be prepared with an established Long-Term Strategy, an elaborated Action Plan and new Strategic Directions for the future"

R	egional Seas Strategic Directions (2013-2016):
	Introduction and application of the <u>Ecosystem Approach (EA)</u> and Ecosystem Based Management (EBM) for the integrated management of the marine and coastal environment of the RSA.
	Implementation of the <u>Manila Declaration</u> of the Global Programme of Action for the Protection of the Marine Environment from Land-based Activities, especially in the core <u>partnership</u> areas of wastewater, nutrients and marine litter.
	Strengthening capacities at the national level on <u>marine and coastal governance</u> , in order to enable coordination and coherence with systems such as the Large Marine Ecosystem approach and Regional Fisheries Management Organizations.
	Supporting the provision of tools to decouple economic growth from environmental pressures in the marine and coastal environment by promoting resource efficiency and productivity, including assessing the value of the services provided by these key) ecosystems
	Strengthening coordination and building necessary capacities at the national level to improve Regional knowledge and trends on the status of the marine environment.
	Strengthening collaboration mechanisms to address common regional objectives, partnerships and co-ordinate Regional implementation of relevant Multilateral Environmental Agreements, global and Regional initiatives.

Identified Key Environmental Challenges and Opportunities in the RSA

Challenges

- 1. Impacts of Urban Development
- 2. Impacts of Land-Based Activities
- 3. Impacts of Sea-Based Activities
- 4. Physical Alterations and Destruction of Habitats
- 5. Climate Change
- 6. Over-Exploitation of Living Marine Resources
- 7. Harmful Algal Blooms (HABs)

Opportunities

- 1. Compliance with Regional and National Environmental Policies and Regulations
- 1. strengthening the capacity of National and Regional institutions to fulfill their mandates
- 3. Integrated Coastal Area Management
- 4. Adoption of the Ecosystem-Based Management (EBM) approach
- 5. Implementation of Regional Protocols
- 6. Awareness and Regional Partnership

ROPME Strategic Objectives:

Based on collective vision and taking into account of the re-oriented programmes of ROPME, the activities will be geared towards achieving the following:

- Establishment of an effective, efficient, sustainable and integrated environmental management in RSA,
- Development of environmental governance in RSA which is integrated while promoting the sharing of environmental and socio-economic benefits,
- Regulating the coastal development activities through Integrated Coastal Area Management (ICAM),
- Establishment of an ecological network for marine ecosystems including Special Habitats, Sensitive Areas and Protected Areas that are representative and connected, in accordance with the Regional Guidelines,
- Enhancement of conservation and restoration of threatened/damaged ecosystems and populations of species,
- Increasing the allocation of financial resources for better management of marine environment of RSA.

Direction 1:Effectively apply an ecosystem approach in the management of the marine and coastal environment

4	Action by Regional Seas Secretariats		Action by UNEP	
a.	Contribute towards articulation of <u>Sustainable</u> <u>Development Goal</u> on oceans.	a.	Identify areas/indicators related to Sustainable Development Goal on oceans.	
b.	<u>DPSIR approach</u> , including ocean acidification and the impacts of climate change.	b.	Build capacities on application of EBM principles at the Regional/National level.	
C.	Streamlining EBM into RSPs work programmes and their member states by sharing lessons learnt on ecosystem based approaches, including, Marine Spatial Planning (MSP), Integrated coastal area management (ICAM), Integrated Coastal Zone Management (ICZM) and adaptation strategies (EBA).	c.	Guidance on Marine Spatial Planning (MSP) implementation at local, national, transboundary level.	

Current Activities (2014- 2015)	Proposed Activities (2016- 2020)
 a. Development of a Concept Note and Road Map for TDA, in co-operation with GEF, UNEP, UNESCO, RECSO and IDB (In progress) b. Preparation of Strategic Directions for Sustainable ROPME Sea Area (In progress) 	 Outline a capacity-building programme for the application of EBM principles at the National and Regional levels Compile the existing data, encourage monitoring and harmonize protocols to establish databases for habitats and species. Strengthen the networks of taxonomists and promote the governance built on an effective and in depth research
c. Meetings of Regional Task Force on Climate Change Dimension (Planned)	3. Prepare biodiversity checklist on the Marine Species of the ROPME Sea Area
d. Technical Workshop on monitoring and assessment of SDS in the Marine Environment of RSA, in cooperation with NFP-I.R. Iran (<i>Planned</i>)	Develop and provide technical tools including guidelines, standards and indicators for the protection of the marine environment as well as MPAs
e. Regional Workshops on Ecosystem Based Management Approach, in co-operation with UNEP (Planned with UNEP !?)	5. Provide assistance to the relevant National Authorities in conducting management effectiveness evaluations based on existing methodologies for Marine Environment Management (MEM) as well as MPAs
f. Development of second phase of RIIS for ecosystem based application modules, marine scientific models and networking with other information systems (models include coral reefs, invasive species, marine	Compile and disseminate information on lesions learnt in the context of marine environment management, including success and failure stories
turtles, radiation, mangroves, HABs) (In progress	7. Develop long term programmes for coral reef and mangrove conservation and management

Direction 2:

Contribute to the implementation of the Manila Declaration of the Global Programme of Action for the Protection of the Marine Environment from Land-Based Activities (GPA), in particular the partnerships on wastewater management, nutrients and marine litter

Action by Regional Seas Secretariats Action by UNEP Support the implementation of the GPA through Coordinate launches for regional chapters of a. a. the Land-based Sources of Pollution (LBS/A) the Global Partnerships on Nutrients, Marine Protocols and its annexes. Litter and Wastewater, as relevant to each region **Develop Regional Action Plans with respect to** b. one or more GPA priorities and Regional b. **Work with Regional Seas Conventions and** partnerships. Action Plans (RSCAPs) to develop nutrient management plans. Coordinate launches for regional chapters of the three Global Partnerships (Nutrients Support LBS/A Protocol ratification and C. Management, Marine Litter and Wastewater, as implementation through resource mobilization, awareness-raising, capacity-building, sharing of appropriate). lessons learned and on-the-ground activities (i.e. demonstrations projects) Facilitate support and awareness rising to civil society.

Direction 2:

Contribute to the implementation of the Manila Declaration of the Global Programme of Action for the Protection of the Marine Environment from Land-Based Activities (GPA), in particular the partnerships on wastewater management, nutrients and marine litter

	Current Activities (2014- 2015)		Proposed Activities (2016- 2020)
a.	Brainstorming Regional Workshop on GPNM for HABs- Nutrients management stakeholders of Member States, in cooperation with GEF and UNEP (<u>Planned</u>)	1.	Develop Regional regulations for the waste discharge and/or degree of treatment for major land-based and seabased sources of pollution
b.	Regional Expert Meeting on the impacts of HABs in the process of desalination (Planned)	2.	Establish a Regional mechanism for early detection, prediction and alarming of HABs, and develop an early warning mechanism for mass marine mortality
c.	Survey of Marine Environment from Land-Based Activities (LBA) (In progress)	3.	Coordinate case studies and pilot projects on systems research into climate change process in RSA and on multitheme early warning for HABs, pollution, coastal damage, etc.
d.	Workshop on the environmental aspects of offshore operations, in cooperation with IPIECA, E&P Forum and oil companies in the <u>(In progress)</u>	4.	Develop tools and policies for implementation of marine environment programmes, measures, guidelines, criteria and standards (such as discharge of sewages, etc) in RAS
e.	Workshop on E&P Protocol and its Guidelines (In progress)	5.	Organize training courses on the analyses of HABs biotoxins in the marine environment and push forward for assigning a Regional Reference Laboratory on HABs – biotoxins
		6-	Implementation of the ROPME-GCC joint pilot project entitled, 'Mitigating Harmful Algal Blooms (HABs) and related marine mortality in the ROPME Sea Area'
			10

A	ction by Regional Seas Secretariats	Action by UNEP
a.	Strengthen relationships with Regional Fisheries Management Organizations (RFMOs).	a. Enhance visibility of the RSCAPs in terms of its governance mandate and to communicate outcomes of the regional governance review.
b.	Formalizing partnerships and demonstrating joint working relationships with relevant regional and organizations, such as river basin organizations, Large Marine Ecosystems	b. Strengthen and facilitate inter-regional cooperation.
	(LME) projects, as appropriate.	c. Facilitate partnerships between RSCAPs and RFMOs.
C.	Provisions of inputs into international processes.	d. Identifying suitable financial mechanisms to implement RSCAPs and their Protocols.
d.	Disseminating information, among members and parties, on joint actions promoting RSCAPs at all level and promoting these	e. Inclusion of RSCAPs inputs into international
	actions.	processes, i.e. (Barbados +20)
e.	Identifying suitable financial mechanisms to implement RSCAPs and their Protocols.	f. Further consideration to UNEP Governing Council Resolution of oceans and role of the RSCAPs vis-à-vis Rio+20
f.	Facilitate intra and inter-regional cooperation and support and/or initiate networks. (i.e. Marine Protected Area (MPA) networks)	NOCAL S AIS-4-AIS KIO+20

Strengthen capacities at the regional level and national level on marine and coastal governance

Action by ROPME Secretariat

Current Activities (2014-2015) Proposed Activities (2016-2020) **Protection and Sustainable Management of Fisheries** 1. Define projects to receive funds from **Resources** (Planned) international entities to study the effects of large scale phenomena on the ecology of ROPME Sea Area. These may include but not limited to the b. **Training capabilities: Support of the ROPME Training** studies such as 'Effect of climate change on the **Centre at Satellite Ground Station (Achieved)** ecology of ROPME Sea Area' as well as 'water balance between inner and middle ROPME Sea Disseminating data and information among Member C. Area'. States through orientation of ROPME Integrated Information System (RIIS) and its phases development 2. Upgrade ROPME Integrated Information System (In progress) (RIIS) with additional specialized modules for coral reefs, mangroves, fisheries, marine turtles, **Providing training and data networking in Member** d. marine mammals, invasive species, HABs, marine States through ROPME Integrated Information System mortality, radiation, hazardous wastes and Red (RIIS) (In progress) List of Species. Ensure that Regional databases on RSA are integrated with relevant international environmental databases. **Cooperation between ROPME and** e. Regional/International Organizations (In progress)

Direction 4:

Support the provision of tools to decouple economic growth from environmental pressures in the marine and coastal environment by promoting resource efficiency and productivity, including assessing the value of the services provided by these key ecosystems.

Action by Regional Seas Secretariats

- a. Raise awareness, promote and implement, as appropriate, economic valuation of marine and coastal ecosystem services to support management decision making and policy settings.
- b. Foster key partnerships on specific green economy actions between governments, private sector and civil society.
- c. Develop regional policies on resource efficiency, in support to the 10-year framework programme for sustainable consumption and production (SCP), as appropriate.

Action by UNEP

- a. Raising awareness on the utilization of marketbased instruments and economic valuation to support management decision making and policy settings.
- b. Technical assistance through regional/national workshops related to resource efficiency, with particular emphasis on identification of fiscal policies that promote green sectoral transformations related to the marine and coastal environment.
- c. Technical assistance at the national level in the preparation of scoping studies related to sectoral transformative policies in the marine and coastal environment (enabling conditions, identifying and capturing value, and sectoral transformation/reform).
- d. Disseminate methodologies for economic valuation of marine and coastal ecosystem services, in-line with The Economics of Ecosystems and Biodiversity (TEEB) for Oceans, in the RSCAPs through regional workshops.

13

Direction 4:

Support the provision of tools to decouple economic growth from environmental pressures in the marine and coastal environment by promoting resource efficiency and productivity, including assessing the value of the services provided by these key ecosystems

	Current Activities (2014- 2015)	Proposed Activities (2016- 2020)	
a. b.	Preparation of Strategic Directions for Sustainable ROPME Sea Area (Planned) Regional Workshops on Ecosystem Based Management Approach, in cooperation with UNEP (Planned) Development of a Protocol concerning the conservation of Biological Diversity and the	 Revise the Kuwait Action Plan (KAP) in line was RIO+20 outcomes and the Regional Seas Strategies Directions of UNEP Conduct campaigns to promote environmental awareness for decision makers, the general public and users of the sea to improve general and political commitments for better protections. 	al al
d.	Environmental Awareness for major target groups on new Directions of Environment for Sustainable Development in line with Rio+20 outcomes (In progress)	of coastal waters. 3. Facilitate the establishment of Monitoring/Evaluation mechanisms for the actions outlined in the strategic directions in order to produce regular information on the progress of policies and results achieved by Member States	
		4. Assess the values of ecosystem services usin Economics of Ecosystems and Biodiversity approaches on coastal and marine issues. Provide local people with a better understanding of national economic services marine ecosystems.	

Direction 5:

Strengthen coordination and build necessary capacities at the Regional and National levels to improve global knowledge and trends on the status of the marine environment, contributing to the World Oceans Assessment (Regular Process)

Action by Regional Seas Secretariats Action by UNEP a. Planning and implementing, regional monitoring and a. Assist in building capacities at the regional level assessment activities, as appropriate.(i.e. State of Marine on integrated assessments on the marine and **Environment / Status reports or their equivalent)** coastal environment, with particular emphasis on regional priority issues as identified by the b. Technical assistance to member states on integrated outline of the World Oceans Assessment. assessment in the marine and coastal environment, including support to World Oceans Assessment, as b. Technical assistance to RSCAPs in the appropriate. organization of workshops on the World Oceans Assessment. c. Assist in building capacities at the national/regional level on integrated assessments on the marine and coastal environment, with particular emphasis to aligning as c. Support the Group of Experts of the World appropriate to regional priority issues as identified by Oceans Assessment. the outline of the World Oceans Assessment. d. Support the Group of Experts, including regional and a. Promote the coordination of regional chapters of national experts, as appropriate, of the World Oceans the World Oceans Assessment through the Assessment. platform of the RSCAPs. e. Promote the coordination of regional chapters of the World Oceans Assessment through the platform of the RSCAPs. a. Mechanism to sustain environmental data at regional and national level, capitalizing on strategic synthesis efforts (WOA).

Direction 5:

Strengthen coordination and build necessary capacities at the Regional and National levels to improve global knowledge and trends on the status of the marine environment, contributing to the World Oceans Assessment (Regular Process)

	Current Activities (2014- 2015)	Proposed Activities (2016-2020)
a.	Regional meetings of SOMER Team (Achieved)	Strengthen coverage, reputability and reliability of habitats and species inventories with the view
b.	Participation in the meetings of UNEP-GEO (Planned)	of providing reliable information to improve the representativeness and connectivity of the Marine Environment network.
c.	Designation of Regional and International experts for	
	the preparation of Upcoming SOMER (Planned)	2. Establish Regional Reference accredited
d.	Quality Control/Quality Assurance and Monitoring of	laboratories to ensure reliable test results for contaminants in water, sediment and biota
	Contaminants in the Marine Environment of the ROPME Sea Area (In progress)	
	NOPIVIL Sea Alea (III progress)	3. Develop an Integrated Marine Monitoring System
d.	Meetings (2) of the Scientific Committee for the Four Season Oceanographic Cruise 2016 (one Achieved)	for the RSA with particular focus on Pollution Hot Spots. Enhance "Ocean Data and Information Network" for RSA.
e.	Study of water circulation at the Strait of Hormuz	4. Compile the existing data, encourage monitoring
	(In progress	and harmonize protocols to establish databases for habitats and species. Strengthen the networks of taxonomists and promote the governance built on an effective and in depth research.
		16

□ Direction 6:

Strengthening collaboration mechanisms to address common regional objectives, partnerships and co-ordinate Regional implementation of relevant *Multilateral Environmental Agreements*, global and Regional initiatives.

Action by Regional Seas Secretariats Action by UNEP a. Mapping existing and potential partnerships with a. Fundraising to support integration through relevant MEAs, UN Agencies and IFIs. partnership demonstration projects. b. Initiate and operationalize Inter and Intra Regional b. Identifying opportunities for RSCAPs in global collaborations. initiatives (private sector, Global Partnership for Oceans, Oceans Compact, etc.) c. Support and streamline reporting with relevant MEAs, UN Agencies and IFIs. c. Demonstrating, promoting and communicating contributions of the RSCAPs to global initiatives. MEAs and relevant partners. d. RSCAPs engagement in the Coral Reef Partnership and Blue Carbon Partnership, carrying out regional policy assessments, as d. Coordinate blue carbon policy assessments by appropriate. developing a common approach. e. Coordinate Coral Reef Partnership

Direction 6:

Strengthening collaboration mechanisms to address common regional objectives, partnerships and co-ordinate Regional implementation of relevant <u>Multilateral Environmental Agreements</u>, global and Regional initiatives.

	Current Activities (2014- 2015)	Proposed Activities (2016- 202	<u>20)</u>
a.	Brainstorming Regional Workshop on GPNM for HABs- Nutrients management stakeholders of Member States, in cooperation with GEF and UNEP (Planned)	. Coordination of Participation of Membin the Global Partnership of UNEP-GP nutrients management, wastewater, lit reef and blue carbon programmes	A such as
b.	Cooperation between ROPME and Regional/International Organizations: Participation in Regional/International Meetings and Environmental Initiatives and enhancing partnership with Environmental Entities (In progress)	. Organize campaigns to promote aware decision makers and other stakeholde improve understanding of the Global Partnership Programmes and initiative better protection of the marine ecosys	rs to es for





Recent ROPME Publications

ROPME Oceanographic Cruise - Winter 2006 Publications

Technical Report Series:

- 1. Physical Oceanography
- 2. Contaminants in Marine Sediments
- 3. <u>Nutrients</u>
- 4. Chlorophyll-a
- 5. Phytoplankton
- 6. Zooplankton
- 7. Decapods Larvae
- 8. Ichthyoplankton
- 9. Tintinnids
- 10. Meiobenthos
- 11. Macrobenthos





Monograph Series:

- 1. Phytoplankton
- 2. Zooplankton
- 3. Meiobenthos
- 4. Foraminifera
- 5. Macrobenthos

Published Technical Reports ROPME/GC-15/3 Dist.: RESTRICTED ROPME MUSSEL WATCH ROPME/GC-15/3 Dist.: RESTRICTED PROGRAMME 2011 ROPME MUSSEL WATCH PROGRAMME 2011 ROPME MUSSEL WATCH ROPME MUSSEL WATCH PROGRAMME 2011 PROGRAMME 2011 'IN COMPOUNDS SCREENING Technical Report: No.2 ORGANIC CONTAMINANTS SCREENING NUCLIDES SCREENING TRACE METAL SCREENING Prepared by: MESL/IAEA MESLAAEA

ROPME Mussel Watch Manual

Manual for Site Selection, Sampling, Biological Investigations and Chemical Analyses

Regional Organization for the Protection of the Marine Environment (ROPME) Mussel Watch Programme



December 2013

Contents (cont.)

ANALYTICAL PROCEDURES

	Pag
п.	ANALYSIS OF TRACE METALS
П1. П1.1. П1.2. П1.3. П1.4.	QUALITY ASSURANCE BASIS FOR OBTAINING QUALITY DATA Planning Quality Assurance Definitions of some Relevant Statistical Terms Use of Reference Materials (RM)
II 1.5.	Analytical Quality Control Charts (AQCCs) Documentation and Reporting of Data
П2.	CLEANING OF LABORATORY GLASSWARE FOR TRACE METAL ANALYSES
П.2.1. П.2.2.	Laboratory Materials Cleaning Procedure
П.3.	SAMPLE PREPARATION PROCEDURES
II 3.1.	Laboratory Equipment
II 3.2.	Chemicals Reagents
II.3.4.	Initial Preparation
II.3.5.	Digestion of Sediment for Determination of
П36	Trace Metals by AAS Digestion of Sediment for Determination of
	Total Mercury by Cold Vapor AAS
Ⅱ.3.7.	
П38	Methyl Mercury (MeHg) Digestion of Biological Material for Determination of
	Trace Elements by Atomic Absorption Spectrophotometry (AAS)
II.3.9.	Digestion of Biological Material for Total Mercury Analysis
П.3.10	by Cold Vapor AAS. Extraction of Methyl Mercury in Biota
Π4	INSTRUMENTATION
4.4.	ENSTROSENTATION

ROPME- MWP 2011

ANALYTICAL PROCEDURES

ш.	ANALYSIS OF PETROLEUM AND CLHORINATED HYDROCARBONS
III.1.	QUALITY ASSURANCE BASIS FOR OBTAINING QUALITY DATA
III.2.	CLEANING OF LABORATORY GLASSWARE AND MATERIALS
III.3.1.	SAMPLING Sediments Biota
III.4.1.	SAMPLE PREPARATION Laboratory Apparatus and Equipment Chemicals and Reagents
III.5.	DETERMINATION OF DRY WEIGHT
III.6.1.	ANALYSIS OF SEDIMENTS. Petroleum Hydrocarbons Chlorinated Hydrocarbons and PCBs.
III.7.1.	ANALYSIS OF BIOTA Petroleum Hydrocarbons Chlorinated Pesticides and PCBs
III.8.1. III.8.2. III.8.3.	MEASUREMENTS Determination of PH's by UVF Determination of Chlorimated Hydrocarbons by Gas Chromatography Determination of Aliphatic and Aromatic Hydrocarbons by GO/FID and GC/MS

IV. REFERENCES.

Reconstruction of Pollution History in the ROPME Sea Area

Objectives

- To provide a more comprehensive characterization of contamination with depth to assess the current status and possible future changes
- To verify the historic loading of pollutants to the RSA (in recent decades) and how they have changed the environment
- > To provide a sufficient (better) base for possible management alternatives
- > To elucidate the factors controlling pollution, and their combination and interaction
- To evaluate the countermeasures (effectiveness of waste water treatment, regulation of chemicals, etc.)
- To link the results with the current activities (sources of producing certain contaminants)



Planned Study:

- Radiation
- Organotin contaminants
- Cysts


Historical Points:




SOMER 2003 (a Scientific literature Report)

- **Background** 1.
- **Major Environmental Issues in the RSA** 2.
- **Environmental Characteristics of the RSA** 3.
- Marine Resources of the RSA
- Socio-Economic Activities and Structures Affecting the RSA
- Contamination of the RSA 6.
- **Major Accidents and Episodic Events**
- Marine Pollution Control, Emerging Issues and Strategies for 8.





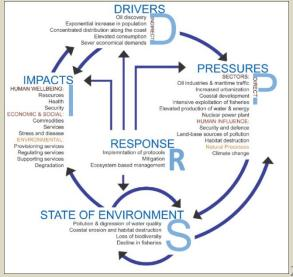


Structure of the enhanced **ROPME-SOMER Guidelines**



SOMER 2007 (a tool for environmentally sound decision)

- Introduction
- Socio-economic interface in the RSA
- State and trends in the marine environment
- 4. Inter-linkages
- **Challenges and opportunities**
- **Emerging issues**
- 7. **Future outlook of RSA**
- 8. Policy options for the RSA



THANK YOU FOR YOUR ATTENTION